National Archives & Public Records Services of Papua New Guinea

PATROL REPORTS

DISTRICT : WESTERN HIGHLANDS PROVINCE

STATION : MOUNT HAGEN

VOLUME : 12

ISBN NO

ACCESSION NO 496

PERIOD : 1996 - 1967

Filmed by/for the National Archivos of Papua New Guinea Port Moresby 1996

Sole Custodian: National Archives of Papua New Oktube

Papua New Guinea Patrol Reports

Digitized version made available by



Copyright: Government of Papua New Guinea. This digital version made under a license granted by the National Archives and Public Records Services of Papua New Guinea.

Use: This digital copy of the work is intended to support research, teaching, and private study.

Constraints: This work is protected by the U.S. Copyright Law (Title 17, U.S.C.) and the laws of Papua New Guinea. Use of this work beyond that allowed by "fair use" requires written permission of the National Archives of Papua New Guinea. Responsibility for obtaining permissions and any use and distribution of this work rests exclusively with the user and not the UC San Diego Library.

Note on digitized version: A microfiche copy of these reports is held at the University of California, San Diego (Mandeville Special Collections Library, MSS 0215). The digitized version presented here reflects the quality and contents of the microfiche. Problems which have been identified include misfiled reports, out-of-order pages, illegible text; these problems have been rectified whenever possible. The original reports are in the National Archives of Papua New Guinea (Accession no. 496).

Volume 12		VOL, NO: B[12] 1966/67				
EPORT NO.	. FOLIQ	OFFICER CONDUCTING PATROL	AREA PATROLLED	MAPS/ PHOTOS	PERLOD OF PATROL	
<u>]9 of 1966/67</u>	1 - 10	R. GLEESON	MENJIM (IN DEL COUNCIL AREA)		6.3.67 - 8.3.67.	
]					·	
}						
1						
1						
] .						
)						
j						
)			•			
<u>j</u>						
1						
<u>]</u>			· · ·			
<u>†</u>						
		· · ·				

the AS OF SHE

	•	an Alexandre Alexandre	
	•		
A LAND	PATR	OL REPORTS ARTIS & FLERA	TOS DISTRICT 1965-67
		MT HAGEN	Area Patrolled
	Patrul No. 9-56-67	R. Cleeson	Menjim (in Dei Council area)
	1-66-67 2-66-67 3-66-67 Special 4-66-67 5-56-67 6-66-67	J.N. Moore Ian F. Smilley C.A. Butther Lan F. Smilley J.S. Moore M.S. Gentle	North Wall Waghi C.D. South Wall Waghi C.D. Minj-Kerowagi Border scross Wahgi Valley Aviamp River Ruman area Last Kambia Census Div. South Wall Waghi River Tugan- Aviamp area
	3-66-57	Peter Andrews	Ciddle Jini & Dunoga C.D.



TERRITORY OF PAPUA AND NEW GUINEA

PATROL REPORT

District of <u>MT.RAUER</u> Patrol Conducted by <u>R.GLEBSON</u> Area Patrolled <u>MENDIN</u> (in Del Council area)

Patrol Accompanied by Europeans

Natives 2 Duration—From 6 3 /19.67 to 1 3 /29.67 Number of Days three Did Madical Assistant Accompany 7 10

Last Patrol to Area by-District Service - / 9 /1966

Medical = 2 / 2061 Map Reference Fourmil = Baiger area. Objects of Famol 1.To linger with A. D. O. Riscell re Menjim group working Jimi

Baiyer Rd. 2.General administration 3.75 find a feasable road route to MALL - Baiyer area.

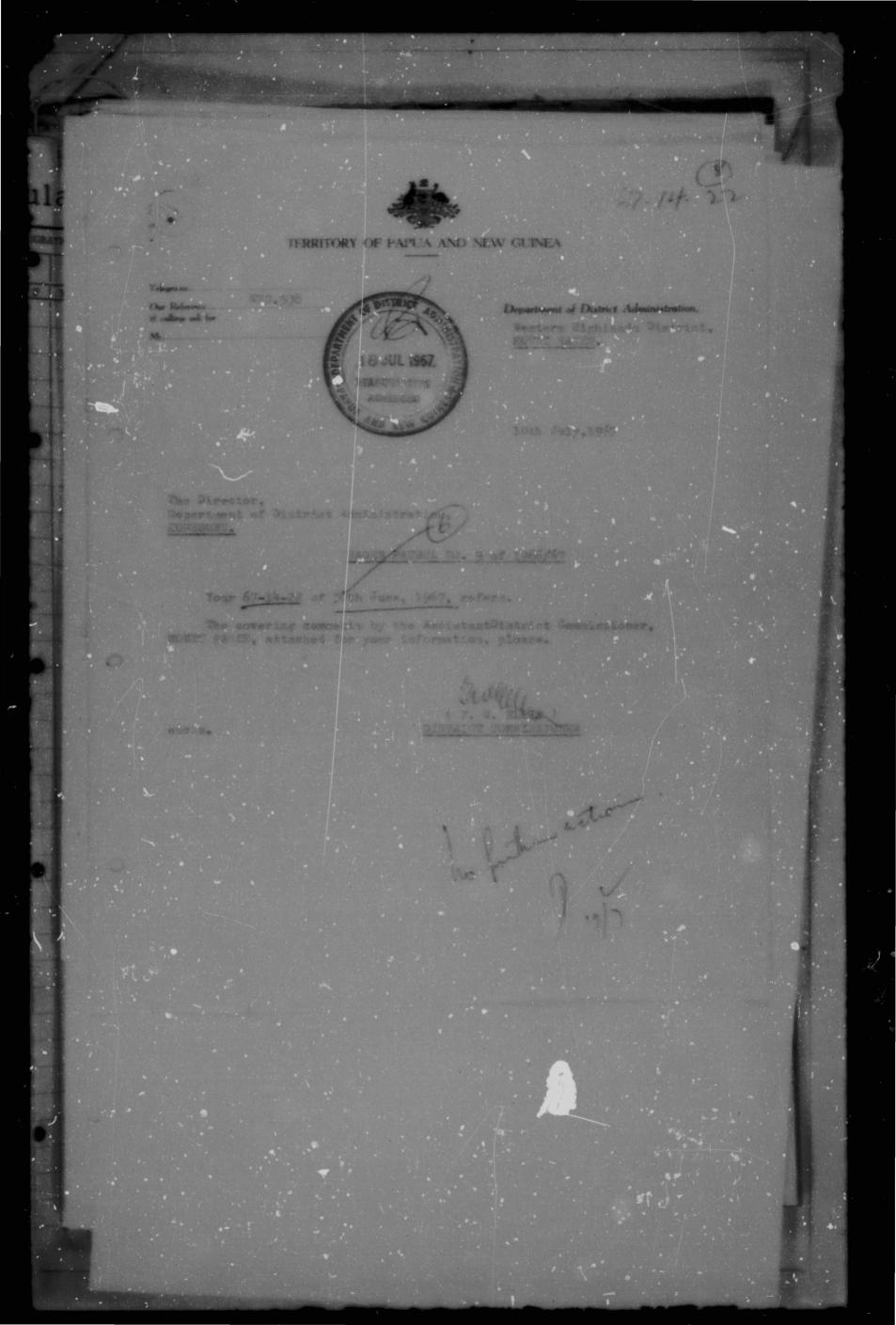
PORT MORESBY.

19 .

Forwarded, please.

Ansount Paid for Wor Danage Compensation 5. Amount Paid from D.N.E. Trust Fund 5. Amount paid from P.E.D.P. Trust Fund

District Constructioner



67-2-3

002Y:

Department of District Administration, Sub-District Office, NT. HAGEN.

12th April, 1967.

District Commissioner, Western Highlands District, MT.HAGEN.

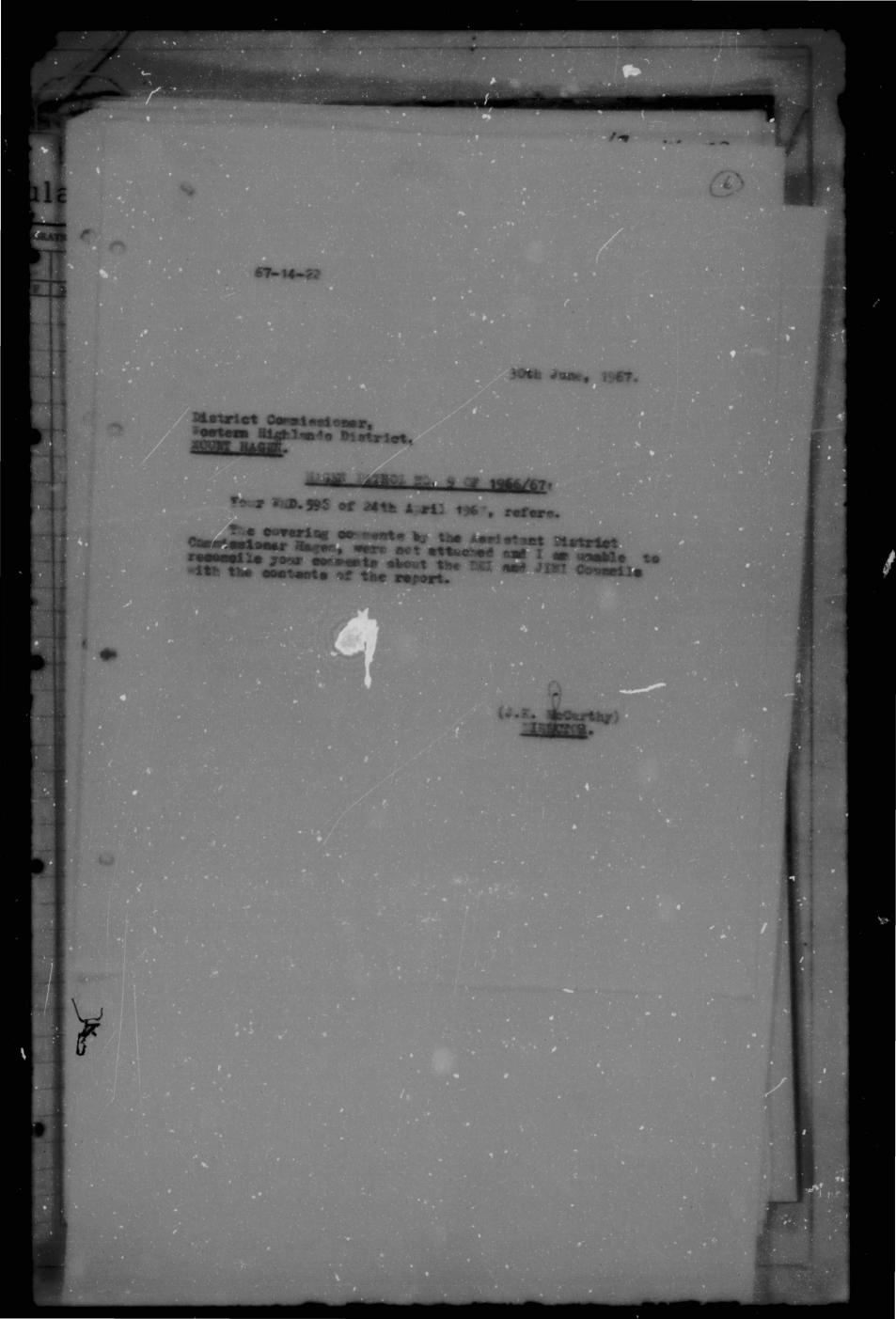
MENORANDUM OF PATROL: JEMI SIVER NO.6 of 1966/67 any dayse Patrol NO. 9 of 1966/67

should belong to the Jimi Council and shall recommend to the Dei and Jimi Councils that they pass a resolution to that effect.

I shall visit the area to explain to the people that their economic future depends upon the development of the lower Jimi and that they are to work towards this end by assisting in the road construction in the Timbunke area. I anticipate meeting Mr. Brown at Minjim on or about 20th April, 1967.

For your information, please.

(sgd)(C.G. LITTLER) Assistant District Commissioner.



Telegrome DESADM Telephone Our Reference #HD598 If calling ask for

Mr.

28 APR 1967 PEADQUARTERS KONEELCAU 400 NET SUPERIOR

Department of District Administration. MOUNT HAGEN. W.H.D. 24th April, 1967.

67. 14. 22

The Director, Department of District Administration, KONEDOBU.

> HAGEN PATROL REPORT No. 9/1966 - 57 PART LOWER JIMI CENSUS DIVISION Nr. R.T. Gleeson, F.C.

The abovementioned report with covering comments by the Assistant District Commissioner, Hagen, attached, refers.

D NEW GLINEA

The outcome of the meeting with the Minjim, Palg and Rodigna people will be awaited with interest. These people of their own free will elected to enter the Dei Council, despite their geographical alliance with the Jimi. I cannot see thy they should suddenly change their wind and join the Jimi Council. Any resolution by the two Councils without the acceptance of change by the groups concerned could not be effected.

The road from Minjim to Mala is not feasible and no help will be given by this office towards its construction. The Minjims economic future lies with the completion of the road down the middle of the Jimi Valley. They must be persuaded of this fact induced to aid in its construction.

For your information, please.

Lidelle (T.W. ALAS) District Commissioner

c.c. The A.D.C., Mount Hagen.

LANDREL SE LAPPA AND AND ALASS

Sat District & Fice, Month Market Western Highlands District. Lith. Earth, 1967

4)

The insistant District Condensioner, The District Office, ANTRY Frank

Pillef .

18

- PATRE SEVER 30. 9 07 1966/07.
- Ares patrolleiz-
- · Personnel Accompanying the Fatrula-
- .
- Daration of the Patrolis-
- - Gijerte of the Patrolo-
 - Mag Beforement-

- : 3.7. Queens, Patrel Officer.
- : Wildle, in the dil Council Area.
- : Constable SUEENS So. 8772 Conseil Interpreter Kousel.
- : 6/3/67 to 3/3/67 Tares Dege.
- Schule Consent + September 1966 Par Collection. P.L.D. - Petrolary 1967.
- I. To liane with Mr. L.D.C.Richell to ESNJIK Group working JINI. BAITOR Moud.
 General Administration.
 - 7. To find a respite root route to Kala.

STREET, STALL

ıla

GRATIO

P M

this was a three the petric from hald damp to hald In heat Support and backs with a 40 hour walk such any.

The purpose of the patral was to acceptain the possibility of a read from Realis to Should be improve the constant prompte eventance with the Tak General and alles to assistain the eventionicity of Acetal income for the Just - Salling any mark. Head- del. Riscell of Tubility Fairel cost and areal linead over the Lattor. Recalts of the abavementioned tooks will be elaborated open in the easy of this pepart.

the Patrol and good.

Spilling Sea is

and 200 0/3/64

Departes Mile at 0.30 incre-Arrived (2021 28 at 17:10 Source-Concerned with Land Connectivity on, mand to Make and Auril Saffin Postantic. Inspectance of houses whill it - Dermitter others. Sopervises of eming of strong and environment area.

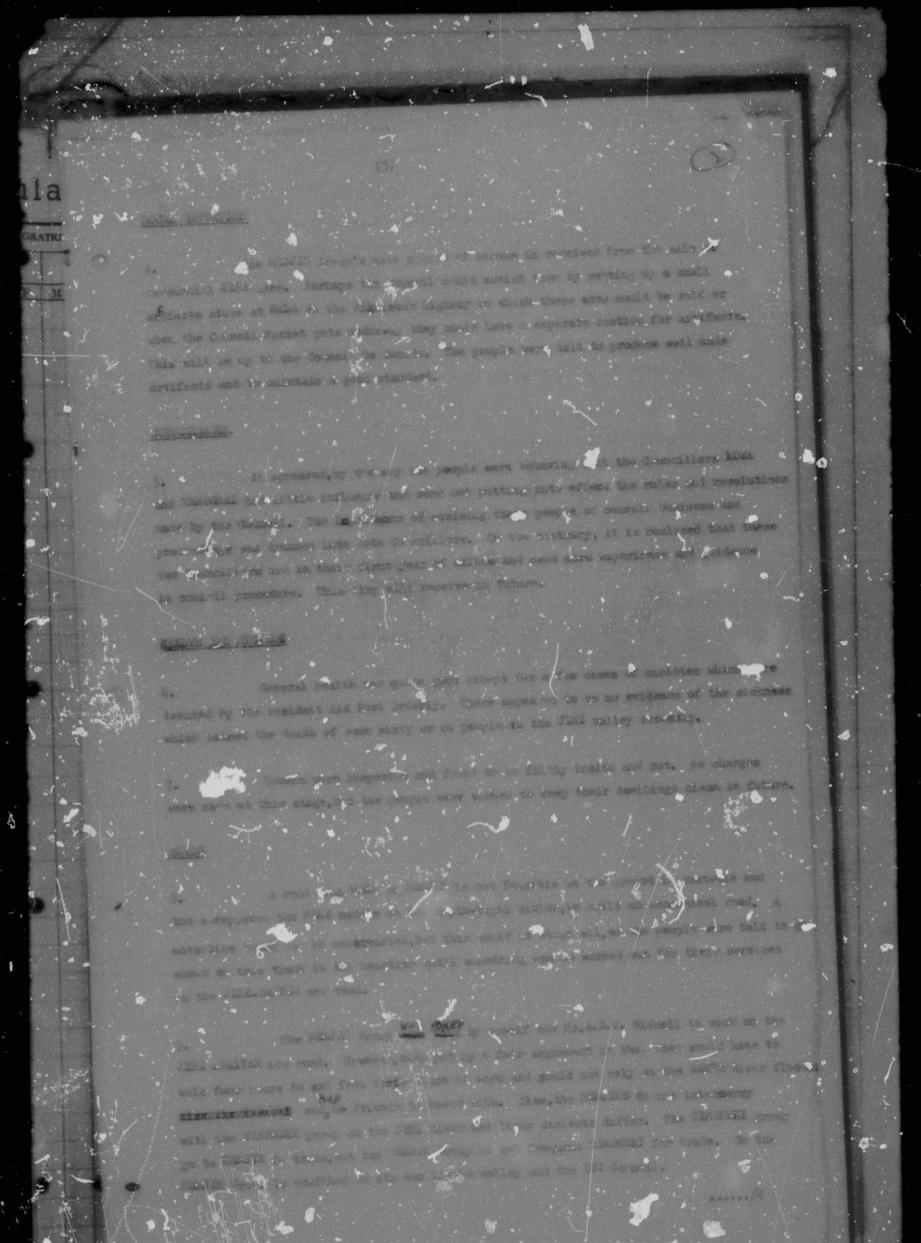
Tent ALLEL A MAN

Epiters to shall be some res from a propher and the Seal story for Personale shine white to stated. Ment MANJAN.

and an and a second s

Patric Singlecon.

15



Beaus Concinend

10. However, there is mathing to stop the Ministry rees and ding a new road along the Optics have tabley to their land boundary with Calabilit teaches the proposed new Juli - walling road.

CONCLUSION

RATIO

M

Pool .

11. The should be prope of sure to be parts a uny behind the Wages Skewey people in general torelegiont. They are mainly binders of scales, rough torrely, isolation at heary reinfall.

10. But one present they will have to cope with tax by the sale of JHI axes and sale help. The main cope the Ostovill can assist them is by replacing the present mature material life Poss with a Conversent building, mappinging materials for an artifacte store at hills and posses and shown's for routwark to TDIRUAL.

I empent de gu es another patrei te this area zithen the sent three

2.Gloesan)

14. For your information ploase.