A California Souvenir El Cajon Valley

CENT

STAMP HER

TO OPEN

Mr. Clare Smith



PUBLISHED BY

THE EL CAJON VALLEY IMPROVEMENT SOCIETY EL CAJON, CALIFORNIA

COMPLIMENTS OF



VIEW SHOWS A SECTION OF ONE OF THE EUCALYPTUS GROVES IN

EL CAJON VALLEY

SAN DIEGO COUNTY, CALIFORNIA


Eucalyptus Cimber

This is coming to be a profitable product in All parts of the State. It has been so in this Valley many years. Some of the oldest and best Groves are found here. Volumes have been Written on the uses and profits of eucalyptus. These trees are cut once in 7 to 10 years, and Reproduce themselves from the stump, Which seems to live forever. There is a great variety of Eucalyptus.

Special to those Interested The El Gajon Valley News has published a Series of articles by men of several years Experience here, who have succeeded. These articles are valuable information To anyone beginning here now, or who Would like such information before coming. Copies will be sent on application.

FOR THIS OR ANY SPECIFIC INFORMATION ADDRESS

THE EL CAJON VALLEY IMPROVEMENT SOCIETY el cajon, california



VIEW OF THE EAST END OF

EL CAJON VALLEY

SAN DIEGO COUNTY, CALIFORNIA

Tts Charm Pictures cannot flatter El Cajon Valley. They do not show the wonderful coloring, nor Reveal the beauties of the climate, And the fact that some crop is harvested here Every month of the year.

Tts Name The name El Cajon is Spanish. Is pronounced "El Cahone," and means "The Box." So named because surrounded by a Range of mountains.

Tts Climate Travelers who have visited all parts of The world, including Southern California, Agree that "the San Diego bay region" has the Best climate on earth. El Cajon Valley is part of the territory named.

FOR SPECIAL INFORMATION, ADDRESS THE EL CAJON VALLEY IMPROVEMENT SOCIETY EL CAJON, CALIFORNIA



VIEW SHOWING A RANCH HOME GROUNDS, AND WEST END OF

EL CAJON VALLEY


SAN DIEGO COUNTY, CALIFORNIA

Its Eocation El Cajon Valley is 15 miles inland from The City of San Diego, a coast city of 40,000 People. It is reached by the San Diego, Cuyamaca and Eastern Railroad, with three Passenger trains each way daily. A broad boulevard also connects The Valley with the city — a beautiful drive.

Tts Area The Valley proper is about 7 miles long And 4½ miles wide, but the territory known as El Cajon Valley comprises about 18,000 acres.

Its Population The population is now less than 2000. The Valley can well support 10,000 people. The large ranches sub-divided into small Tracts of 10 and 20 acres each, could be made Much more profitable by careful management.

THE EL CAJON VALLEY IMPROVEMENT SOCIETY EL CAJON, CALIFORNIA



VIEW SHOWING HIGH SCHOOL AND MERIDIAN GRAMMAR SCHOOL

EL CAJON VALLEY

SAN DIEGO COUNTY, CALIFORNIA

Cost of Land The selling price of land now ranges From \$50 to \$100 for raw land, and from \$250 to \$500 for improved ranches, per acre. The higher price includes water right worth Now \$600 for a miners' inch, pepertual flow.

Tts Eocal Advantages There are three villages, El Cajon in the West, Bostonia in the East, and Santee on the North. Each has its postoffice, stores, school, etc. There is a bank, a newspaper, a Telegraph Co., a Telephone Co., which supplies Service to ranchers and town residents. There are two mails in and out daily, with Rural free delivery to all parts of the Valley. There is one mill, one lumber vard, Also blacksmith and machine shops. There are three churches. Three grammar schools and one high school. The people are hospitable and sociable. An intelligent and well-to-do farmer, who has Come here to live, and who has experience as a School director, says of our high school: "It is The best I ever saw in a country community."

FOR SPECIAL INFORMATION, ADDRESS

THE EL CAJON VALLEY IMPROVEMENT SOCIETY el cajon, california



VIEW SHOWS AN IRRIGATED ALFALFA RANCH, WATER BEING PUMPED

EL CAJON VALLEY

SAN DIEGO COUNTY, CALIFORNIA

Dairying

This picture shows one of the alfalfa and Dairy ranches of the Valley—135 acres in alfalfa. The water is pumped from wells at easy depth. The average crop is 8 tons per acre—6 cuttings. It costs an average of \$3.00 per ton to produce. The average price is \$10.00 per ton in field. All Dairy products are marketed in San Diego daily.

Small Ranches

If the large grain ranches in the Valley were Sub-divided into 10 and 20-acre tracts, they could Be made more profitable, and the alfalfa lands Would more than supply all demands for hay, Milk and butter. The small ranch wisely and Diligently cared for brings best results here.


Uineyards

One of our successful ranchers says, from Experience: "One year with another nothing Pays better than raisin grapes. Eighty per cent Of the Valley will grow grapes." As an example Of their success, one man has made a living for Twenty years from ten acres of vines, and Takes trips East nearly every year.

FOR SPECIAL INFORMATION, ADDRESS

THE EL CAJON VALLEY IMPROVEMENT SOCIETY

EL CAJON, CALIFORNIA



VIEW FROM SOUTH, SHOWING EL CAJON VILLAGE

EL CAJON VALLEY

SAN DIEGO COUNTY, CALIFORNIA

Products

The principal products of the valley are raisins Grapes, oranges, lemons, olives, peaches, Berries, barley, wheat, oats, Alfalfa, milk, butter, eggs and poultry. It is usual to harvest 6 crops of alfalfa each year. This Valley is the natural home of the raisin grape.

Water

All crops, except grain and grapes, are Irrigated, either from the San Diego Flume, Which supplies most of the high lands, or from Individual wells and pumping plants. The average depth of these wells is 35 feet. The average flow is about 8 inches. 'No. 1 Distillate, a California product, is the fuel used In pumping, and costs 11 cents per gallon Delivered at the pump.

\$0il

The soil generally is sandy loam and Decomposed granite, and varies in different Localities. The best citrus fruits are raised on The slopes, the higher ground being Less liable to frost.

FOR SPECIAL INFORMATION, ADDRESS THE EL CAJON VALLEY IMPROVEMENT SOCIETY EL CAJON, CALIFORNIA