E.F. CRIP LAND APPLICATION HenshawLake Sent application to Wickham

2-27-24

Order for publication of hotice sent 3-31 to Wickham to be printed 5 weeks in the Escondido Times-Advocate

5-3

Date set for Final Proof before Mathews at his office on May 27th. Mr. Mathews has received list of questions to ask Mr. F. questions and. Jar by & 3.

SCRIPPUR

From the papers of Ed Fletcher, the following letters have been removed to the alphabetized correspondence files:

"LAND SCRIP PURCHASE"

```
HUBER, W. L.:
Fletcher to Huber, 8/2/23'
Huber to Fletcher, 8/8/23 /
FAVORITE, J. H.:
Fletcher_to Favorite, (3 letters) 1/19/24, 1/10/24,
1/3/24
Favorite to Fletcher, (4 letters) 1/12/24, 1/10/24,
1/5/24, 12/28/23
PRATT, M. B.:
Pratt to Fletcher, 8/18/23
Fletcher to Pratt, 8/18/23
*And the following entire files:
KINGSBURY, W. S., (1923-24)
WICKHAM, Eldon B., (1923-24)
```

Charles K. Fletcher	
For and in consideration of	
Ten and Vo/100	DOLLARS,
	er.
Joss hereby grant to	
County of San Diego	, State of California, bounded and described as follows: Northeast Quarter of Section Twenty-thr
County of San Diego Northwest Quarter of the	, State of California, bounded and described as follows:
County of San Diego Northwest Quarter of the	, State of California, bounded and described as follows: • Northeast Quarter of Section Twenty-thr
County of San Diego Northwest Quarter of the	, State of California, bounded and described as follows: • Northeast Quarter of Section Twenty-thr
County of San Diego Northwest Quarter of the	, State of California, bounded and described as follows: • Northeast Quarter of Section Twenty-thr
County of San Diego Northwest Quarter of the	, State of California, bounded and described as follows: • Northeast Quarter of Section Twenty-thr
County of San Diego Northwest Quarter of the	, State of California, bounded and described as follows: • Northeast Quarter of Section Twenty-thr
County of San Diego Northwest Quarter of the	, State of California, bounded and described as follows: • Northeast Quarter of Section Twenty-thr

	•
	cribed premises unto the said Granteehis
rs and assigns forever,	
tness my hand and seal this	
tness my hand and sealthis	

1

STATE OF CALIFORNIA, . County of San Diego. } ss.


known to me to be the person.... described in and whose name..................subscribed to the within instrument and acknowledged to me that.......he.......executed the same.

IN WITNESS WHEREOF, I have hereunto set my hand and affixed my Official Seal, at my office, in said County of San Diego, State of California, the day and year in this certificate first above written.

in om-

Notary Public in and for the County of San Diego, State of California

My Commission expires December 7th 1926



· · · · · ·

Department of the Interior, U. S. Land Office, Los Angeles, Calif. Attention of the Commissioner

Juit Sirs:

The notices have been sent to Rebecca E. Doyle, ------, requiring them to file their affidavits supported by two corroborating witnessed to the effect that the land covered in their application for stone and timber is more valuable for that purpose than for grazing. Affiant has prepared affidavits which are now being executed and same will be in the mail to you within a day or two. These notices did not reach us intil after the

30th of June, and we presume that our 30 days' time to file that these affidavits dates from/period and they will reach you by or before the 30th of July.

Very truly yours,

letter sent by Hugh Sauders-

Write to George Wickham's brother in Los Engeles about stone and timber applications giving him a history of the matter and ask him what can be done, if anything, in the matter.

STONE OR TIMBER APPLICATION

Sept. 18th, 1928

· Cora Belle Fletcher	St of the NE1, the NE1 of SE1, Sec. 15; Also the NW1 of SW1, Sec. 14, all in Township 11 S., R. 2 E., S. B. B. M.
Jarvis Lothrop Doyle	The SE1 of SE1, Sec. 24, T. 11 S., R. 2 E., S. B. B. M.
Charles Kimball Fletcher	NW ¹ of NE ¹ , Sec. 23, T. 11 S., R. 2 E., S. B. B. M.
Catherine F. Taylor	Lot 3, Section 5, T. 10 S., R. 1 W., S. B. B. M.
Ed Fletcher, Jr.	The N ¹ / ₂ of SW ¹ / ₄ , SW ¹ / ₄ of NW ¹ / ₄ , Sec. 24, T. 11 S., R. 2 E., S. B. B. M.
Benjamin Harrison Taylor (Rejected acct.) (Letter "G" ·)	The SE1 of NW1, Sec. 31, T. χ' 9 S., R. 1 W., S. B. B. M.
Irene Fait	NE1 of NW1, Sec. 6, T. 10 S., R. 1 W., S. B. B. M.
Rebecca Fletcher Doyle	The SE ¹ of the SE ¹ of Sec. 23, T. 11 S., R. 2 E., S. B. B. M.

Evalyn Z. M. Fait (Rejected acct.) (Letter "G")

Katherine Lee May

The SW2 of SE2, Sec. 31, T. x 9 S., R. 1 W., S. B. B. M.

The Et of NW2, Sec. 15, T. 11 S., R. 2 E., S. B. B. M.

SW1 of SW1 of Sec. 10, Mary Catherine Batchelder Fletcher T. 11 S., R. 2 E., S. B. M.

Serial No.	Neme	Description
035264	Irene Fait 🗸	NEL NW1 (Lot 6) Sec. 6. T. 10 S., R. 1 W., S.B.M.
✓ 035265	Catherine F. Taylor /	Lot 3, Sec. 5, T. 10 S., R. 1 W., S.B.M.
 ✓ 035266 	Cora Belle Fletcher	St NEt, NEt SEt Sec. 15, NW: SW: Sec. 14, T. 11 S., R. 2 E., S.B.M.
035267	K. L. May	E: NW: Sec. 15, T. 11 S., R. 2 E., S.B.H.
035268	Rebecca F. Doyle 🗸	SE: SE: Sec. 23, T. 11 S., R. 2 E., S.B.H.
035270	Charles K. Fletcher	NW2 NE2 Sec. 23, T. 11 S., R. 2 E., S.B.H.
035271	Jarvis L. Doyle	SEL SEL Sec. 24, T. 11 S., R. 2 E., S.B.K.
035269	Ed Fletcher, Jr.	N1 SW1, SW1 NW1 Sec. 24. T. 11 S., R. 2 E., S.B.M.
V 035289	Mrs. Mary C. B. Fletcher	r SW1 SW1 Sec. 10, T. 11 S., R. 2 E., S.B.M.

a second s

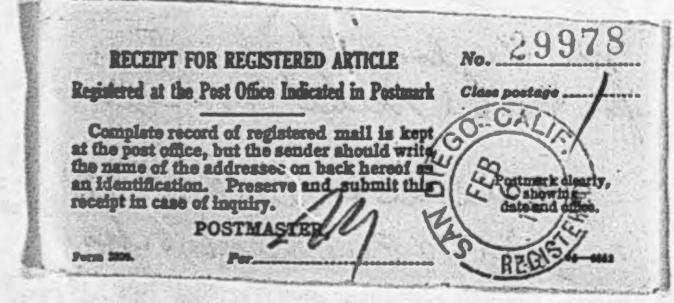
B. H. Taylor

Stone or Timber Entry No. 035887

NENN: - Appraised at \$100.00. Sent \$100 on 3-19/24

Final Proof set before Los Angeles office 6-24-24 10 A.M. and it is necessary for Mr. Taylor to appear personally. Notice of Publication in Escondidon Times-Advocate(handled by E.B.Wickham) must be taken to L. S. with Mr. Taylor, if affidavit is sent to him.





to. I. Paylor those an Pitchieve Satury 20. Officer too tor, drot .00.0000 as besterbash - Toutent 北京小豆主辛苦。 colling definite and enclose for theory feals stor tot theseose at or one .M.A Of AS-SC+a To colton to appear certonally. . Dotton

Publication in Ausonitics Himos-Advocte(Sanited by N.S. Mukham) must be taken to 5. S. eith 4. Taylor, if affidavit is sent by him.

SHOULD WR CONTRACTOR OF WERE SOIT CONT TO 10 ADDRESS

mir. Taylows apple cation r Daill Nodges-Contain Tecord of registered arise of the addresses on back hereo altre Tumber at Ze hlipt of Public Works

Department of the Interior GENERAL LAND OFFICE	J	RECE	IPT	NO	269002	24
4-131 Form approved by Comptroller of Treas January 9, 1915.	m y					
EN	U. S. LAND OFFIC	DE, LOS A	ngeles, Cal.	, Feb. 7, 19	923.	
RECEIVED of Ten & 00/100	Benjamin H.	Taylor,	920 8th St.	, San Diego (Address.)	, Cal.	n with
Timber or Stone	Application plication and act under which		, SERIAL	No. 035	887	
Purchase money,			acres, at \$	per acro		
Purchase money, excess a	rea.		acres, at \$	per acre		
Fees					10	00
Commissions on		*******************	acres, at \$	per acre		
Testimony fees,		words, a	at cent	s per 100 words		
Contest fees,		words,	at cent	s per 100 words		
Transcripts of records,		words,	at cent	s per 100 words		
Interest,\$	from		to(Inclusive.)	, at%		
Surplus amount tendered		***************				
plats		, at \$	each	•••••••		

			/	/		
		AM	Total		10	00
		MU	Life	, Receiver	of Public Mo	neys.

This Receipt is evidence only of the receipt of the amount indicated, and must be issued at the time the money is received, without regard to the subsequent allowance or rejection of the application, entry, etc., due notice of which will be given. In case of error in this Receipt, notify the Receiver of Public Moneys where issued, and the Commissioner of the General Land Office, Washington, D. C. In writing to the local land office or the General Land Office concerning the application or entry in connection with which this Receipt issued, always give the above Serial Number and the Receipt Number.

Departmental regulations approved by the Secretary of the Interior November 30, 1908.

11.192.

DEPARTMENT OF THE INTERIOR.

TIMBER OR STONE ENTRY.

U.S. LAND OFFICE, LOS Angeles, California

RECEIPT No.

278

APPLICATION AND SWORN STATEMENT.

(TO BE MADE IN DUPLICATE.)

I, Benjamin Harrison Taylor (Give full Christian name.) (Male or female.) hereby make application to purchase the Northwest quarter of the North-East quarter and the Northwest quarter of the Northwest quarter of Section 18 , Section 18 Township 13 3 , Range 2 W. , San Bernardino Meridian. containing 80 acres, within the LOS Angeles, Calif. land district, in the State of California , and the timber thereon, at such value as may be fixed by appraisement, made under authority of the Secretary of the Interior, under the act of June 3, 1878, commonly known as the "Timber and Stone Law," and acts amendatory thereof, and in support of this application I do solemnly swear that I (Applicant must state whether native born, naturalized, or has filed declaration of intention to become a citizen. If not native born, certified copy of naturalization or declaration of intention, as case may be, must be filed with this affidavit.) Benjamin Harrison Taylor, am a native born citizen of Indiana and citizen of the United States, of the age of ______ years, and by occupation a Aviator ; that I did, on February 5th 1923, examine said land, and from my personal knowledge state that

said land is unfit for cultivation and is valuable chiefly for its Stonetimber; and that to my best knowledge and belief, based upon said

examination, the land is worth \$75.00

dollars, and the timber thereon, which I estimate to be

fret, board measure, is worth _____\$125.00

Stone

dollars, making a total value for the land and timber of

\$200.00 dollars, and no more; that the land is uninhabited; that it contains no mining or other improvements, nor, as I verily believe, any valuable deposit of gold, silver, cinnabar, copper, coal, or other minerals, salt springs, or deposits of salt; that I have made no other application under said acts; that I do not apply to purchase the land above described on speculation, but in good faith to appropriate it to my own exclusive use and benefit, and that I have not, directly or indirectly, made any agreement or contract, in any way or manner, with any person or persons whomsoever, by which the title I may acquire from the Government of the United States may inure in whole or in part to the benefit of any person except myself; that since August 30, 1890, I have not entered and acquired title to, nor am I now claiming, under an entry made under any of the nonmineral publicland laws, an amount of land which, together with the land now applied for, will exceed in the aggregate 320 acres; that I am not a member of any association, or a stockholder in any corporation which has filed an application and sworn statement under said act; and that my post-

office address is 920 Eighth Street

(If a city, street and number must be given.)

at which place any notice affecting my rights under this application may be sent.

request that notice be furnished me for publication in the

Escondido Advocate newspaper, published

(The newspaper must be one of general circulation, published nearest the land.)

"我们,你开关了。""你是我们的人,你是你们的?"

the second s

Escondido, Calif at

(Sign here, with full Christian name.)

1200 AD B- 202 C

The mention and the state of the state of the state of the

Nore.-Every person swearing falsely to the above affidavit will be punished as provided by law for such offense. (See Sec. 5392, R. S., below.)

In addition thereto, the money that may be paid for the land is forfeited, and all conveyances of the land, or of any right, title, or claim thereto, are absolutely null and void as against the United States.

tong retay en anti-abarration (no na taba dation)

THE BRAD CHARGE DATE OF ALL'SCATE 10 STALLOT L. DO LARDON SHORE I HEREBY CERTIFY that the foregoing affidavit was read to or by affiant in my presence before affiant affixed signature thereto; that affiant is to me personally known (or has been satisfactorily identified before me .by _________(Give full name and post-office address.)

Chounty and State.)

n'attent de siet - vale

that I verily believe affiant to be a qualified applicant and the identical person hereinbefore described, and that said affidavit was duly

- manda a star in and the start and the second starting subscribed and sworn to before me at my office, in _____ (Town.)

and the start the Engine and a let of and and the of the second land district, this_____day

of _____, 19_____, 19_____, Entropy and the statement of the part of the Dark Port

teneration of the second strends and CONTRACTOR OF WINDS. Gounty Clerk and ex-officio clerk of the Superior Court of San Diego County, State

(Official designation of officer.)

后把总是自己的财物。

of California.

REVISED STATUTES OF THE UNITED STATES. TITLE LXX .- ORIMES .- CHAP. 4.

SEC. 5392. Every person who, having taken an oath before a competent tribunal, officer, or person, in any case in which a law of the United States anthorizes an oath to be administered, that he will testify, declare, depose, or certify truly, or that any written testimony, declaration, deposition, or certificate by him subscribed is true, willfully and contrary to such oath states or subscribes any material matter which he does not believe to be true, is guilty of perjury, and shall be punished by fine of not more than two thousand dollars, and by imprisonment, at hard labor, not more than five years ; and shall; moreover, thereafter be incapable of giving testimony in any court of the United States until such time as the judgment against him is reversed. (See Sec. 1750.) CONTR.-In addition to the above penalty, every person who knowingly or willfully in anywise procures the making or presentation of any false or fraudulent affidavit pertaining to any matter within the jurisdiction of the Secretary of the Interior may be punished by fine or imprisonment. 6-2581

WEITIGATION AND CAMBELL MARCHNELL

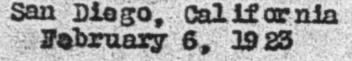
rudpa marco subgreen frag de Taraqueen ave te

Carling and the second second second

ANNER OF ELONGE COLUMN

1 The short of the indicator

they are all all statements and an an are all



279

Department of Interior. U. S. Land Office. Los Angeles, Calif.

Gentlemen:

Inclosed herewith you will find application under the Timber or Stone Act, together with U. S. postal money order for \$10.00 to cover filing fee. I wish to claim whatever rights or privileges which may accrue to my benefit by reason of service in the World War. I was in the Air Service as an instructor in flying, having enlisted on July 23, 1917.

Yours very truly,

(Bigned) B. H. Jaylor

BHJ: M.E.



DEPARTMENT OF THE INTERIOR

UNITED STATES LAND OFFICE

Los Angeles, California (Piece.) February 17, 1923. (Dam.)

Benjamin H. Taylor, 920 Eighth Street, San Diego, California. NOTICE OF REJECTION or Suspension.

Vol. Eno. no. 279

Sir:

KA

In reference to your ap	States and a state	Carl States	
	and the state of the	Section 1	for the
NWINEI, NEINWI,		*********	, Section 18.,
Township 13 S., , Range	2 W.,		S.B. Meridian,
you are advised that on	Febr. 7,	1923	, the Register and
Receiver of this office	Suspende (Insert "Rejected" of	d r " Busy-raded " as	the same for
the reason that plat was o	fficially	filed	January 30, 1923,
and the application must b	e suspend	ed for	91 days from that dat
in accordance with existin	g regulat	ions. Y	ou will be advised
later of the action taken.			

You are allowed thirty days from notice hereof in which to

or to appeal from this decision to the Commissioner of the General and orfice, and open your failure to take such action within the time specifies, he take will be closed without further notice of you from this office. If an appeal is taken herefrom it must be filled in this cifice Please return this letter, in case you take any action or

Please return this letter, in case you take any action or desire further information on the subject. Respectfully,

Lendley J. Valenting Register.

the second state of the se





920 Eighth Street, San Diego, California,

June 1, 1923.

2 2544

Mr. Dudley T. Valentine, Register, United States Land Office, Los Angeles, California.

My dear Sir:

Referring to my application for Stone Entry for the Northwest Quarter of the Northeast Quarter and the Northeast Quarter of the Northwest Quarter of Section 18, Township 13 South, Range 2 West, S. B. M., No. 035887. will say that you agree to advise me later of the action taken as per your communication from Los Angeles dated Feb. 17th, 1923.

I understood that I had preference in the matter of application for these lands owing to the fact that I was in the service for 18 months during the World War in the Air Service.

Yours very truly,

1 nt



DEPARTMENT OF THE INTERIOR

035887

UNITED STATES LAND OFFICE

Los Angeles, Calif.

(Plane)

June 4, 1923.

Mr. B. B. Taylor, 920 Eighth Street, San Diego, Calif.

My dear Sir:

N

BH

Replying to your letter of June 1st, 1923 relative to your application for Stone Entry No.035887 for lands in Sec 18, T. 13 S. R. No 2 W. S. B. M., you are advised that the application was allowed, and sent to the Chief of Field Division on May 15, 1923 for appraisement. We have not yet received the appraisement.

Very Respectfully, Jendley & Jalenti Register. Receiver.

DEPARTMENT OF THE INTERIOR

り 9. 1 41 40 - (への)



UNITED STATES LAND OFFICE

Los	Angeles.	California.
1.000	(Place.)	
1. 1. N.	Maroh 12.	1924.
11.02	(Data.)	

Benjamin Harrison Taylor. 920 Eighth Street, San Diego Celifornia. -NOTICE-OF REJECTION or Suspension.

Gentlemen:

5.3 ac flooded below

2 7 re. between 315 + 330

the 315

NEG

In reference to your application No. 035887 Timber and Stone Application for the. NWINEL and NEINWI of , Section 18 135 155 , Range 2 W. S. B. Meridian, Township you are advised that on March 10th .. 1924. , the Register and Receiver of this office rejected the same for (Insert "Rejected" or "Buspended," as the case may be.) the reason that as to the NWINEL for the reason that the Chief of Field Division reports that the land applied for (NW2NE27 is not chiefly valuable for timber or stone, but is chiefly valuable for grazing. You may, within 30 days, submit a showing by N affidavit corroborated by at least two witnesses having actual knowledge of the character of the land, setting forth facts which tend to disprove the appraisement and that it is chiefly valueble for timber and stone thereof, and if a prima facie showing is made, a bearing shall be ordered to determine the facts. The other 40 acres (NELNW1) has been appraised at You are allowed there to be a to be and the to be to b \$100.00. You are allowed 30 days from notice hereof in which to pay said \$100.00, on WEINW2. Also allowed 30 days from notice in which to withdraw your application, or file completed affidavit and apply for a hearing, on NEINEL

or to appeal from this decision to the Commissioner of the General Land Office; and upon your failure to take such action within the time specified, the case will be closed without further notice to you from this office. If an appeal is taken herefrom it must be filed in this office. Please return this letter, in case you take any action or desire further information on the subject. Respectfully,

Jendly Malenti Register.

3174 B Street. San Diego, Calif. March 19, 1924.

U. S. Land Office. Los Angeles, Calif.

Gentlemen:

035887

Answering yours of the 12th, inclosed find check for \$100 for the payment of the Northeast quarter of the Northwest quarter.

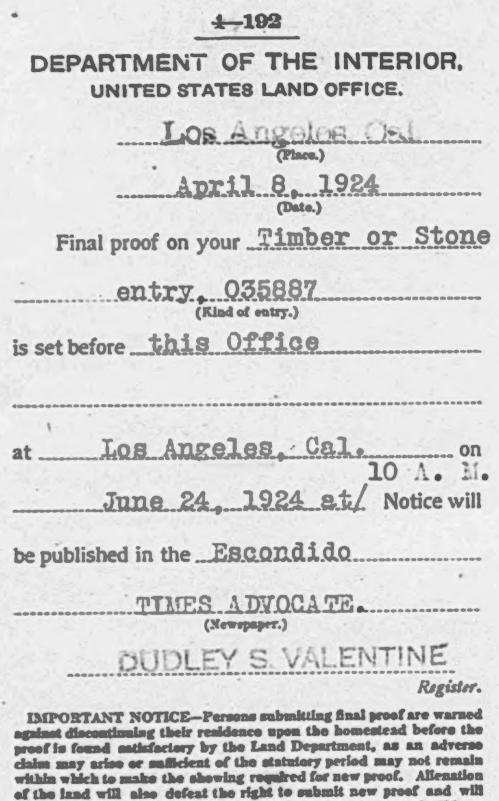
Can I not get state scrip costing \$6.50, and in that way acquire the Northwest quarter of the Northeast quarter, all the above property being in Section 18, Township 15, South Range 2 West, S. B. M.? If so, I will immediately have it scripped.

The records show that there are 5.3 acres under water under a permit heretofore granted to the San Dieguito Matual Water Company. I am willing to accept a deed from the government or the state subject to that permit heretofore granted.

kindly make any suggestions that will help me to clear up this situation and get a patent at an early date.

Yours very truly.

B. H. Taylor.



forfeit the entry if proof is finally rejected.

6-816

DEPARTMENT OF THE INTERIOR, UNITED STATES LAND OFFICE, LOS AIRSeles, Cal.

(Place.)



Benjamin Harrison Taylor,

San Diego, Cal.

6-816

DEPARTMENT OF THE INTERIOR

UNITED STATES LAND OFFICE

Los Angeles, Calif., (Phon) March 21, 1924. (Date)

Mr. B. H. Taylor, 3174 B Street, San Diego, Calif.

Dear Sir:


AP

Your letter of March 19th enclosing check for \$100. in connection with Timber and Stone application 035887 has been received. As suggested in your letter, yop will of course have to take patent subject to any existing rights of way.

If you wish to acquire the NWLNEL by the purchase of Scrip, you may execute the enclosed withdrawal form, filling in said NWLNEL Sec. 18, Tp. 18 S., R. 2 W., S. B. M. It is not necessary to have your signature acknowledged. You may then take the matter up immediately with the State Surveyor

General, Sacramento, who will instruct you as to the proper

procedure.



Insert date when examination of the land was made. This date must not be more than 90 days prior to the filing of the scrip----In case the applicant canno make the non-mineral affidavit-it may be executed by anyone who knows the facts and has examined the land within the 90 days prior to the filing of the scrip

REW

DEPARTMENT OF THE INTERIOR

11

UNITED STATES LAND OFFICE Los Angeles, California March 4, 1924.

(Signature)

RELINQUISHMENT OF ENTIRE CLAIM

I hereby relinquish to the United States all my right, title and interest in and to Entry No. _____, made at Los Angeles, California, the land being described as follows (legal description, section __6 Twp. _____ Range i _____, Meridian

Acknowledged before me this Fourth day of March, 1924. Lou B. Mathews

copy of relinquishment sent to Mr. Wickham in the case of Catherine F. Taylos, Katherine L. May, Jarvis L. Doyle, Rebecca F. Doyle, Cora Belle Fletcher, Ed Fletcher, Jr. Irene Fait, Mary C. B. Fletcher

APPLICATION TO PURCHASE LIEU LANDS

UNSULTABLE TOR CULTIVATION

Los Angeles, California Land District STATE OF CALIFORNIA County of San Diego

2 TO THE STATE SURVEYOR-GENERAL SACRAMENTO:

I. Ed Fletcher, of San Diego County, do hereby apply to purchase the land hereinafter described, and in support of my application I do solemnly swear that I am a native born (born in State of assachusetts), a citizen of the United States, a resident of this State, of lawful age. That I desire to purchase from the State of California under provisions of title eight of the Political Code, the following described land in San Diego County, to wit: Lot 3, Sec. 5 (5.48a) Lot 6 Sec. 6 (39.85a) in Township 10 South Range 1 rest. SW1SW1 Sec. 10; NW1SW1 Sec. 13; NE12SE1, S2NE1, E2NW1 Sec. 15; SE2SE1 Sec. 23; SW1NW1, N2SW1, SE1SE2 Sec. 24 Township 11 South Range 2 East, S.B.B.M.

9 State of California of one-sixteenth of all coal, oil, gas, and 10 other mineral deposits in the land herein applied for, Sec. 2 Chap 303 State of Cal. 1921.

" containing 523.33 acres.

12

17

14 That I have made a personal examination of each and every legal sub-

¹⁵ That I desire to purchase the same for my own use and benefit, and 16 for the use or benefit of no other person or persons whomsoever, and that I have made no contract or agreement to sell the same. - - - -

18 Phat said land is not suitable for cultivation; that I have not entered any portion of any lands mentioned in section three thousand four hundred and ninety-four of the Political Code (to wit, the unsold

19 20 21	portion of the five hundred thousand acres granted to the State for school purposes, the sixteenth and thirty-sixth sections and the lands selected in lieu thereof) which, together with that now sought to be purchased, exceeds 640 acres.
- 22	
23	day of Mark, 1924. P.O. Address Sau Deca
24	finterniticus in faulting county
25	非一致以后来。自己的理论和意思的意思,可以是有些不可能是是不可能自己的问题。但是是是不是是不是是不是是不是是不是是不是是不是是不是是不是
	(a) If there is an adverse occupation, then the affidavit must show that the township has been sectionized three months and that the adverse occupant (giving his name) has been in such occupation for
27	Land Office. (Section 3495, Political Code).
28	算法,并且是要当时是一个的是这些正确的。""这个,并且是你有可能的。"我们的算道是,在MALL,如何是4.4分,就是我的心地的算法,这个时候就
29	NOTE: If any portion of the land applied for is not open to entry, the Surveyor-General shall file the application for such portion as may be open to entry, eliminating from the application
30	such land as may not be open to entry. (Section 3495, Political Code)
43.2	any false statement contained in the affidavit provided for in section 3495, defeats the right of the applicant to purchase the land
	or to receive any evidence of title thereto, and if wilfully false, subjects him also to punishment for perjury. Timber lands belonging
33	to this At

计同时 计算机 网络拉拉拉 化分子

State shall be sold for cash only; and the Surveyor-General and

Register of the State Land Office must make and enforce all necessary rules and regulations to prevent the sale of, or issuance of any evidence of title to, any timber land of the State, except on payment in cash of the full price fixed therefor by law. Section 3500, Political Code.)

All applications, under whatsoever act, filed in the office of the Surveyor-General, must be retained ninety dayf before approval and must be approved (when there is no conflict) by the Surveyor-General, at the expiration of six months: subject, however, to the provisions of sections 3406, 3407 and 3498 of the Political Code.)

No application shall be approved which describes land situation in more than one county or land situatied in more than one United States land district. (Section 3498, Political Code.)

\$5.00. EACH APPLICATION MUST BE ACCOMPANIED WITH A FILING FEE OF #

DE PECTITOUS CONSTRAD YOUR APPLICATION CAREFULLY

); be parom ten, erceeds sio nerres;

18 Phil call land is not suitable for cultivetion; that I have not obtained on section tires thousand in section tires thousand in section tires thousand in section tires the rousand portion of the portion of the portion of the contract domain acres granted to the state for any solution of the section in the section of the section of the section of the last of a solution of the section of the

10 That I debine to contained of activity of the suit penetic, and 10 that I rate made to contained of activity to sell the same.

Beny sure nede (Narronal esergiachica principant every let -

12 Containing 525.55 Acres. 12 Chet Shere is no cocucation of said land severe is

9 Stude of Criticornia of Gra-Gritbergel of all coult off, off, gas. and 0 bolier mineral dependent if the line busic collection of the descent 0 305 State of Jal. 1981.

nurginue the line defaultion to the line of the l

in the 71 m made a construction of contrast or match and a set

31.74 B Street, San Diego, Calif. April 4, 1924.

Lr. Dudley S. Valentine, Register, Department of the Interior, United States Land Office, Los Angeles, Californis.

Dear Sir:

Answering yours of March 21st, enclosed

find withdrawal form properly filled in and signed covering the NWANEW Sec. 18, Tp. 1.8 S., R. 2 W. S.B.M.

Yours traly,

M



April 4, 1924.

Hr. Dudley Valentine, Register, Department of the Interior, United States Land Office Los Angelos, California.

Dear

The state



3174 B Street, San Diego, Calif.

april 9-1924

Mr. Dudley S. Valentine, Register, Department of the Interior, United States Land Office, Los Angeles, Calif.

Dear Sir:

It has been noticed today that the description given in Notice of Rejection from your office covering my application No. 035887, gave the township as 15 South. My withdrawal was filled in from this notice and not checked, so I would appreciate it is you would see that the legal description of the property of the withdrawal sent you reads as follows:

> Northwest Quarter of Northeast Quarter of Section 18, Township 13 South, Range 2 Nest.

> > Yours truly,

BHT :M

CHAPTER 721.


An act to amend section 3498 of the Political Code, relating to approval of applications for state lands.

(Approved May 1, 1911; Stats. 1911, p. 1409.)

The people of the State of California, represented in senate and assembly, do enact as follows:

SECTION 1. Section 3498 of the Political Code is hereby amended so as to read as follows:

3498. All applications, under whatsoever act, filed in the office of the surveyor general, must be retained ninety days before approval. Before approval by the surveyor general, the applicant must appear before him in person, or before a deputy surveyor general, or before some person authorized to administer oaths, and designated by the surveyor general, at such time and place as he may fix, and answer, under oath, such interrogatories as may be put to him regarding his application, or the truth of the same, or any fact or circumstance connected therewith, and shall furnish such other or further evidence thereof as may be required by the surveyor general. The surveyor general shall mail to each applicant, addressed to the said applicant at the address given in the application, a letter or notice specifying the time and place of such hearing, which letter or notice shall be mailed at least ten days before such hearing. If it shall appear to the surveyor general that the application is made in good faith, and that all the facts stated in the application are true, and that the land applied for is subject to sale, he shall approve the application, otherwise he shall disapprove the same. All unapproved applications which have been on file over six months, wherein the applicant has not, before the expiration of said time, submitted himself for examination as above provided, and wherein proof has not been furnished as required by the surveyor general, or wherein a contest has not been referred to court or a demand made for an order of reference, as provided in section three thousand four hundred fourteen of the Political Code, shall be null and void; provided, however, that where applications are filed subject to the rights of a previous applicant, such subsequent applications shall not be approved until the rights of the first applicant shall have expired. No application shall be approved which describes land situated in more than one county, or land situated in





more than one United States land district. No application shall be approved by the surveyor general for any sixteenth or thirty-sixth section of school land belonging to the state which is situated within the exterior boundaries of a military, Indian or forest reservation created by authority of the United States, or of a national forest, national park or national monument, or within the exterior boundaries of lands withdrawn from public entry for forest purposes, or for swamp and overflowed land until the swamp and overflowed land is segregated by authority of the United States. Nothing herein contained shall be construed as a recognition that prior to the passage hereof, the said sixteenth or thirty-sixth sections, last above referred to, were offered for sale, or that applications therefor were to be approved or were subject to approval. The applicants in all applications filed but not approved, prior to the passage hereof, shall be allowed six months from the passage hereof within which to secure approvals under the provisions hereof.

SEC. 2. This act shall take effect immediately from and after its passage.

FOR

and the second of the lite water is standing the a present statistical statistical distribution of the statistical states and and the statistic states 2833 a len arten er Edd standigtavisti († 1997) Statum in er setter fra Statistika statum fra distantion († 1997) Statistika er setter fra and a set of the stand of the second of the second s a server the second second to the stand to the second second the definition of the second of the second frequent for Construction of the second second In the second sector of an all of the second s south the presidents and that a band the subletter these that

23826 1-22 238

No. 9088

B. H. Taylor Application for State Selection NW-NE1 Sec. 18, Twp. 13 S. Range 2 West

Sent check for cost of land and filing

Sent letter to Kingsbury saying that Mr. Mathews would take final proof on <u>6-10-24</u>

APPLICATION TO PURCHASE LIEU LANDS

UNSUITABLE FOR CULTIVATION

Los Angeles Land District STATE OF CALIFORNIA County of San Diego.

TO THE STATE SURVEYOR-GENERAL, SACRAMENTO:

I, Benjamin H. Taylor, of San Diego County, do

hereby apply to purchase the land hereinafter described and in support of my application I do solemnly swear that I am native born (born in State of Indiana), a cirizen of the United States, a resident of this State of lawful age. That I desire to purchase from the State of California under provisions of title eight of the Political Code, the following described land in County, to-wit

N.W.1 of NE1 Section 18, Twp 13 South Range 2 West SBM

containing 40 acres.

That there is no occupation of said land adverse to any that I have (a0 ---

That I have made a personal examination of each and every legal sub division of said land -

That I desire to purchase the same for my own use and benefit and for the use or benefit of no other person or persons whomseoever and that I have made no contract or agreement to sell the same ---

That said land is not suitable for cultivation; that I have not entered any portion of any lands mentioned in section 3494 of the Political Code (to wit, the unsold portion of the 5000 acres granted to the State for school purposes, the 16th and 36th sections and the lands selected in lieu thereof) which, together with that now sought to be purchased, exceeds 640 acres.

Subscribed and sworn to before me this 9th day of April, 1924. LOU B. MATHEWS BENJAMIN H. TAYLOR 3174 B St., San Diego San Diego County

11278

or to receive any evidence of title thereto, and if wilfully false, subjects him also to punishment for perjury. Timber lands belonging to this State shall be cold for each only; and the s Surveyor-General and Register of the State Land Office must make and enforce all necessary rules and regulations to prevent the sale of, or issuance of any evidence of title to, any timber land of the State, except on payment in cash of the full price fixed therefor by law. (Section 3500, Political Code.).

All applications, under whatsoever act, filed in the office of the Surveyor-General, must be retained ninety days before approval, and must be approved (when there is no conflict) by the Surveyor-General, at the expiration of six months; subject, however, to the provisions of sections 3406, 3407 and 3498 of the Political Code.

No application shall be approved which described land situated in more than one county or land situated in more than one United States land district. (Section 3498, Political Code.)

> EACH APPLICATION MUST BE ACCOMPANIED WITH A FILING FEE OF \$5.00.

OT, AS CAR THE PROPERTY AND A PROPERTY AND

Surveyor-General, must be retained ninety days before approval, and must be approved (when there is no conflict) by the Surveyor-General, at the expiration of six months; subject, however, to the provisions of sections 3406, 3407 and 3498 of the Political Code.

Success and the subscription works to the second state of the second second second second second second second

· 为你们当时,我们可能会了这些我们就一些你可能不知道,你们就是你们的你们就是你们的你能能是不能是不能能不能能不能能。"

and the second second second states of the second second second second second second second second second second

The second se

anno da ser e la contra sector de la proprieta de la contra El contra mente contra de proprieta de la contra de la contr

いいない サクラーバン ほうてい かいのうないとこの方式の分割時間です。

and and the second of the second s

NFG DEPARTMENT OF THE INTERIOR 035887

UNITED STATES LAND OFFICE

Los Angeles California. (Fine) April 12, 1924. (Date)

Benjamin H. Taylor, 3174 B Street, San Diego, California.

Dear Sir:-

1 Your letter & April 9th, calling attention to description of property as given in your withdrawal to entry No. 035887, has been received. The difference was noted in comparing with application, and was duly corrected.

Very respectfully,

Ludly D. Jalent Register.

Receiver.

3174 B Street. San Diego, California, April 30, 1924.

Mr. Dudley S. Valentine, Register, United States Land Office. Los Angeles, California.

Dear Sir:

I am

Referring to notice sent me under date of

April 8th that final proof on my Timber or Stone entry, 035887 is set before your office on June 24th, you state that notice will be published in the Escondido Times Advocate. I assume that your office has had this notice published as we did not receive a form of notice to be printed. I also understand that an affidavit of publication is necessary, and I should like to know whether it is up to me to get this affidavit for you.

Thanking you for letting me have this information,

Yours truly.

DEPARTMENT OF THE INTERIOR

UNITED STATES LAND OFFICE

Los Angeles Calif. (The) May 7, 1924.

Mr. B. H. Taylor, 3174 B Street, San Diego, Calif.

Dear Sir:


AP

Replying to your letter of April 30th wish to advise you that this office has attended to the publication of the notice. The newspaper should soon send you a bill for the ten week advertising, which you may pay direct to them. They will send the affidavit direct to this office, or should do so, but if they mail it to you, please bring it with you when you come to make your final proof.

Very respectfully,

Lendly D. Valentin Jegister. 1

Receiver.



DEPARTMENT OF THE INTERIOR,

JJD.

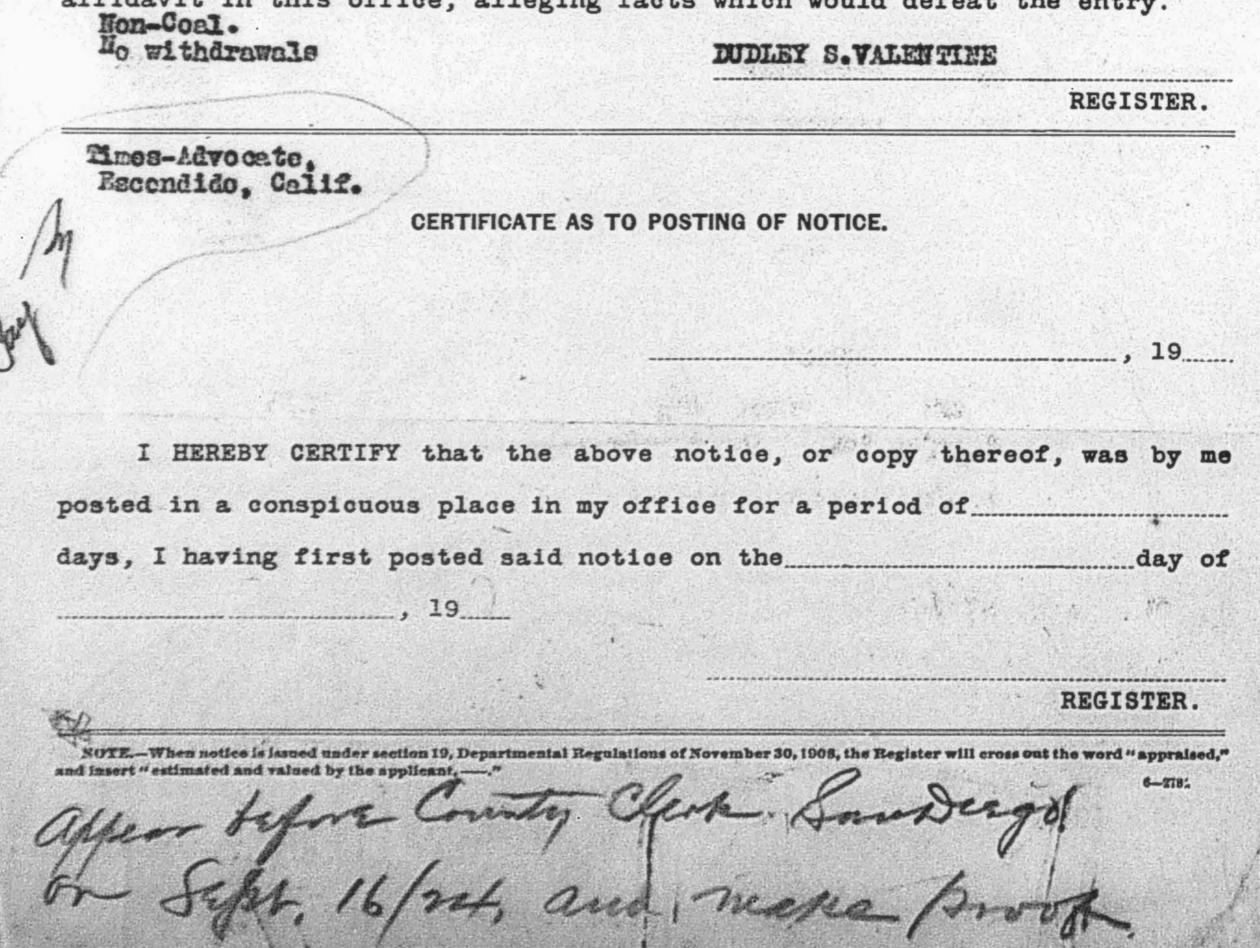
U. S. LAND OFFICE at Los Angeles , Calif.

July 3, 1984. , 20

035887

NOTICE is hereby given that	enjamin Harrison Taylor
whose post-office address is	Ste, Son Diego, Calife,
did, on the 15th day of	May, 1923,, file in this
	on, No. 035887 , to purchase the , Section 18 ,
and the Exampler thereon, under the prov acts amendatory, known as the "Timber be fixed by appraisement, and that, p store	S.B. Meridian, visions of the act of June 3, 1878, and and Stone Law," at such value as might oursuant to such application, the land d, One Handred Dollars
Stong	(See note below.)
and the land \$40.00 ; that sai	d applicant will offer final proof in
support of his application and sworn	statement on the 16th day of
September, 1924, before Con	nty Clerk of San Diego County, at
, at	

Any person is at liberty to protest this purchase before entry, or initiate a contest at any time before patent issues, by filing a corroborated affidavit in this office, alleging facts which would defeat the entry.



APPLICATION TO PURCHASE LIEU LANDS Unsuitable for Cultivation

Los Angeles Land District STATE OF CALIFORNIA

County of San Diego

TO THE STATE SURVEYOR-GENERAL, SACRAMENTO:

I. ED FLETCHER , of San Diego County

do hereby apply to purchase the land hereinafter described, and in support of my application I do solemnly swear that I am a native born (<u>Massachueetts</u>), a citizen of the United States, a resident of this State, of lawful age. That I desire to purchase from the State of California under provisions of title eight of the Political Code, the following descrived land in San Diego Gounty, to wit:

> NWINEI Section 23, Township 11 South Range 2 East, S. B. M.

That I desire to purchase the same for my own use and benefit, and for the use or benefit of no other person or persons whomsoever, and that I have made no contract or agreement to sell the same.

That said land is not suitable for cultivation; that I have not entered any portion of any lands mentioned in section three thousand four hundred and ninety-four of the Political Code (to wit, the unsold portion of the five hundred thousand acres granted to the State for school purposes, the sixteenth and thirty-sixth sections and the lands selected in lieu thereof) which, together with that now sought to be purchased, exceeds 640 acres.

ED FLETCHER

Subscribed and swortn to before me this 17th day of June, 1924

Lou B. Mathews Notary Public

DEPARTMENT OF THE INTERIOR

United States Land Office Los Angeles, Calif

Serial No. 035887 Receipt No. 2690024 2742935

CERTIFICATE

Timber and Stone Act

October 1st, 1924

It is hereby certified that, in pursuance of law, BENJAMIN HARRISON TAYLOR

Residing at 3174 B St., ^San Diego, in San Diego County, State of California, on this day purchased of the Register of this Office the NE2NW2, Sec. 18, Twp. 13 S., Range 2 W., B.B.M. California, containing 40 acres, at the rate of \$2.00 per acre, amounting to One Hundred Dollars and No Cents, for which the said BENJAMIN HARRISON TAYLOR has made payment in full as required by law.

NOW THEREFORE, BE IT KNOWN THAT, on presentation of this Certificate to the COMMISSIONER OF THE GENERAL LAND OFFICE, the said Benjain Harrison Taylor shall be entitled to receive a Patent for the lot above described if all then be found regular.

DUDLEY S. VALENTINE

NOTE. A duplicate of this Certificate is issued to the claimant as notice of the allowance of the entry by the Register and Receiver The original is forwarded to the Ceneral Land Office, with the entry papers, for approval by the Commissioner of the General Land Office and issuance of patent.

The duplicate copy forwarded to the claimant should be held until notice of issuance of patent is received.

sent to Register 876/15-

In all correspondence concerning the entry in connection with which this Certifidate issued, refer to the NAME OF THE LAND OFFICE and the SERIAL NUMBER Notes hereon. AGARESS ONLY THE COMMISSIONER OF THE GENERAL LAND OFFICE


DEPARTMENT OF THE INTERIOR

GENERAL LAND OFFICE

WASHINGTON January 5, 1925.

IN REPLY PLEASE REFER TO

- Los Angeles 035867"F"CBB



Election required.

Register and Receiver.

Los Angeles. California.

Gentlemen:

February 7, 1923, Benjamin Harrison Taylor filed timber and stone opplication for the NET NWZ, Sec. 18, T. 13 S., R. 2 W., S. B. M., upon which final certificate was issued October 1, 1924.

The records of this office show that said tract was withdrawn and included in Power Project No.395 (transmission line), approved August 23, 1923, under the act of June 19, 1920, date of priority February 27, 1923.

You will notify the entrying that he is silowed 30 days from receipt of notice hereof within which to file an election to take said NET NWT reserving to the United States, its permittees or licensees, the wight to enter upon, take and use any or all of said tract CARES ONLY THE COMMISSIONER OF THE GENERAL LAND OFFICE

DEPARTMENT OF THE INTERIOR

GENERAL LAND OFFICE

. WASHINGTON JAMBETY

1925.

IN REPLY PLEASE REFER TO

Tos Angeles 035887"F"CBB

Election required.

Register and Reseiver,

Los Angeles, Californis.

Gentlemen:

February 7, 1923, Benjamin Harrison Taylor filed timber and stone opplication for the NEL NWL. Sec. 18, T. 13 S., R. 2 W., S. B. M., upon which final certificate was issued October 1, 1924.

The records of this office show that said tract was withdrawn and included in Power Project No.395 (Transmission line), approved August 23, 1923, under the not of June 19, 1920, date of priority February 27, 1923.

You will notify the entry that he is atlowed 30 days from receipt of notice hereof within which to file an election to take said MR2 NW2 reserving to the United States, its permittees or licensees, the vight to enter upon, take and use any or all of said tract

and the second of the second o

Los Angeles 035887"F"CBB

lying within 50 feet of the center line of the transmission line right of way of the San Diego Consolidated Gas and Electrico Company for power purposes in accordance with the terms and conditions of Sec.24 of the Federal water power ist and in default thereof or appeal herefrom said entry and final certificate predicated thereon, hereby held for cancellation, will be finally campeled, without further notice.

A copy of said Sec. 24, together with a copy of this letter, is enclosed herewith for service upon entryman.

> In due time report, with evidence of corvice. Very respectfully,

> > gommissioner.

Los Angeles 035887"F"CBB

lying within 50 foot of the center line of the treas-

mission line right of way of the San Diego Consolidated Gas and Electrico Company for power purposes in excordance with the terms and conditions of Sec. 24 of She Pederal water power set and in default thereof or appeal herefrom said entry and final certificate predicated thereon, hereby held for cancellation, will, be fimally canceled, without further notice.

A copy of said Sec. 24, together with a copy of this letter, is enclosed herewith for sprvice upon entryman.

In due time report, with evidence of corvice.

Very respectfully.

Section 24 of the Act June 10, 1920, entitled, "An Act To create a Federal Power Commission; to provide for the improvement of navigation; the development of water power; the use of the public lands in relation therato, and to repeal section 18 of the River and Harbor Appropriation Act, approved August 8, 1917, and for other purposes."

Provides, That any lands of the United States included in any proposed project under the provisions of this Act shall from the date of filing of application therefor be reserved from entry, location, or other disposal under the laws of the United States until otherwise directed by the dommission or by Congress: Notice that such application has been made, together with the date of filing thereof and a description of the lands of the United States affected thereby, shall be filed in the local land office for the district in which such lands are located. Whenever the commission shall determine that the value of any lands of the United States so applied for, or heretofore or hereafter reserved or classified as power sites, will not be injured or destroyed for the purposes of power development by location, entry, or selection under the public-land laws, the Secretary of the Interior, upon notice of such determination, shall declare such lands open to location, entry, or selection, subject to and with a reservation of the right of the United States or its permittees or licensees to enter upon, occupy, and use any part or all of said lands necessary, in the judgment of the commission, for the purposes of this Act, which right shall be expressly reserved in every patent issued for such lands; and no claim or right to compensation shall accrue from the occupation or use of any of said lands for said purposes. The United States or any licensee for any such lands hereunder may enter thereupon for the purposes of this Act, upon payment of any damages to crops, buildings, or other improvements caused thereby to the owner thereof, or upon giving a good and sufficient bond to the United States for the use and benefit of the owner to secure the payment of such damages as may be determined and fixed in an action brought upon the bond in a court of competent jurisdiction, said bond to be in the form prescribed by the commission: PROVIDED, That locations, entries, selections, or filings heretofore made for lands reserved as water-power sites or in connection with water-power development or electrical transmission may proceed to approval or patent under and subject to the limitations and conditions in this section contained.

(2246)

DEPARTMENT	OF	THE	INTERIO	R
UNITED STA	TES	LAND	OFFICE	

4-485

Los	Angeles, Cal.
	Jan. 12,1925.
	(Date.)

Benjamin H. Taylor, 3174 "B" St., San Diego, Cal.

AMS

Serial 035887

This office is in receipt from the Commissioner of the General Land Office of a decision involving the entry or application whose serial number is noted above.

Thirty days from notice are allowed within which to comply with the requirements of the Commissioner, or to appeal therefrom to the Secretary of the Interior; and upon your failure to take action within the time specified the case will be reported for appropriate action. Any showing in response to said decision must be filed in this office, and should refer to the serial number above noted.

The Commissioner's decision, copy of which is inclosed, required you to file an election to take NEINWI Sec. 18.T. 13 S. R. 2 W., S.B.M., subject to the right of way of the San Diego Consolidated Gas and Electric Company (see form inclosed).

Very respectfully,

0-074

O. Jalentin Register. Receiver.

3174 B Street, San Diego, California. January 21, 1925.

Serial 035887

United States Land Office, Los Angeles, California.

Gentlemon:

Answering your letter of January 12th, enclosed find Election signed by me and acknowledged by a Notary, in accordance with your request and which I trust clears the way for final certificate being issued me.

Yours very truly,

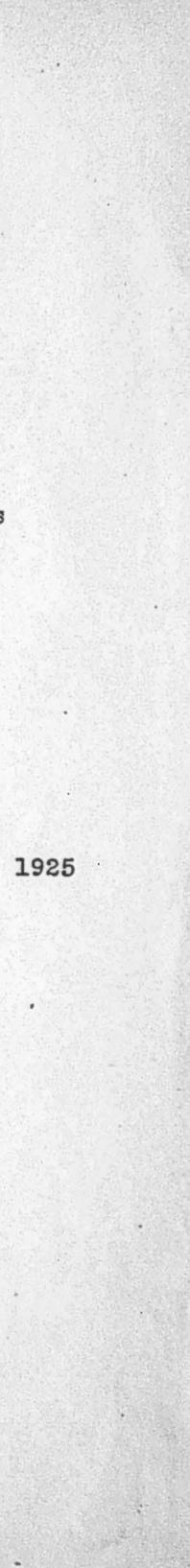
Election under Secl 24 of Federal Water Power Act.

I, Benjamin H. Taylor who made T & S entry No. 035887 on Feb. 7, 1923, for the following lands: hereby elect to take the following tmacts NE¹/₂ NW¹/₄ Sec. 18, T. 13 S. R. 2 W., S.B.M. reserving to the United States, its permittees or licensees the right to enter upon, take and use any or all of ±± said lands lying within 50 feet of the center line of the transmission line right of way of the San Diego Consolidated Gas & Electric Co. for power purposes, in accordance with the terms and conditions of Sec. 24 of the Federal Water Power Act.

BENJAMIN H. TAYLOR Subscribed and sworn to before me this 20th day of Jan. 1925 LOU B. MATHEWS

Witnesses:

Milton S. Jackson 833 - 17th St., San Diego, Cal. Ed Fletcher, Jr. 3084 - B Street, " "



4-265

DEPARTMENT OF THE INTERIOR UNITED STATES LAND OFFICE LOS Angeles. Cal.

(Place.)

July 28, 1925

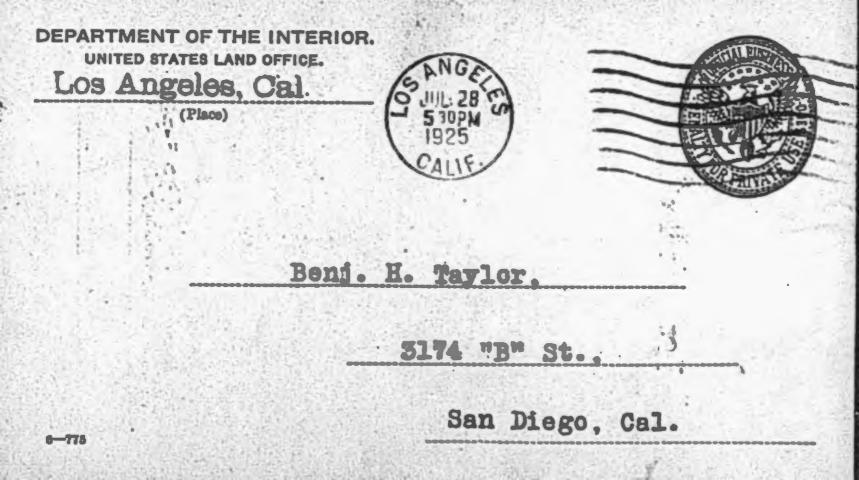
Patent for <u>desert land</u> Entry No. <u>035887</u>, is in this Office, and will be delivered to you upon surrender of the Register's Duplicate Certificate.

Where the Register's Certificate is lost, separate affidavit must be made for the tract embraced in each entry by the present bona fide owner of the land, accounting for the loss of the Certificate, and also showing ownership of the tracts, or a portion thereof, embraced in the patent, and that the affidavit is made for the purpose of obtaining the patent.

0-775

Register.

Receiver.



3174 B Street, San Diego, Calif. Aug. 6th, 1925.

Mr. Louis Vandenhook, Register, U. S. Land Office, Los Angeles, California.

Entry No. 035887

Dear Sir:

Replying to your postal notice of July 28th, enclosed herewith find Duplicate Register's Certificate covering the N. E. 1 of the N. W. 1 of Section 18, Township 15 S., Range 2 W., S. B. M., San Diego County, California. Please deliver to me Patent oovering this land.

Yours very truly,

Ed Fletcher Papers

1870-1955

MSS.81

Box: 63 Folder: 14

Business Records - Land Companies - Volcan Land and Water Company - Stone and Timber Act Applications and Mining - Application filed by B.H. Taylor



Copyright: UC Regents

Use: This work is available from the UC San Diego Libraries. This digital copy of the work is intended to support research, teaching, and private study.

Constraints: This work is protected by the U.S. Copyright Law (Title 17, U.S.C.). Use of this work beyond that allowed by "fair use" requires written permission of the UC Regents. Permission may be obtained from the UC SanDiego Libraries department having custody of the work (http://libraries.ucsd.edu/collections/mscl/). Responsibility for obtaining permissions and any use and distribution of this work rests exclusively with the user and not the UC San Diego Libraries.