Report and Index of

Underway Marine Geophysical Data

REVELLE TEST TRIP

LEG 3

(REVT03RR)

R/V ROGER REVELLE

(Issued December 1996)

Ports:

San Diego, California (18 November 1996)

to

San Diego, California (20 November 1996)

Chief Scientist:

Christian deMoustier - Scripps Institution of Oceanography

Resident Marine Technician -Robert Wilson Computer Technician - Ron Moe

No SeaBeam/UW Processor on board

Post-Cruise Processing and Report Preparation by the Geological Data Center, Scripps Institution of Oceanography La Jolla, California 92093-0223

Data Collection and Processing Funded by NSF OCE94-00707

NOTE: This is an index of underway geophysical data edited and processed after the completion of the cruise leg and is intended primarily for informal use within the institution. This document is not to be reproduced or distributed outside Scripps without prior approval of the chief scientist or the Geological Data Center, Scripps Institution of Oceanography, La Jolla, California 92093-0223

GDC CRUISE I.D.# 271

REPORT AND INDEX OF NAVIGATION AND UNDERWAY GEOPHYSICAL DATA

Processed by the Geological Data Center Scripps Institution of Oceanography

Contents:

Index Chart - gives track of cruise leg, dates, ports, and mileage of each type of data collected.

Track Charts - annotated with dates and hour ticks.

Profiles - depth, magnetic and gravity free air anomaly vs. distance. (Sections of track with seismic reflection data have a wide black line along the bottom of the profile.)

Sample Index - list of begin/end times and positions of all underway records as well as samples and measurements from other disciplines if collected on the cruise leg.

NOTE: One or more of the underway data types may not be collected on a given cruise leg.

For information on the availability and reproduction costs of data in the following forms, contact S.M. Smith, Curator, Geological Data Center, Scripps Institution of Oceanography, La Jolla, California 92093-0223.

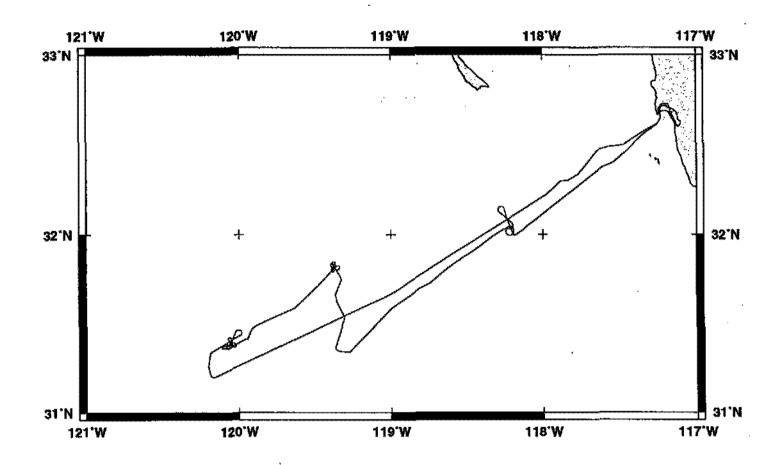
Phone: (619)534-2752, FAX: (619)534-6500, Internet email: ssmith@ucsd.edu

- 1. Files on Exabyte or DAT:
 - a) Separate time series ASCII files of navigation, single beam depth, gravity and magnetics.
 - These same data in a merged ASCII file in the MGD77 Exchange Format.
 - c) SeaBeam depth data (binary, Sun byte order) in SIO Swath Bathymetry Format. (*)
 - d) SeaBeam Sidescan data. (*)
- 2. Microfilm (35 mm flowfilm) or hard copies of:
 - a) Underway watch log book
 - b) SeaBeam vertical beam profile/Sidescan records.
 - c) Echosounder records 3.5 kHz frequency.
 - d) Magnetometer records.
 - e) Seismic reflection profiler records.
- Navigation listing with times and positions of fixes and course and speed changes.

4. Plots:

- a) Copies of archived track plots.
- b) Copies of archived SeaBeam contour plots.
- c) Custom plots in Mercator projection:
 - 1) Track plots.
 - 2) SeaBeam depth contour plots.
 - 3) Depth, magnetic or gravity values printed or profiled along track.
- (*) R/V Revelle Seabeam 2100 data available in SB2100 vendor format only, as of October 1996

rev10/96



REVELLE TEST TRIP LEG 3

CHIEF SCIENTIST: Christian deMoustier, SIO

PORTS: San Diego - San Diego, Calif.

DATES: 18 - 20 November 1996

SHIP: R/V Roger Revelle

TOTAL MILEAGE OF UNDERWAY DATA COLLECTED

Cruise - 499 miles

Magnetics - 100 miles

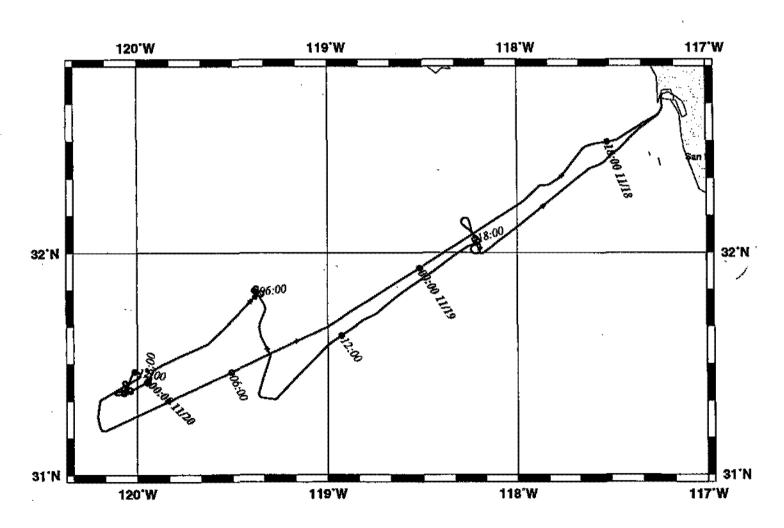
Bathymetry - 409 miles

Seismic Reflection - none collected

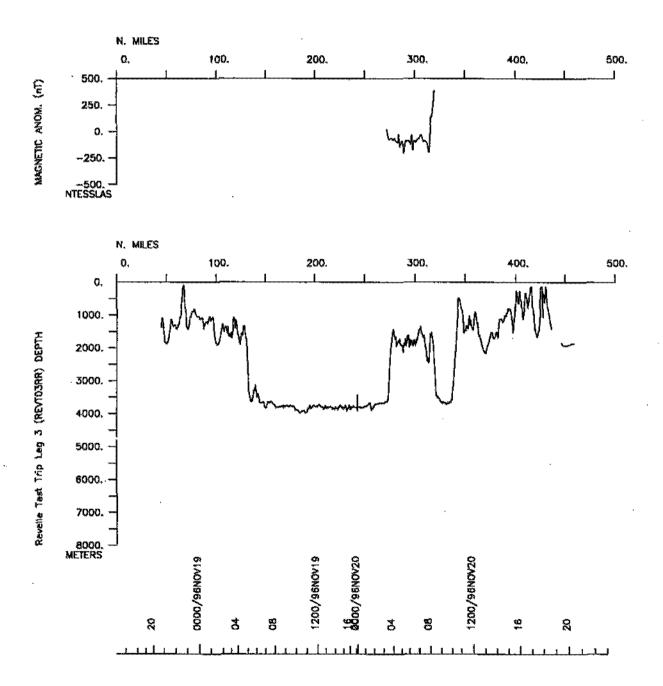
Sea Beam - 409 miles

Gravity - none collected

REVT03RR Track



CMT Dec 2 16:12 :San Diego to San Diego, 18-20 November 1996:



S.I.O. SAMPLE INDEX

REVELLE TEST TRIP

LEG 3 R/V Roger Revelle

(REVT03RR)

(Issued Decemberr 1996)

PORTS:

San Diego, California (18 November 1996) to San Diego, California (20 November 1996)

Chief Scientist:

Christian deMoustier - Scripps Institution of Oceanography

The Sample Index is a first level interdisciplinary listing of time, position, sample identification and disposition of all samples, records and measurements collected on this cruise leg. The index data are encoded at sea by the resident marine technician and processed on shore by the S.I.O. Geological Data Center shortly after the completion of the cruise leg.

Positions are interpolated on the basis of sample time by comparison to a single, edited navigation file. Samples beginning at one time and position and ending at another are entered on two consecutive lines. Disposition and sample type are represented by three and four character codes to permit future computer searches on these parameters. (Listings defining these cods are available from the Geological Data Center.)

GDC CRUISE I.D.# 271

```
#*** Ports ***
               LGPT B San Diego, California 32-43.00N 117-11.00W f REVT03RR LGPT E San Diego, California 32-43.00N 117-11.00W f REVT03RR
1600 181196
2359 201196
**** Personnel ***
       ********NAME******* *****TITLE***** *****AFFILIATION*** **CRID**
PECS MPL deMoustier, Christian Chief Scientist Scripps Institution REVT03RR
PECT SCG Moe, Ronald
                                      Computer tech Scripps Institution REVT03RR
PESP GDC Smith, Stuart M. SeaBeam processor Scripps Institution REVT03RR PEAT SGG Mogk, Seth SeaBeam processor Scripps Institution REVT03RR Scripps Institution REVT03RR
                                     Air gun tech
Representative United States Navy REVT03RR
Representative ODEC-Bathy2000 REVT03RR
Representative Halter Marine REVT03RR
PESP USN Barnes, J.
PESP SIX Budz, F.
PESP SIX
            Camp, R.
PESP MPL Fisher, I. Scientist Scripps Institution REVT03RR PESP MPL Lonsdale, Peter Scientist Scripps Institution REVT03RR PESP NMF Petersen, Edwin Coord. ship const Scripps Institution REVT03RR
PESP SIX Rolland, D.
PEST SIO Skinner, K.
PESP SIX Sweeney, K.
                                      Representative JJMA REVT03RR
Grad. student Scripps Institution REVT03RR
Representative ODEC-Bathy2000 REVT03RR
            Skinner, K.

Sweeney, K.

Tent-Manclus, J.

Mike

Grad. student

Grad. student
PEST SIO
                                                               Scripps Institution REVT03RR
            Tryon, Mike
                                                               Scripps Institution REVT03RR
PEST SIO
                                       Representative
PESP SIX White, J.
                                                               Halter Marine
                                                                                        REVT03RR
PESP SIX white, U.
PESP SIX Althouse, April Volunteer
PESP SIX Sullivan. D. Technician
Technician
                                                               Non-Scripps Employee REVT03RR
                                                               Non-Scripps Employee REVT03RR
                                                              Scripps Institution REVT03RR
PESP MARF Carr, Carl
                                        Technician
#*** NOTES ***
#An 'X' in the (B)egin/(E)nd column following the sample code indicates no
#sample or data recovered. A 'C' indicates continuation of data collection
#from before the beginning or after the end of a particular leg. (Moored
#bottom instruments, for example.) The number appearing in the columns
#between the sample identifier and the disposition code, for many sample
*entries. is the water depth in corrected meters.
                                                                                       p CRUISE
                 SAMP B SAMPLE
#GMT DDMMYY
                                                      DISP
                                                   CODE LATITUDE LONGITUDE C LEG-SHIP
#TIME DATE TZ CODE E IDENTIFIER
#*** Underway Data Curator - S. M. Smith ext. 42752 ***
#*** Log Books ***
0228 191196 0 LBUW B Underway log books GDC 31-40.01N 118-59.99W g REVT03RR
2355 201196 0 LEUW E Underway log books GDC 32-42.40N 117-14.18W g REVT03RR
**** Sea Beam Records (vertical beam and side scan) ***
2038 181196 0 MBSR B v.beam&sscan r-01 GDC 32-18.02N 117-51.97W g REVT03RR 0210 201196 0 MBSR E v.beam&sscan r-01 GDC 31-34.70N 119-39.70W g REVT03RR
 #*** Echo Sounder Records ***
2113 181196 0 DPR3 B 3.5KHZ r-01
                                                      GDC
                                                             32-13.72N 117-58.20W g REVT03RR
                                                      GDC 31-41.63N 118-56.86W g REVT03RR
0212 191196 0 DPR3 E 3.5KHZ r-01
1548 191196 0 DPR3 B 3.5KHZ r-02
                                                     GDC 31-21.83N 120-05.19W g REVT03RR
2340 201196 0 DPR3 E 3.5KHZ r-02
                                                      GDC 32-42.12N 117-14.02W g REVT03RR
```