NATIONAL ARCHIVES & PUBLIC RECONO. SERVICES
OF PAPUA NEW GGIREN

# PATROL REPORTS

DISTRICT: MOROBE

STATION: Morobe

VOLUME No: 18

ACCESSION No: 496.

1968 - 1969

ISBN: 9980 - 910 - 4- - 5

Filmed by/for the National Archives of Papua New Guinea, PORT MONEOBY - 194

Sole Customan: National Archives of Papua New Guinea.

# Papua New Guinea Patrol Reports

Digitized version made available by



**Copyright:** Government of Papua New Guinea. This digital version made under a license granted by the National Archives and Public Records Services of Papua New Guinea.

**Use:** This digital copy of the work is intended to support research, teaching, and private study.

**Constraints:** This work is protected by the U.S. Copyright Law (Title 17, U.S.C.) and the laws of Papua New Guinea. Use of this work beyond that allowed by "fair use" requires written permission of the National Archives of Papua New Guinea. Responsibility for obtaining permissions and any use and distribution of this work rests exclusively with the user and not the UC San Diego Library.

**Note on digitized version:** A microfiche copy of these reports is held at the University of California, San Diego (Mandeville Special Collections Library, MSS 0215). The digitized version presented here reflects the quality and contents of the microfiche. Problems which have been identified include misfiled reports, out-of-order pages, illegible text; these problems have been rectified whenever possible. The original reports are in the National Archives of Papua New Guinea (Accession no. 496).

### [MOROBE AN GARAINA]

#### IONAL ARCHIVES OF P.N.G. - WA ANI.

		PATROL REPORT O	F: MOROBE, MOROBE AC	C. No	: 496.	
		Volume No:	22. 1968/69 Number of Report	s: 4.		
PERORT No:	FOLIO	OFFICER CONDUCTING PATROL	AREA PATROLLED	MAPS,	PERIOD OF PATROL	FICH No:
1 1 04 1968/69	1-13	W.H. WARREN P.O.	MOROBE COUNCIL AKEA, LOWER WARIA.	MAP	4.12.68 - 21.12 68	
2 2 or 1968/69	1-13	W.H. WARREN P.O	LOWBE LYTHEIA & THE AMPLIA WARLA .	140000	62.69 - 10.2.69	
3 3 04 1968/69	1-21	W.H. WARREN F.O	MORROGE NORTH COURST CENSUS DIC		8.3.69 - 24.3.69	
4 4 04 1968/69	1-22	W.H. WARREN P.C	LOWER WHILLA & MORBE SOUTH CHAST		12.5.69 - 10.6.69	
[GARAINA]						
]10x 1968/69	1-20	R.K. NICKND	GARAINE COMPET AREA, MIDDLE WARIA	MAP	26.8.68 - 28.11.68	
204/968/69	1-14	J.B. BRADBURY	MIDDLE WARIA TUBU, OND, UPPER WARIA OF		T	
		- A				
].					,	
		7 1 1 1				1
]						200
	69					-

[Original reports filed with Morobe 1968/69]

PATROL REPORT OF: GARAINA ACC. NO: 496
WOL, NO: 34: 1968/69 NUMBERS OF REPORTS: 2.

REPORT NO.	FOLIO	OFFICER CONDUCTING PATROL	AREA PATROLLED	MAPS/ PHOTOS	PERIOD OF PATROL	FICHE NO
1]1- 68/69	1-20	NILAND .R.K. P.O.	GARAINA COUNCIL AREA	MAP	26.8.68 - 28.11.68	
2]2-68/69	1-14	BRADBURY J. HDO	MIDDLE WARIA, BUBU, ONO	"	10.4.69 - 1.5.69.	
		The second secon				
		The state of the s	100	X		
4-1						
-			-	1./	THE RESERVE OF THE PROPERTY OF	
	-			1/		
5			-	1		-
				1		
<b>冷</b>	77					
AXXX T	-	-	-			•
3-14		The second secon				
	-					
2//-				-		
1						
1						
7/-		. 3				
1				-		
]				-		
7.			1			
18						
					)	
			A STATE OF THE STA			
=-	34					

# MOROBE DISTRICT PATROL REPORTS

# 1968-1969

# MOROBE & GARAINA

Report ne.	Officer conducting Patrol	Area patrolled
1-68-69	W.H. Warren	Morobe council area, lever Waria, Morobe S. coast & H. coast
2-68-69	W.H. Warren	Lower Waria & the Papuan Waria
3-68-69	W.H. Warren	Morobe N. coast C.D.
4-68-69	W.H. Warren	Lover Waria & Morobe S.
GARAINA		
1-68-69	R.K. Niland	Garaina Council area, Middle Waria, Bubu, Upper Waria & Ono C.D.
2-68-69	J. Bradbury	Widdle Waria, Bubu, One, Upper Waria C.D.



TERRITORY OF PAPUA AND NEW GUINEA

# PATROL REPORT

District of MOROPYE Report No. 1 - 68/69
Patrol Conducted by W. H. WARREN (Patrol Officer)
Patrolled MOROTA COUNCIL AREA - LOWER WARIA MORE Patrol Accompanied by European  Notes V. TERE (Council Clerk)  Duration—From. 4/11/19 55. to. 21/1/2/19 68
Number of Div.  Did Medical Assistant Accordany?  Last Patrol to Area by—District Services
Director of District Administration, PORT MORESBY.
Forwarded, please.
/ /19 District Commissioner
Amount Paid for War Damage Compensation \$
Amount paid from P.E.D.P. Trust Fund

TERRITOR WORK OF A SAME NEW OUTS Department of Didnet Administration No cube. Markeda War of he terriot administration. Top the plant of the property The The Service of the Control of th brance aloss orobe District. THE STREET, STREET

TERRITORY OF PAPUA AND NEW GUINEA Department of District Administration 1 67-2-7/171 Morobe District, 11th February, 1969 The Director, Department of District Administration, KONEDOBU a Late 2 of Characters of the day HOROBE P/R NO. 1/68/S9 . W.H. WARREN, P.O. DECEMBER A CORON OF SECURE LANCE OF COLUMN SECURE AND A COLUMN SEC I stiach in duplicate the above report of patrol undertaken to complete the Morobe Council Elections. The Assistant District Commissioner, a Sanderson comments adequately on the report. Ine latrol was completed on the 21st December 1968 and six weeks have clarped between this date and the date of receipt of the report; the patioling officer will be requested to explain the delay. The primary objective of the patrol was satisfactorily achieved and the activities of the newly elected councillors will be observed closely 6 Company of the Comp (B. BUNTING)

a District Commissioner

and the state of t a have considered the dispersion by home income detailed Depres tile tre money liveriness a seblectes The year antist planer.

(19)

Sub-District Office,

P.O. Box 878,

3rd February, 1969.

The District Commissioner, Horobe Bintrict, A.A.

THE SERVICE OF STATE OF STATE OF SHORE OF THE

Subjects Monobe Setzel Report 1-60/69. Louce Words Horobe South Court and Monobe Forth Court Courts Divisions.

L. Plouse fint attached 3 copies of the shore report tagether with claim for Compine Allewater.

The main object of the parties, the contact of the

The political elimities is normal and required to coronate the constant development of the constant for the constant in the constant in the constant in the constant in the development of the constant in the development in the constant of the limited - large road. Communications will also be injuried when the process discussed with the process discussed with the constant in the large road.

their protect words insultationary is may be necessary to exemt the counting of a labor data. As there were sense that the counting of a labor data. As there were so many Councillance clocked without provides days is made I succeed a phore induction of area would be of the county to a

5. I have called the Parmen to give more details requesting his delements on the calcula control, parcola

6. Generally the report disclosus a entrainstance situation, and, indicates that she Herman is working

For your setton, please.

Operators District Condensations



# TERRITORY OF THE A AND NEW GUIN

1

Telepjan Telepjan

67-2-2

If calling sub-far-

WES

Dept.or District Administration, Patrol Post, MORORK, Morobe District.

The Academic District Condesioner, Sub-District Office, Laborated Office,

Report Number

Sob-District.

Camponi, Army

Potrol Condition by a

1996 132 ed.

Personnel secondarying

Theread's are

Total population of area.
Willege Dimilation register not attached.

Objects of the petrol.

MOROBE, No. 1 68/69.

LAE

MOROES CONNETT

ATROL OFFICER

FOUND VARIATION OF THE PROPERTY OF THE PROPERT

V.TORE (Gammail Clerk) Const. SCHANA Const. 1/e ROD

> 4/12/65 to 21/12/68 18 days.

6241

PERCENTIONS CONTENTION

1

#### PATROL DIARY

## Ath December, 1968.

6.10am.left Merobe by MV.Blanche and arrived Bis at 8.30am. Waited all day for the Gugumi people to arrived but no one came. Heard put complaint about the people refusing malavia patrols to array their houses. Camped at Ela Villago.

Mence will broken

#### 5th December 1968.

Held Jouncil elections for the Ris-Jugues Ward and RATEA/TAUER bleated Affect the elections moved on to Waws village where came ware changed and proceeded onto Bou village Held alections at Bau for the Bau-Tuwashume Ward and MANUA/DATEA of Ward electrons

#### Sti December, 1

for Relo-Weinsedune Word and Walksedung, carried out election Relo and then onto Dona village. Camped at Dona.

dented out older Courted out elections at Dona and BEXI/PURO elected Dona-Zaka-Dona DASF Ward. Camped at Dona.

# 8th December, 1968.

amdey. In the afternoon moved onto Zare village and named.

# 3th December, 1968.

Carried out elections for Ainse Ward and SIGI/SAISAWA sle Sarried out elections for fare Ward and SEREGI/GUSUMA ele Moved on to Siu and camped.

#### Oth Dear how 1968.

Carried out elections at Siu for the Siu Fird and Topo/RUA elected. After the elections moved an to Popel and extrict out elections for the Pema Ward.AGRI/ARUAN elected. Carried elections for the Popel-Gomena Ward and DUNA/SOWARA elected.

# 1th December, 1968.

Pleated down the Waria River by camee and airtived Sapa to carry of discrimes. He one commented after the whole aftermeens liting so returned to the station Told the people that tasir elections to be held tomorrow.

## 2th December, 1968

Beturned to Sape for elections and 2021/DITI elected . Waturn to the station.

## L. December, 1968.

Lections for the Morebe-Mou-Eware Ward and PUPOKA/GAURA elected

# 14th December, 1968.

Saturday - on the station.

# 15th December, 1968.

unday - on the station.

16th December, 1968. Went to Besadi by camee and carried out elections, ALE/ANIO re-elected. Proceeded on to Geri and camped. 17th December, 1968. Carried unit elections for the Gord-Wardzeith Turu and B. Prist cleated. Ac. of care Wardzeits and held elections for the Kobin-Amos Words SANDARFEIA was elected afferried on to Majora by Dames Hold alterions At Mair a for the Maisks Ward and HEVA/SAMANA The elected Carried elections for the Hips-lines Ward and HEVA/SAMANA THE elected Carried Moved with Triess of crape he to rain Camped Pairwas.

1701 Ditumber 168.

1701 Ditumber 168.

1701 Ditumber 168.

1701 Ditumber 168.

1701 Ditumber 168. 2001 Depender, 1968. avid onto Tui. Elections held in the alternoon and Andel Lected. Comped at Kui. ter December, 1968. tained to Sirema by sance and got the Sirema small bont IND OF DIARY 24. P. 2010210 No. of the Control of the star of a fact that the best of the

#### SITUATION REPORT



#### INTRODUCTION

The patrol was conducted through the Lewer Waria Morebe South Coast and the Merebe North Coast Census Divisions for the pursess of carrying out the Merebe Council Elections. It was carried out as one patrol.

The Merobe North Coast Censys Division is situated on the seast commencing from buse Village to the village of Mou. The division as made up of fifteen villages and they are: MOU. BOSANI-(Digitu & Eospaira combined), GORI, WARIZEIRA, AMOA, KOBIO, NALIMA, PAIEWA, SIPOHA, KUI, BUSO, EIPA, ZINABA, ANA and POSEI. Only ANA, POSEI, EDA and EINABA are inland, the rest are easily excessible by ship, GORI, Warizeira, Paizwa, Barona and KUI are situated in excellent harbours.

The Lower Waris Marobs South Coast Consus Division numbers from GUNUMI up the coast as itr as EVARE. Inland it aprends up the Varia Fiver as far as FIMA. This division is made up of sixteen villages, and they are guller. No. NOWY, BAU, AUNO, WALKSODUNA, SAPALETARE, KORO, DONA, AINSE, ZARE, SIU, POPUL GUNUMA and PRMA. All the villages on the lower Waris are situated on the banks of the giver

It was generally noted that all the vi lages on the coast have an easy life spending their time fishing or in their gartens or on small corporat plots. Others spend their time visiting the tawn of Tac. The villages on the Wartz are a little more hard working majority of the produce of each emps such as harded along and depra come from this area. The Dria Society which its headquarters at Dona buys all the produce then sends it into lace

No dissative faction was felt by the pasple taward their Commonly They are natisfied with what the Council has done for them so far.

In the whole area the people are very reluctant to do may work for the Administration or the Missier without acking for payment even though they can see plainly that the particular jet they will do is only to benifit themselves and not the Minimistration or Lutheran Missien.

sevental many many momental by

#### (a) ROWINGALL

toward their Council is good and no complaints were raised about toward their council is good and no complaints were raised about to the raily complaints were that some councillary were rail making regular visits to the other villages in his Ward.

while excepts out the Local Government Council elections the people of Gomera village wanted to jots with Fema as one Ward and not with Popoi. The same happened at Wabizeira, they wanted to go with impa and Kobie as one Ward and hot with Gori. It both cases the reasons given by these groups was that they wanted to be with their own pacple and not with others. This problem was solved after the officer explained about the distances involved between the villages and also explaining clearly that they all belonged to the same Local Government Council and that they all have to work together to improve their Council and their country.

Local Gowernment Councillors in the area are doing their work as much as it is expected of them. It is only the people themselves who wake work difficult by disabeying Council Rules or neglecting to take part in holping the community (village). The 'Bigman' of the villages were found to be the Councillor himself or

the Council Committeeman. Old men and women seem to have very little may in making decisions for work in the villages.

The purpose of the patrol was to hold Council elections for a total of twenty Wards. The Polling Places were as follows:

deers were spins to be 1822

specific two to the term of the second

ELA	5/12/68
BAU	5/12/68
WALKSODUNA	5/12/68
DOFA	7/12/58
AINSE	9/12/58
SARE	9/12/68
SIU ()	10/12/68
PGPOI	10/12/68
SAPA	12/12/68
MOROES	13/12/68
BOSADI	16/12/68
WARTEETRA ()	17/12/68 17/12/68 15/12/68
SIFOMA -	19/12/68 20/12/68

The parocas elected together with the Wards are fellows: Kaite Taute-EIA GUGUMI, Manua/Daima-BAU AUNO WEW); Valendau/Forei-KOBO WAINSODUNS, Peka/Puro-DONA ZAKA DONA DASF., Stri/Sais va-AINSE, Zeregi/Suguma-KARE, Topo/Hus-SIU, Duna/Sykare, 1/201 GOHEMA, Agel/Iruan-PEMA, Buza/Diti-SIVA, Popoka/Gaura-MORDER MOU SMARE, Amo/Amio-BOSADI, Fam/Tega-GORI WABIZEINA, Sam/Maneta-AMOA COBIC, Bewa/Samana-MAIAMA, D. Hoema/Tsaiwa-Paikwa, Pegatega/Gesara-Si Rosand Arabu/Mangeo-KUI PUSO KUI SPI.

There were a total of 1,292 live votes after the epunting Many viters were absent and therefore were unable to east their votes. These were either permanent or temporal absent Others were absent just because they didnot can't to atten, the elections. These were fishing or attending singuings in other Wards. These non-attendants didnot werry who became the Councilles.

Women didnot reminete to become candidates. They see a Counciller's job as one for the men only nevertheless they worm always willing to cast their vote. It some instances the votes the females casted decided as to which candidate won.

No scruitingers were nominated by the candidates.

The degree of assistance needed in recording elevier's votes was great. All these had to be assisted by the officer. Only a few marked their own ballet papers with their second and third preferences, the rest requested their first preference only.

All voters fully understoodwhat we happening because of their experience with previous elections.

#### (b) ECONOMIC.

STATE TO A

majority coming from he waris River area. All this is bought at Done; and then transported to Morobe Station and there shipped to Lie.

I road is being constructed from the village of Sapa to the Morobe Station to make it easier for produce to be transported to Lac. It will also be made good use by the people themselves. Near Bosadt willage an airstrip is being built and is already in use by small aircraft. An extension is being made to it to cater for larger aircraft. So far this strip has been a great value to medical emergencies.

The only noncindigenous development is that at Kui

whire South Pacific Timbers have " big timber lesse.

beats which the el to Lac carrying passengers.

#### (c) SCOIAL.

We only Frimary 'T' School is at Morebe Patrol Post with a European headmaster. Other schools were found to be villages schools.

Health of the people is good. Complaints were brought up but were only minor ones and were solved on the patrol. The complaint of malaria patrols were looked at in Ela village. It was found that only one man refused to get his house aprayed because the DDT withers up the new sage leaves which they use on the houses. It was also found that no one in the village did state that they heard over the radio that their houses must not be sprayed and that the malaria patrols should be broked out of the villages. This was a false statement of the part of the malaria personnel on patrol. All the other people in the village got their houses sprayed

#### (d) MISCELLANEOUS.

The biographical details of successful candidates who were not previously a member of the Council are listed in Appendix A. Appendix B shows the name of the Vard, Name of the candidates and their address.

#### CONCLUSION.

The two Census Divisions under the Morobe Administrative area were patrelled. Only the villages set down as Polling Places were visited. The elections were carried out without any conjusting by the people. Only men nominated as candidates and these elected were found to be respected men. It is still to be seen whether they are as good when they start helding their meetings. The patrol took eighteen days and was completed on the 21stDecember, 1968.

was a resident and the second of the first of an analysis of the

And the state of the same

(W.H. WARREN

Patrol Of

APPENDIX 'A' Brief biographical details of successful, candidates not previously a member of the Council. T. KAITA/TAUTE of Eis village Morobe South Coast elected for the Eis-Gugumi Ward. Attended Malabang School for lid Post Orderly training and general Squation. Was a policemia for five years. Married for with 5 children. MANUA DAIMA of Wuwu village and elected for the Bau-Aunc-Wuru Ward . Attended village school. Was a box screw and worked for New Guinea Industries in Lae. Married with one shild. WAINNDAU POREI of Kobo, attended Finchhafen and Musiong schools. Was a mission teacher. Married with 3 children. BEKA FURO of Dona, attended mission school at Zakii. Was a heatscrew for eleven years Married with 3 children. SIGI EAISAWA of Airse village. Attended mission school. Worked for the Administration in Salamana as a driver. Was a cook.
Married with 10 children. 6.SIREGI CUNUWA of Mare village.Attended mission school at Mare. Eaka and Helmback. Was a mission teacher. TOPO HUL of Sin village. No formal education. An expedicemen. Married with 2 children. AGEI ARTA of Pema village. No editation. Was a cook and served in the second World War for the Allied Forces. A Tultul before the Couroil was formed. Married with 5 children. DUTA SEWARA or Popoi dillage. Attended mission school. Cook at Sminance viral the semant forces during the war. A church semment concillor. Married with 7 children. DUPO WARI of Ana village. No education. A rostscrew previously. Worked for the Yalu sawmill in The Married with one child. End TEGA of Gofi village Attended mission school Was a policeman Served in the Second World War, Was a Buluai Married with 8 children. 12. Sr MAPETA of Amon, no education, married with 2 children 130 BEWA SAMANA of Maiama village, attended village school, en police Married with 5 children. 4. TOGATEGE COSARA of Sipera village, was a cock, was a member of the P.I.T. Married with 3 children. 15. AROBU MANGRO of Kui village, attended school at Malalo. West to school for all Aid Best Orderlies in Las. Married with 2 children .

# APPENDIX 'P'

Nams of Ward.

Name of Candidates.

Address

TA GUGUMI

MAITA TAUTE OMBE ENOGA

EIA GUGUMI

LAU-AUNO-WUWU

MANUA DATMA NATATNO KARIO AROJI DOEMO UWUW ONUA GAG

KOBO-WAINSODUNA

BENGARI SAU BEGURA DAWAI WAIENDAU POREI

WAINSODUNA KOPO KOBO

SAPA

BUZA DITT

SAPA

PEMA

AGET ARVAN SIRI ARTAU MORA CIET

PEMA PEMA

POPOI-GOMENA

KAVASA AURA DUNA SOWARA OKUNA UTUNA GOMINA POPCI POPCI

SIU

GIU BATA TOPO HUA WARAGA DIA

SIU

ZARE

SEREGI GUGUNA MEDEMO GOROFA KERISON GAYA

SALE

AINSE

SIGI SAISAWA BAITA UIAVI BEKA MOROBE GOUTA , ROSO

AINSI AINSI AINSI

ANA-POSEI

DUBO WARI AUDUBO GERO ana Posiei

LEWIA

DONA-MAKA-DONA DASF.

EKKA FURO AHINUMA MAKA GANI GANI

DONA DASP.

MOU-EWALK-MOROBE.

BITL ERIKEO POPOKA GAURA BENGA EGARO MORQEE MOU EWARE

BOSADI

AME ANIO MAI MO BOSADI BOSADI

AMCA-KOBIC

SAN SAPETA

AMO A

GORI-WABIZEIRA

ENA TRGA

GOPI WABIZEIR

EIPA-ZINABA

BEWA AMANA MORIS BAUTI

WAKOWE MANGIRI

ZIWABA

MATAMA

MORIS BAUTI

ama cam ama cam

PALTWA

DODOMA TSATWA

PATEWA

SIPOMA

TOGATOGA GOSARA

BIPOMA

KUI-BUZO-KUI SPI.

AROBU MANGEO

KUI

MOROBE AREA



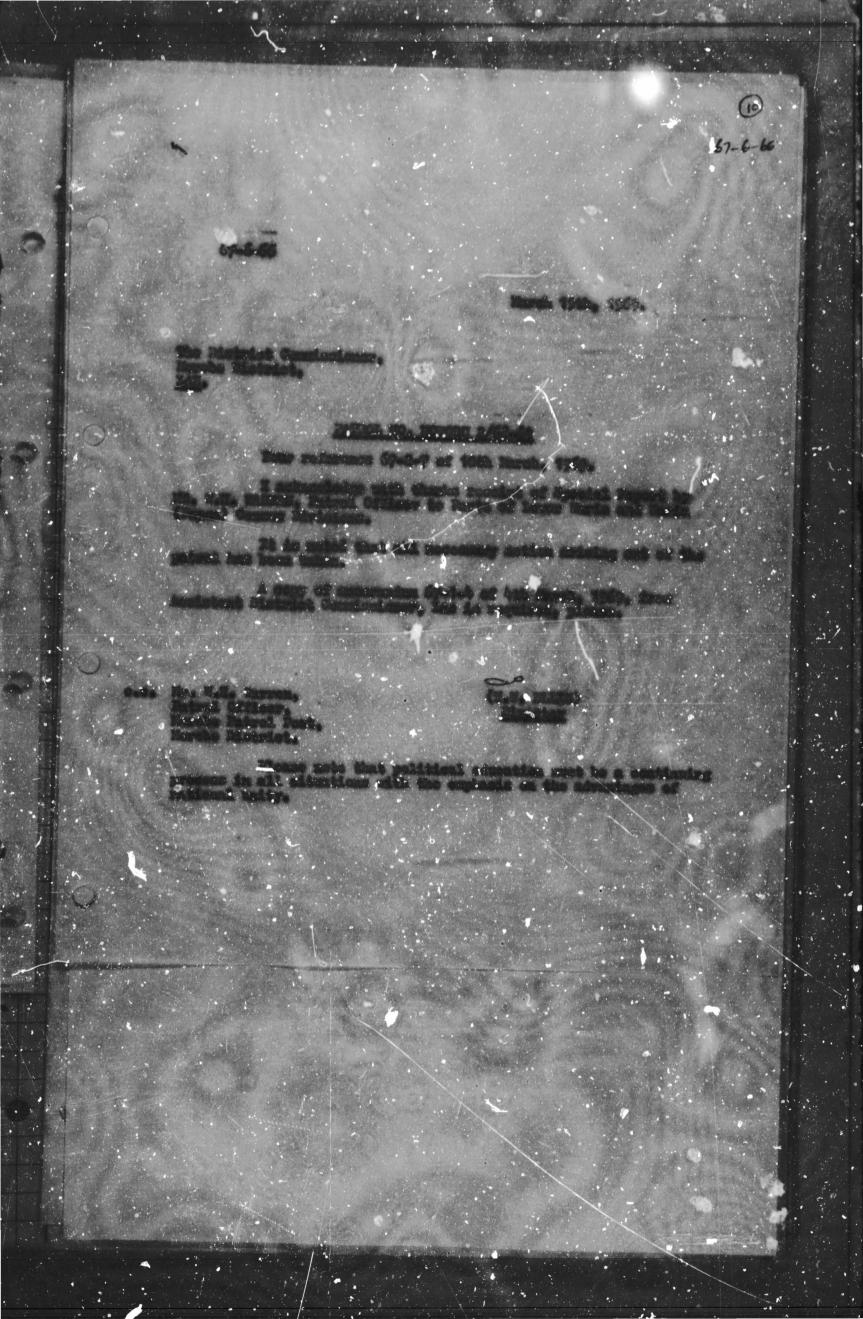
TERRITORY OF PAPUA AND NEW GUINEA

# PATROL REFET

District of MORORE OF No. 2 18/69 ORE
District of
Patrol Conducted by W.H. WARREN Patrol O
Area Patrolled LOWER WARLA and the PAFUAN WARLA
Patrol Accompanied by Europeans SUB_IMSPECEARW. KINS, La.e
Natives Sender Genet - Yawar Gorat 1/e WANUNG.
Duration—From 6 / 2 /19 69 to 10 / 2 /19 69
Number of Days FIVE
Did Medical Assistant Accompany?
Last Patrol to Area by-District Services/12/19.68.
Medical/19.68.
Map Reference See Report.
Objects of Patrol TO CARRY OUT A POLICE INVESTIGATION LETE ALIEGED
KILLING AT GOBE VILLAGE.
Director of District Administration,
PORT MORESBY.
Forwarded, please.
10,3,69
District Commissioner
Amount Paid for War Damage Compensation \$
Amount Paid for War Damage Compensation \$
Amount Paid from D.N.F. Trust Fund \$
Amount Paid from D.N.F. Trust Fund \$
Amount Paid from D.N.F. Trust Fund \$
Amount Paid from D.N.F. Trust Fund \$

0 . 前は一上山上 pro-less-lay laborer us barely 1962. nisinini Samiuntanes. March 19th, 1965. The March, 1969. 67-2-7 MINUTE : Therefore at Aleksa The Director,
Department of District Administration,
KONEDOBU. Attached please find copy of a letter from the A.D.C. Lae as requested in your final paragraph. 14

(11) 67-1-4 Sub-District Office, 4th March, 1969. The District Commissioner, District Hosequarters, Hozobe District, THAM STORY MOJORE PATROL NO. 2-1468/69 down the report of forobe Patro for 2-1060/6 District Commission of Commiss Could the District Commissioner, Rorthern District be advised please of the oute of the investigations. Compling allowance plate to attach to strict Complete



67.6 66.19 MALES AND

roba Mistudet solice three lighten report.

towards

Charle Design States of the

appealetts and sould then, ander the



PATRIL GLEORE - 10

render Grand of the his

Ene Las Pollos kays inferred on the pole to take any restable and the factor of the second in the se

Grantic report the Catrol No. o con/re of the Catrol No. o con/re of the Catrol No. o con/re of the Catrol No. of the Ca da fanc, make up a s

of all performs conserved are listed in analy

The Director, District Administration,

The Patrol Report restlened above is fore, for your information.

The man, wenter and shild who were billed camp from Papunn Waria and live at Goby Village. The person she rak anok, Waria Tuga, was brought to los by the Police and hes since died in the Las Respiral From respiratory filmess. His death was apparently not squared by the injuries he received whilst being brought to be Mero's by the Gobe people and the lase Police do My Projects to take any further action in the matter of far as furia Tuga is concerned.

a love will ace, this is in the hands of the Gererer al large which is since gone on leave. I have recommende to the Police at Lae that the relating Coroner forest

67.6.669 erobe District, CAROL ARTORS - NO The Las Polise have information to take my Prince as leath of Maria Tuga. Tith y rilegely and by Sagi Ragions pho year in fact, take up a type of attention Please ensure in future that full a of all persons consermed are listed in such MINUTE: The Director, Department of District Administration, KONEDOBH. The Patrol Report mentioned above is forwarded for your information. The man, weman and child who were killed came from Papuan Waria and live at Gobe Village. The person who rak amok, Waria Tuga, was brought to Lao by the Police and has since died in the Lae Hospital from respiratory illness. His death was apparently not caused by the injuries he received whilst being brought into Morebe by the Gobe people and the Lae Police do not propose to take any further action in the matter as far as Waria Tuga is conserned. With regard to the three deaths which occurred at 600 Village, this is in the hands of the Coroner at Lat, who has since gone on leave. I have recommended to the Policy at Lae that the relieving Coroner forward

THE OTHER MAN AND MEN OF THE PERSON E the Police investigation report to the Coroner at Popendetta who would then, under the serval course of events, issue a certificate but under the circumstances a Coroner's inquiry is not necessary. This of course, is a further instance of the fact that the Papuan Muria people look towards this District for assistance rather than towards Ioma. THE THE PARTY AND ADDRESS OF THE PARTY AND ADD All Andrews



# TERRITORY OF PAPUA AND NEW GUINEA

Dept. of District Administration, Patrol Post, MOROBE, Merobe District.

14th February, 1969.

The Assistant District Commissioner, Sub-District Office,

# SPECIAL PATROL - POLICE INVESTIGATION.

Repert Number:

bell-Cistrict:

District.

Patrel Concested by Area Patrelled.

(4) Personnel Accompanying Patrol.

08 D 6 4 6 10 10 11 11 11

The sale compared the sale of the sale

Duration. Number of Days.

Objects of the Patrel.

Village Population Register.

MOROME No.2 - 68/63

LAE

MORO.GE

MOROBE L.G. COUNCIL

W.H. WAREEN PATROL OFFICER

LOWER WARTA & PAPUAN WARTA

INSPECTOR S. WATKINS, Inc. CONST. 1/c WANUEG, Mo. obc. SETIER CONST. YAWALDO. DEL UNIA. A.P.O.

6 / 2 / 69 te 10 / 2 / 69 5 Days.

POLICE INVESTIGATION ON TRIVLE NURDER IN THE PAPUAN VAFIA.

MOT ATTACHED.



# TERRITORY OF FAPUA AND NEW GUINNA



67-1-3

Department of Pistrict Administration, Syb-District Office,

A.E.

Ith February, 19/9.

The Officer-in Obrga, Patrol Post, MOROBE.

#### PATROL INSTRUCTIONS MOROBEL LATRON No. 2 - 08/59 DATEOR

On receipt, please prepare for a patrol to COBE Papuan Waria, to infestigate the recent alleged billing there.

2. An aircraft bearing a pelice party headed by Sub-Inspector Watkins of Las RPANGC will departing like 1300 on Thursday, 6/2/39.

3. The patrol should depost the station as seen as possible after the arrival of the police carty and proceed to DCFA where it will remain overmight.

4. The following day, the patrol will proceed to FWAA, where various photographs will be taken, and overmight there.

5. The patrol will then proceed to GORB where the investigation proper will be carried out.

PEMA where the bedies of the de dated, believed to be buried there, will be disintered. They will them to entried to Moreke: for this purpose, you should take along a sufficient number of empty rice bags, with which to envelope the bodies. The Pakic Health Dovartment will be supplying a quantity of disinfectant with which the bodies should be literally sprinkled from time to time.

7. On arrival at Morebe, please netify me urgertly so that I may arrange for the attendance of a dector to conduct the postmortea evamination.

8. The patrel, its conduct and accoments, is to be under your central at all times. You are, however, expected to place yourself under the guidance of the Pelice Officer when the pelice investigation is being carried out.

9. Retify me of funds expended on semiletion of the patrol, on which I will advise you of the relevant Funds Authority.

C. J. SANDERSON District Commission

PATROL DIARY 6th February, 1969. 4.45pm left Morobe Station and arrived Sana at 7.15pm and camped. Accempanied by Inspector Watkins. 7.0am left Supa and arrived Dara at 8.5am. Changed marriages and moved on to Zare village. Arrived Zare at 10.30am. rested and changed carriers, moved ente Siu. 2 hours walking. Changed carriers and moved onto Popoi. 2 hours walking. Camped at Popoi. We complaints were brought to the patrol. Sta Webruary, 1969. 7.30am, left Pepei and arrived Pema at 16.30am, rawted and them carried out exhusing the three bodies at the lone village cametary. The bodies were inspected and phategraphs were taken of them. Camped at Pena. Contract (N) 7th February, 1969. 6.3Cam left Pema with Censtable 1/c Wamung and arrived Cobe village at 9.5am. A sketch of the village was made and damaged houses inspected. Inspected areas where the bedies were found lying dead. Questioned the people about the incident. Returned to Fema at 4. 5pm and neved strait on to Popei where the patrol camped. 10 February, 1969. Left Popei at 8.0am and fleated down the Waris River to village by cance. From Sapa returned to the Morobe Station at END OF DIARY 



#### INTRODUCTION

The area patrolled was the Lower Waria administered by the Merobe Patrol Post, and two viriages in the Papuan Waris called Gobs and Agutame. The patrol regulted because a men Massa Wassa Tuga of Gobs village went had and killed his mother, a man a child appreximately 4 years of age.

Recause of this patrol being a special one it will be a very difficult to make any comments on the political and economic situation in the area. The social situation will be consented on

The patrol instructions were to enhume the bodies and carry them all the May to the Morebe Patrol Post where a dector would examine them. This instruction was not carried out because, (1) the people would not carry the dead bodies, (2) the bodies was already breaking up, (3) it was really as act against health conditions, and (4) photographs were sufficient to show the type of wound inflicted on the bodies. It would have been a much better idea if a Medical Assistant had accompanied the patrol to ac the inspection. The reason given was that no Assistant Medical Assistant was available.

#### (a) POLITICAL

The Lewer Waria is under the Merche Local Government Jerneil. It consists of nine villages all of which are cituated on the right Land bank of the Waria River going upstream. In December, 1958, a new election was held for the Merche Council in the area and all new men were elected in the six wards and the Waria. Agutame and Gobe are in the Papuam Waria and are under the Idra Council.

While visiting Agutame and Gobe it seems that these two villages are rather neglected. The reason being that they are a long way from the lan Patrol Post. The people plently stated that they see a patrol officer only once a year at times.

#### (b) ECONOMICAL

Coffee, occurate and occoa are the main each crop, in the area and these are all bought by the DZIA Beciety whose headquarters is at Dena. This Society is locked after by the Department of Agriculture Stock and Fisheries.

#### (c) SOCIAL

The people on the Waria area very friendly roup and welcomed the patrol even though the patrol was conceived with only Pewa village on the Waria River. Only Pepei village had complaints unich are sace men the patrol was returning to the station. The Councillor of Pepei-Gomess Wara is rither worried about the actions of one particular man in the village of Comens. This particular man name: SEGI BACING was spreading felse reports at to the death of a kin and his unfe. He two diseased, as far as I could understand died of unicide. It will descaped, as far as I could understand died of unicide. It will death, killed himself by eating some pelsonous roct. This man Segi Begirs states that certain people billed the comple. This rumour he spread through all his relations to as far as Bovera and Tave in the Northern District. After doing this Begir Bagire proceeded to Idwa and Popendetta where he is now employed as a general labourer in a plantation there. Because of his absence

from the willage, I was not able to question him. The Assistant District Commissioner will be advised a this matter rully and a solution gor. The people of Popol and Comena are rather this matter as a serious thing could spring up concerned about author it. Segi Bagire is noted by the Popel and Gement people as a man noted for his lies just to wake people take note of him. (a) MISCELLANEOUS The purpose of the patrol was to carry out a

pelies investigation into the killing of three people from Gobe village.

On Londay 3rd February, 1969 at appreximately 10.30am Waria Tuga was brought to the Morebe Station. On the station all the lashes fied to his limbs were released and he was let loose in the lockup. The reason why the people tied him we was that he was said to be mad and could become extremely violant at certain times. Deep gashes were made on his legs wrists and cheet where he was tied with bush string. He was strugging too much to break the strings. An attempt was made to talk to him but he would not spank. After this he where an did not wake again untilk the next day. Another attemptions the next day but he did not understand what was asked of him and he just sumbled which was not understood. On the day that Wariz arrived his woulds were attended to by a hespital essistant.

The Assistant District Commissioner in Lae was edvised of this incident and a police officer arrived and teck the sick Waris to Lee.

At Pena village the three bodies were exhand.

and thetegraphs were taken of the wornes. The women had a mails
en the top of her skull which usemed to have been made by some
sharp instrument. The Man had a large gash on the head approximation of the head approximation of the head approximation. 5 inches in Length. The child had a broken neck. After inspecting

the bodies they were replaced into their graves.

Upon questioning the witnesses they stated that
at about 2 c'elock in the sorning on the 1st February, 1969, Wari at about 2 collock in the sorning on the let February, 1969, Warring came out of his house and started sheeting and remning around the place shouting and breaking house. When everyone heard this they ram away into the bush. Waris a wife also ram away into the bush with one child. At some stage or another waris managed to attack his mether in his house and will her. He also found the man and his 4 year old child (son) and cut the man on the head. From seeing the spot where the man was found dead with his son, it seems that the man must have been corrying his son and fell on a slope. He must have tall on his child and the weight of his body broke the childs neck. No one did see waris actually killing these people. He was only seen running around with a crowbar and a shevel in his hand. Everyone hid themselves because they were afraid. themselves because they were afraid.

A sketch was made of the yillage and places plotted

there the bedies were found.

The last thin that the people stated was that they do not want this man Waria to return to the village of Grant de not want this man Waria to return to the village of Grant de not want the because of what he has gone. I for that or any illage nearby, because of what he has come. I for that this is a just decision made by the pearle of Gobard d such a man show not be allowed to live freely in a peaceful secret, his say is is curred and he is only imprisioned for a number of wast a loud not be allowed to return to Goba because I he people will take steps to get rid of him for good w dees not de it.

It still remains to be seen what decision the

The police officer did not accompany the patrol debe village because of a feet injury he received on the way Pers. The patrol officer investigated the acens of the origin st Gebe.

This patrol was only for a police lavestigation and therefore it was done in great haste. It took only five days even though it could have been ione locker. The bodies were not carried down to Morshe Patrol Post because of difficulties stated in the introduction. The Patrol Officer led the patrol while the Police Officer fid the police investigation. Even though this case is a sarious one the people seemed to be rather quiet about it. Perhaps this is because they are shocked and stunned at the act of WarianTuga.

No. MOROBE PATROL 68/69 Bodies buried here Killing took place here on February 1st, 1969.

PATROL LOWER NARIA MORORE. Alling took place here on extensions in 1969. BORDER LECEND Patral Room Mission Airstrip SCALE . 1:250,000



TERRITORY OF PAPUA AND NEW GUINEA

# PATROL REPORT

DING & MOROBE REPORT NO MOROBE NO 3-68/69
Parrol Conducted by WH WARREN (PATRICK OFFICER)
Area Patrolled MOROBE NORTH COAST CENSUS BILISION.
Patrol Accompanied by Europeans M/A
Natives CONST. SOWATN - PANCE.
Duration—From 8   5/19 69 to 15/3/1969; 17/3/69; 22/3/69,24/3/6
Number of Days
Dia Medical Assistant Accompany?
Last Parrol to Area by-District Services/ 2/19.08
Medical/115/
Map Reference NEW CRINER 1:250,000
Objects of Patrol MEA STUDY, CENSUS, TAX MEETING; 5 X AL
PLAN PELITICAL FOUCATION
Director of District Advinistration, PORT MORESBY.  Forwarded, please.  District Commissioner
Arount Paid for War Damage Compensation \$
Amount Paid from D.N.E. Trust Fund \$
Amount paid from P.E.D.P. Trust Fund
Amount paid from F.E.D.F. Itast Pullo
Amount paid from P.E.D.F. Trust Pullo
Amount paid from P.E.D.F. Trust Pullo
Amount paid from P.E.D.F. Trust Pullo
Ma Sury

57-6-90 11th June, 1969. The District Complesioner, Marete District, PATROL NO. UDBOZ 5/68-69 Your reference #7-2-7 of fith Nor, 1969. I acknowledge with thanks receipt of Amma mis Report by Mr. V.H. Tirene, Petrol Office broke Borth Copat Consus Division. A good report, which could, princes, has almod more known and Signion relevant to a case to the report of the res. The other in the report of I would degreet that you take up the seers of a fi-heries currey out the most for sive actual one in fortering isometric constant with the Department of Agriculture, at a play that the operation is in its line. It is a play that the operation to be included in the indicate has been allowed to become wring to realize the local conditions. The Local Covernment Tartil Advisor would be well to review the position as it stands as a process with the position as it stands as a process with the people is districted and improve that the covernment of the process with the people is districted and improve the covernment of the people is districted and improve the covernment of the people is districted and improve the covernment of the people is districted and improve the covernment of the people is districted and improve In land Demoration work it is politic for a positive for a positive chairmen to be from an also what is the other whose he is notwelly resident. Pirector, Mr. W.H. Warren, Petrol Officer, Morobe Patrol Post, Morobe District. ec: Please note that political education must be a continuing process in all situations with the emphasic on the advantages of national marky.

TERRITORY OF PAPUA AND NEW GUINEA BIRICT ADMINI Department of District Administration Morobe District, 67-2-7 **EMAY 1969** 19th May, 1969. THE WAY WEN The Director,
Department of District Administration,
KONDOBU. MOROBE PATROL NO. 3 of 68-69 I attach two copies of a patrol report and area study by Mr. W.H. Warren following a patrol to the Morobe North Coast Census Division, together with a map of the area patrolled, village population register and comments from the Assistant District Commissioner.

The report is a well written account of the current situation in the Morobe North Goast Census Division. It is nost distressing and it does appear that the Local Government Council is not as effective as it should be.

It is unfortunate that the fishing industry has falled down and perhaps there should be some approach mais to the Department of Agriculture with a view to resistablishing this useful economic project.

The Morobe people generally seem to be fragmented and reluctant to work together, but perhaps following a comprehensive survey by the Department of Fisheries an approach could be made to the Development Bank for funds for the establishment of a lucrative fishing industry. This will mean liaison with the Department of Trade and Industry and the Department of Agriculture, Stock and Fisheries.

The report also indicates that there is a need for advice and assistance from Agricultural Officers in this area to try to stimulate interest in the production of copra and perhaps in the extension of copra planting.

Mr. Warren has prepared a useful report of his observations and presented them in a satisfactory manner. However, I feel quite sure that his estimation of the economy of the area, that is the total cash income, is quite conservative. The Assistant District Commissioner has been requested to advise Mr. Warren of the ways by which a more realistic estimation of income can be prepared.

Livernam a lake the b

sadigm The 1 have some

no posetbay.

THE STATE OF THE STATE OF

District Commissioner

Sub-District Office,

LAE.

7th May, 1969.

The Bist of Commissioner,
temple District,

MORNER PATROL NG. 3 OF 68-69

Attached please find the Report of Merabe Patrol
Mo. 3 of 68/69 conducted by Mr. M.M. Marren, Patrol
9fficer, to the Morobe North Coast Consus Division.

This report reveals a situation which has existed
for a considerable time and which is not very satisfactory,
It anis, a largely from the attitudes of the people thumselves, who appear to want everything for nothing and are
not prepared to work.

Until recently they had a hearting in the second and are

Until recently they had a lucrative income from fishing. It. R. Vivian of Lae had an avenigement whereby he suplied note and other fishing equipment, towns the camers out to the fishing grounds and purchased the fish at the ships also for 10s per lb. Approximately one year ago there was a pop lar more amongst the people to increase the rate to 15c per lb. When Mr. Vivian was not prepared to accopt this on economic grounds, the people recused to fish at the old rate and precioused to carm nothing.

The Regional Member of the Nouse of Assembly is credited with impiring this move for the higher price, but I am not clear as to the accuracy of this. However, the local industry has been successfully wreches as a result.

Agriculturally these people are also lazy and are not prepared to maintain their cocount stends. A good example is Maskens Is. where there is a very good cocount plantation which is slowly being ruined by seedling cocounts being allowed to grow uncontrolled and so sufficienting the whole plantation.

I cannot see any quick remedy for the situation this Division, there is a high absence rate and the troduction of such measures as agricultural hygens rules are largely negatived by the reluctance of Councillors to lay complaints against their fellows.

Mr. Warren has failed to submit his camping allowance claim and he will be requested to do so as soon as possible.

Mr. Warren's report and area study is 6 the good standard that I have come to expect from this conscientious officer.

attach.

ssistant District Commissioner

12



Dept. of District Administration, Patrol Post, MOROSE, Morobe District.

17th April, 1969.

The Ascistant District Commissioner, Sub-District Office,

## Mass legs Wol, arrays ORE PATROL No.3 - 68/69

rate and ora rengy so walved. Nationa as 5.5744 for comes Report Number.

physical machines. Parking

District and server Pay Pay County Pay Council Artes. Sub-District.

Patrel Cenducted by. Designation.

Area Patrelleus and marid war 21

Persenal Accempanying.

bering of inspection of the cities.

Number of Days

1970 A March - 1969.

The Particular of

建物。并加生的是

Compact of Assay

2 to something

Total Population in Area.
Villege Population Register
is attached attached. Attached.

MOROBE No.3 - 68/69

to articles and endeed

LAE

MONORS TY. Reportulated Street

MOROBE COUNCIL

W.H. WATER

PATROL OFFICER

CROBE BORG'H COAST CENSUS (1) DIVISION.

Censt. SOWAIN HPANGC - MORCHE.

Duration. 8/3/69 to 15/3/69; 17/3/69 24/3/69 & 25,3/69. 8/3/69 to 15/3/69; 17/3/69; 22/3/69

12 Days:

work at Seri cas semplated as 4. 30pt the lock for here's that

Aren Broom, Company and meetings, Political education, Principal of will use on the while the course to be cost at it the alternations

the Ships Address and arrives Fores at the Charles Sandabred bears mention of the contract the contract of the contract pages and the contract pages and the contract pages of th

North at Decedt on Free State Consultation of Court

Objects of the Patrol.

AREA STUDY, CENSUS REVISION, TAYERS MEETINGS, 5 YEAR PLANS
POLITICAL EDUCATION.

## PATROL DIARY



## 8th March, 1969.

7.15am left Morebe Station per MV. Blanche and arrived Buse at 11.15. Carried out Area Study, Census, 5 year plan, inspection of village.
4.30pm left Buse ,arrived Kui 5.30pm and camped.

## 9th April, 1969.

Carried out Area Study, Comsus, Tax payer's meeting, 5 year plan, Pelitical education. Camped at Evi.

## 10th April, 1969.

5.30am left Kui, arrived Sipera of 5.0ak. Cansus, Area Study, tex payer's meeting, Pelitical education, inspection of village. Heavy rain and sea rough so waited tell late after to and murived Palewa of 5.15pm yer cance.

## 11th April, 1969.

At Palew; Oktous, Area Study, Tax Payer's neeting, 5 year plan. Telitical education. Mered onto Malama per MV. Menetu. Area Study in the afternoon, Lan meetings in the night with Pelitical education.

Camped at Malama.

## 12th March, 1963.

At Malama, commus then noved ente Zinebar. A hours walking lected then carried out Area Strdy, Gensus, Political education, Tax payer's meetings, Inspection of the village. Campid at Sinaba.

## 5 th March, 1969.

7.0am left Zinabe and arrived Dipa at 7.50am. Census. Area S'rady, for restings, Political education, 5 year plan, inspection of the vallage. Returned to Einsba then to Maiana 4.30pm left Majora and arrivel Wabiseira at 6.45pm. Camped at Wabiseira.

#### 14th March, 1969.

At Wabizeira, Census, Area Study, Tax meetings, Political education, 5 year plan. 11.40an left and arrived Area at 12030, rested and moved onto Kobio. Did the same work at Kobio and returned to Amea late afternoom and camped.

#### 15th March, 1969.

At Amea, Commune, Area Study, Tax meetings, Pelitical education, 5 year plan. 11.0cm meved ente Geri. 50minutes walking. Carried out same work at Geri and completed at 4.30pm then left for More's Station. Arrived at 6.30pm.

## 17th March . 1969.

Work at Besadi on Area Study, Census, Pelatical education, Tax meetings 5 year plan. Returned to Morobe to at 2.0 m.

## 22nd March, 1969.

Area Study, Jonsus, Tax meetings, Political education, Inspection of village at Non village, Returned to Merobe at in the afternoon.

### 24th Merc/, 1965.

8.45an left Forebe and arrived Pesei at 11.1dam. Centinued ento Jan (50 minutes walking). Carried out Area Study, Census, Tan Fayer's excing Felitical education, inspection of village, 5 year plan.

25 h harch, 1969.

25th Marel , 1969. Returned to Posei at 6.50am , Carried out Area Study, Census, Tax Payer's meetings, Political education, 5 year plan, Inspection of the village Neturned to the Station. NID OF DIARY

# 9

## (a) POLITICAL

The Merebe North Ceast Census Division is in the Nerebe Local Government Council streathe Council was formed in 1963. The attitude toward the Council is good except they state that the Council is not giving certain villages what the people ask for. This is mainly their materials needs. They pay their tax but nothing is given in return. It was explained to the people that the total amount of tax for the year 65/69 payable to the Council is \$4,500. This amount cannot possibly be spread out at one time throughout the Council area because each village will get only a small amount and nothing worthwhile could be given to them. The Council with its limited amount of mency had no other choice but to concentrate on certain villages, or certain baily needed things first. For example, Aid Posts and vater wells. It was also explained to them that the number of tax payers is very low (800 males and 8:0 females). Certain villages asked why the Council has not given them parts for new copys drivers. For answer to this question, after inspecting the old ones, was that when given semething by the Council they must lock after it and keep it in good order. The Council cannot waste a lot of soney on mending things which the people can do themselves.

One of the objects of this patrol was political education and tax payer's meetings. That was done was that political education was given first and the tax payer's meeting following immediately. The idea of this was to get the people to see and understand that no government of council in this modern world can function without meney, and that most of this money comes from the payment of taxes. It was explained that each year the Administration or a Conceil tries to do more work for its people, but the only way to le it is to get more money. The only way the Council can be sure or genting more money is to increase its tax rate. Even then the people stated that want to pay the same amount of tax of \$5-00 and \$0-50. Their reason for making this decision was because they say that they have no way in making money for the payment of taxes for the school, Council and the Mission. This was rather hard to be believe especially from the Sipons and Paiewa people who as a group own small hunches and have acquired a considerable amount of money from the South Pacific timbers lease in their area. Others on the coast get their money from fishing and copra.

In Political education, the system of the Australian Democratic Government was formed commencing from Ingland. Also the idea of having the Judiciary, Executive and Legislature and some of their functions.

In some areas the people do not feel that the Council balangs to them. This is partly the Councils fault, but it is more the people's fault. The people have not made any attempt to find out what the Council is trying to do or has done. They only see that every year the Council gets taxes off them. Another reason for this lack of interest is to be blamed on the Councillor himself. Probably the Councillar didnot attend meetings, or he went to sleep during the meeting. In this way the Councillor doesnot know of what is going on, so the people naturally donot know what is going on. Very few taxpayers attend morthly meetings of the Council.

Discentent is still been veiced by the Wabizeir people as to why the Council, in drawing up its new constitution of ward boundaries, had to join them in will Gori thus making that ward have a large number of people, and the Ansa-Kebie ward with only a small number of people. The Wabizeira people feel that they should be with Ansa and Kebie. I personally feel that there is no need for a charge. It is only that the people do not want to see another person lead them. It is certainly true that Ansa and Kebie have only a small number of people. Gori has a population of 311, Ansa b7, Wabizeira 186 and Rebie 127. Ansa plus Kebieis 214, and Wabizeira plus

13

Gori is 497. All these four villages are of the Suena tribe out Wabizeira, Amea and Kebie seem to have closer ties.

In Mou village one person asked why they do not get paid for some little jobs that they do for the Council in their ewn village or on the Council area of the Morobo Station. Even if it involves their own Council supplied copra drier. This example shows that certain people do not realize that the Council belongs to them. It is their Council and they have to do some work without any payment. At least 45 per cent of their time is spent in the village doing nothing. This is why such questions are being asked all the time.

Very little is known by the people about the nouse of Assembly and explanations were given to there as to how it works similar to the Local Government Council, but that it is a much more powerful body.

Their House of Assembly member has not visited them yet and probably never will.

## (b) ECONOMICAL.

The economy in the area is not very good. Upon asking the people why is it that for so long they have been in the money economy and that very few accounts have been planted for the production of copra. Teir answer was that the soil was no good. In a place like Paiewa I would say that this is true. In the other areas coconuts were planted but they died be use no attempt was made to keep the young palms free of weeds and rowing buch. The coconuts did not grow because of the people's unwillingness to work.

At Ana and Pesei coffee is grown but are also not kept clean as they should be.

The actual quantity of copra and cotice made from the area is very small. The atount of money get from copra could not be worked out. At the present rate of production it would be estimated at approximately \$400-00 or probably and little more. Copra is made when money is needed because with their multiple supplies of fish and sage they see no need for work to make money to improve themselves. During the taxpayer's meetings many people ignored the idea of increasing the Council tax rate. The reasons they all gave was that had no way in making money to pay higher taxes.

The South Pacific Timbers have a legging mill at Kni. The timber was bought from the Sipema and Paiewa people. The approximate production per menth is 500,000 super feet at an average. Allthis timber is taken to Les on the Company's own harge. Three Europeans supervise the work and have 19 local labourers working for them. Majority of these labourers are from the Espik District. They also have working for them two apprentice mechaniss, one from Kairaku and one from the Gazelle Peninsular.

The Sipema and Paiewa people own small launches which bransport paople to Lae for marketing or other purposes. The Paiewa launch seemed to be paying for itself and being cared for The launch for Sipema is out of action and was under repair when the patrol went to the village. When the launch was running it was noted tobs be uncared for and very dirty looking. All the weedwork seemed very old and need of Peplacing.

At the present mement the Kui and Buse are thinking of buying a ship also, but they have made no move as to what mert if ship they are going to purchase. The Musical people made up of the constal villages from Mairra to Musical have decided to buy the W. wani, a fishing launch belonging to Mr.R. Vivian. They have allected about \$3,000, an amount that is newhere near the owner of the launch wants ler it. The idea of buying the are from men werking in the towns. So far the people in the

villages have centributed more towards the vessel then these working in the terms. It is felt that this people are getting too ambitious too quick. The cost for the vessel is too high and it will take years for them to collect the money and pay it off. They did approach the Development Bank but they had to reach a certain amount of money first before getting a lean.

The reasen why Mr. Vivian finished off getting fish is not known, but it could be that the fishing did not prove very economic and so it was stopped. At Geri village the people stated that Mr. Vivian was not giving them the right amount of money. As far as it could be judged, Mr. Vivian was paying \$0-10e per pound weight of fish being caught. What Mr. Vivian was deing was to New down to the villages around Morobe and tow cances with fixtermen out to the fishing areas. There they catch and he buys the fish on the spot. He them tows the fishermen back to the villages. The people less in no way with mency. They do not go to the fishing grounds by themselves. They are towed out. I feel that \$0-10e per pound weight of fish is a just price. They were getting this price for a long time and it some that sensone has told the people to demand a better price for fish, if they do not get a better price them they step fishing. The people have stepped fishing and have thrown away a good way of making mency for themselves. They think that if they buy the Jawani they will be better off. They probably will be better off if they can run their business properly, but this is still to be seen. They still want to buy the Jawanik but have no way in making mency quick.

The people of Geri, Wabiseira, Amea and Kobie have

The people of Gori, Wabiseira, Amea and Kebie have stated that they wish to work on the wharves in Lae for the Stevederes. This is commonly known as \*WOK SIP\* in the Pidgin tengue. They were teld of the difficulties involved of getting to Lae and back and whether the Stevederes will accept mere labour or not.

The 5 year plan was discussed with the people and it seems that the people cannot see into the future as far as 5 years. Generally their choises went getting water tanks, water yamps, copra driers, fishing nots and pig-wire.

#### (e) SOCIAL.

Health in the area is generally good. Aid posts are being used where there is an eractly to serve the people. The Council built Aid post at Maiama is not being used because there is no A.P.O. there. Public health is thinking of closing this aid post demn. This is rather a waste of a mey. The people see this and think that the Council is neglecting them. Public health has put all eractly at Paiewa village where there is no aid post. Maiama aid post suppose to serve Paiewa. The Medical Assistant at Merobe was approached about this matter and it had to be referred to the Ristlick medical Officer. The Council is still waiting. The Maiama aid post has been locked since the end of Mevember, 1968, when the A.P.O there left. P.H.D. at Merobe were told about this matter several times since the beginning of this year, and the same subject comes up in the Realth Council to seatings. The Maiama aid post must not be closed because it is sade of permanent materials, and it is semething that is needed by the people.

Only one government Primary 'T' School serves the area that is on the Berole retien. The Lutheren Mission has Primary 'T' Schools at Kui and Marana. The villages from Meu to Sipema are looked after by the Zata Mission Station. Kui and Ruse come under the Malolo Mission. This is in the Salamona Consus Division.

There are no such activities as women's clubs or sporting bedies in the area. A little backet ball is played in the villages, but not very eften. He other sport is played.

(W.H. WAPREN)

ares



## TERRITORY OF PAPUA AND NEW GUINEA



If colling ask for

Dept. of District Administration, Fatrel Pest, MORARD More District.

The Assistant District Commissioner, District Office,

## noticed at the series ASBASSTUDI where the number of

## absent is va MOROBE NORTH GOAST CENSUS DIVISION

## INTRODUCETOR.

(a) The Merobe North Coast Consus Division is situated north of the Merobe Patrol Post commencing from Nou Village to as far as Buse Village. It takes in 15 villages, 9 of these are on the coast and six are inland.

The area is generally nountainess and villages are found situated in spets where the land is relatively flat er on the lewland s which is mainly sandy-leam. Over the period they have managed to plant occumuts and erarge trees mainly to provide chade and feed. The climate during December, January, February and March is very wet averaging approximately 2 in these of rain per week. Other parts of the year is very dry.

The area is drained by 5 large rivers called a hear. Morebe, Maiama, Faicum and Muse. These remain fleeded throughout the wet season, and are gradually sutting away the banks and changing their direction. The lowlands seem to be overed with sage swamps and wild pendaneus. On the mountains there is timber but very lift; built to get at:

- (b) This Census Division is in the Lac Sat-District The only way to get to the villages is by shiplor by plane to Morobe then by ship to the villages. There are no reads in the area we good anchorages are found at Rui Paiewassipemasseri. Wahiseira rad Besedi. The only where is found at the Merobe Patrol Post at lattere is only a rough where node of logs Ships do not call in regularly at this anchorages and so whereas are not needed.
- (c) These people have been under government law and ordering German times. They always seem to be proud of saying this it the Germans left they came under the Inglish and Australian government people have a good attitude toward the Aministration and are highly influenced by the Lutheran Mission. The predeminant characters of the people: it The busin poople are noted for their quick tempers and quick to form an angument and show their may of fighting an rather their bad tempers. They argue all the time amongst themselves its The Sipema people are a group who always try to this trigger to get jobs done for them which looks good and costs a let is manay. For example they must she Council to hire a DS buildozer to build a new light for their fillage. This is certainly an impossible request. All villages who have get new sites have done the cloning framely. These people niways quickly complain if any little thing havens to them, iti. The limba people are a quiet group and always see it be in a happy mood.

## S. BOPULATION DISTRIBUTION AND TRANCS.

Village Population Legister Ferms are attached.

3

Hou to Posei = 2hrc. 10 mins. Pract to Ana = 50mins. lesadi te Geri = 2hrs.

lesadi te Geri = 25hrs.
Geri te Amea = 35mins.
Amer te Kebie = 45mins.
Amea te Wabizeira = 35mins.
Malama te Zinaba = 2hrs.
Zinaba te Bipa = 45mins.

All other travelling is done in canoes.

(c) Absenteeism is a problem in the area. This was mainly noticed at Wabiseira, Zinaba and Ripa where the number of people absent is very great. The villages are left with the eld and those young people who see the need to stay back and look after the place. These absent were mainly found to be in Lac and Enlang.

## C. SOCIAL GROUPINGS.

(a) The table set out below shows the names of families or lineages in each village in the Merobe North Coast Coasus Division.

BUSO	NAMES OF FAMILY OR THE COMME.
KUI	1. LEMANE ( A few members of 2. SAME ( these families are 3. EVALUATE ( also found in luse.
RIPOWA	1. SAMANA 2. GIJGI 3. KUNDJAUNO
PAIRWA	1. TOW/I - Prom Morobo River mouth. 2. ANU JA - From Mains Bay. 3. APTIO - From in and of Palera River. 4. Profile - From propert Falcies.
MATANA	1. EURUL ( All there are 2. KOKOMO ( the names of 3. RESES ( certain birds.
FIRADA	1. FT 100 - From month of the Morobo Blvd 2. UFILO - FRUI Merobogutu laland. 3. NOTH - Area source of Merobo River.
AGDY .	7. PEL PO 2. UT/LD Same as Zinabs. 3. N/LAI
WARIZHTPA	1. MASANI 2. UAVI
KOBIO	1. NIBO

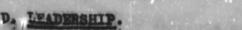


VILLAGE	RAILE OF PANILY OF LINEAGE
ADD ADD	die Bibla canon de la companier
GORT THE SALES	1. DAMA { NIBO covers all three. 3. KOMA {
DOSADI ASLANDARA	1. MULE of up to Administrative VES. 2. FRA control on the first Compailion State 1. PARE whip is inquired. Hear on E. R. VAREA
MOT	1. MUIR 2.7 LWA 3. WOLSSI
ARA	1. GATEA 2. MATE
POSET	1. DAGE 2. GATTA 3. WATO

- (b) The operational or functional social unit is every event that reeds many hands is the whole village. Cash croppings were also communal but are new done individually or with only the simple family:
- (e) There are many different languages speken in this small area. Ful and have speak the language called 'BUA' which the language in language is known as 'VRIA'. In Sinata and Bird the language is known as 'AIRB'.

  And and Peesi have a language known as 'TAKORE'. All the Sacas' villages speak the language known as 'SURFA'.
- not wir very freely with other groups outside their imaginage tends. For example, all the villages on the coast which speak the Suess language such language such as language such of villages much as Zinake and Rips. As far as it could be coast the Suess such as Zinake and Rips. As far as it could be coast the Suess people seem to recars the Varous, and Alias group information, her are a bighosded let and in many ways they try to tell you what to do instead of listening to what you have to say. The bases group arisinally case from the berthern listually of layers, but which pare they themselves do are know, The other groups have a bed realing gainst the Suess people because of the ware they made which took mix case of their land Griginally the coastline from Bossa to Makena belonged to the AIRE people. The

The Mere'se Council is gradually making all these groups of people realise that they belong to the same Council and that they are one kind of people which must help such other.





(a) Traditional pattern of leadership is still a strong force. All the younger people look to the elders as their leaders, and do not question their decisions. Only in Kui village the people look to a young man as their leader. He is the Councillor approximately 28 years of age.

(b) Persons sufficiently influenced or respected to be regarded as leaderst-

AROBU MANGRO

Councillor of Kui and Buse ward. He is the aid post orderly at Kui. Educated up to standard VI.

ANIAWE DO

Old fultul and the first Councillor of Kuit Owns a trade store at Kuit Leadership is acquired.Residant at Fui

TOM KAU

Missien elder at Paiswa. Previously a mission togeher. Leadership is aquired. Resident at Paiswa.

Salone !

PO 36 148

PAINA.

17.71

312 13

PARKWA

WANTED

BIALARA

(e)

8/4 6

Local Government Counciller of Linaba and Eipa ward Proviously a lulumi. According to the Counts Book he was been in 1896. Leadership is hereditory. Resident at Einaba.

WAURI WARING

A respected elder concerning land matters. He is the leader and resident at Rips.

DURA JAJA

Pre-wir policeman. Finished after the war. A council committe manifember of the Demarkation Resident at Among leaderships is acquired?

POPOKA GAORA

Local councillor for the Nou-Eward-Morebe ward President of the North Coast Demarkation Influencial sainly by his been able to vursuade people by his long talks Resident at Nou-

**国题图的,新列的**基本

the state of

(e) Persons who have aquired leadership but are not influencial:-

NAMES YELLOW	CONTRIES
TOGATOGA SIPOMA	L.C. COUNCILLOR
BEWA KATAKA	L. G. CONCLLLOR
HILA	L.G. COUNCILLOR
AND BOSADI	L.G. COUNCILLO
DURO ANA	L.G.COJNCILLOR

In each village there are the mission elders out these are too many and it was found that they are only leaders as far as their work is concerned. Some villages have as many as four or five.

## SUMMED TO USE

Send tenure in the whole eres is patrilineal.

(b) No native people helds land on lease by the

(c) Cash cropping is carry a out but not in great

quantities. Only coconuts and coffee are planted but no new plantings have been carried out for some years now. All plantings are communal.

## F. LATERACE.

(a) List of schools in the area is as follows:-

SCHOOL	ADMIN OR MISSION	354 1.4	AND THE PERSON NAMED IN			NUMS Lagar	AN C	y SEC	DENT	AT 10 minus
	e radio seta fi		rep	St	.H	St m	EL.		383, 2	St.IV
KOI	Mineton:	11	14					26		ME
P.T.S. WALAWA	Rission	22	11	1 the	5,590	23	4 710	NII	性能是關	RIL
	TOTALS.	33	25	23	8	23	23	26	6	NIE
BIBLE SCI	10026		MBER		STU	DETE		6 20 6 5 6 20 12 1	-	
<b>1080</b>	There we draw or	4	43 10.10	7	の音楽		a th	b 678	er. No.	actual a
KUI SIPOMA	Pag Isthar		1 2	9	(D) (d)	thes	. 30	hools	mght	<b>全国工</b> 力的
ANA PALEVA WADISELRA	dr spinitani w	7	-1	1 100 60	0	3.数位数	AT'S	THE R		one Carre

(b) Very few adults can read and write the village tengue.
All the wan can speak Pidgin and these middle age or young woman. Only
those who atend or have attended Primary 'T' Schools can speak some
English.

(c) Names of students receiving higher education at present

NAME	VILLAGE	SCHOOL AND PO	RM APPENDING
AULI SADA	EUL	Bugandi Kigh	Form II
HABANI MANO	SIPOMA	Busu "Bugandi "	III
SIGOA IWO DEL	SIPOMA	Bugandi "	TITI
TIAVE JON	PAIENA	Busu "	H
DATES TOU	BIPA	Busu " Bugandi "	600 W II
SURE ESDERAT	MOU	Bugandi "	ill i
MINE AND AT	MATAMA NATAWA	Bugandi	Man H II
DAWLAL BORL	BOSADI	BUgandi "	: 111
KAKATA UAL	BOLADI	Bugandi *	

NAME	VILLAGE	SCHOOL AND FORM	13
ZOU ZAIPO SEO PAMA JANAI PAMA PAZAKIE NORE GEMO SAERA JAUVO ANOJA GURI GERENA ESTA SOWENI	BOSADI BOSADI BOSADI BOSADI BOSADI BOSADI BOSADI	Busu High Form III	

(d) Very few people show any interest in newspapers. A few people own radio sets from which the news is heard.

## G. STANDARD OF LIVING.

- (a) Housing in the area is g. vd. All are made out of native materials with the same type of building. Wabissira village is a diagrace and the people were teld to mend the housing and clean up the village. All European clothing is worn by the people. Kitchen utensils and others are all European. Semetimes the old clay pot
- b) The staple diet veries from place to place. With the nland villages it is tare, and on the coast it is sage and fish, buned feedstuffs are eaten when there is money available to buy
- (c) There are no community centres in the area. No scouts or guide activities. Only sport is basket-ball.

ids one gallety

### MISSIONS.

- (a) The Lutheran Mission is the only one in the area. They yout their spiritual work and in most cases try to help the Corneil in that village.
  - (b) The villages of Kui and Buse come under the Malela Mission circuit in the Salamana Comsus Division. The villages from Sigona down to Mou are looked after by the Zaka mission.
  - hey are quick'r to obey the mission then the council in doing work by this is so, I do not really mow.

## I. NON - INDIGHTES.

- The only non-indigenous establishment in the area is the South Pacific Timbers samuill at Kui. Kr. Vivian buying fish in the area but has now finished. Mr. Whitten built a store and shed at Non village for the storage of fish but has left all these and returned to Lac. All his property has been taken over by the Mcu village people.
- (b) There are only 5 local men from the area working for Eni SPT, the rest are from the Sepik, Kairuku and New Britain.
- (c) At present Kui SPT is not a market for Primary produce. It is only a spot where the logs are cut and transported to late where they are sawn into timber Approximately 600,000 super feet of himber is not at Rot. This is for every month, it seems very unlikely that this execut of timber can be increased because great difficulty is being experienced by the steep mourtain slopes and the evenue. The timber is there but these difficulties are slowing dewn productions.

The only way of getting to Kui from any of the other villages is by sea. SPT in Kui only deal with timber. At this stage of

development it would be much better for planters or traders to act on markets or puchasers for native agricultural produce.

## J. COMMUNICATIONS.

Control of the second

S (1) &

There are no vehicular reads in the area. At present there is no need for such reads to be quilt as it will preve uneconomical. Movement in the area is by sea, an already supplied ver of transport and communication. Ana, Posei, Amea, Kebie, Sinabs and hips are inland and there will be very little difficulty exparienced in building reads, but it will not be warthwaile.

(Y) SEA.

Good ancherages are found at:-

SIFONA .... PAIEWA .... WABLZEIRA BOSADI ..... GORL

(c) ALE. The only airstrip in the area in near Bosedi and the Morebe Patrel Post. At present only category 'D' aircraft use it. An extention is still been constructed to cater for larger aircraft.

## K. TECHNICAL AND CLERICAL SKILLS.

There were some young men training for technical skills in Administration and mission technical rebools, but all these some to have finished off half way through the course. There are students at present at the Las technical sensel and idubada. Other men with such skills have only acquired this by on the job training.

## L, THE STAGE OF POLITICAL DEVELOPMENT.

In this area there is no person influenced abough who all the people would regard as their leader. Each village has its own and by follow him and his textisions in most cases this is the Low-Government Councillor. The reason for this is that the people are of a mixed group with different backgrounds. The other reason for not much intermingling of the groups is because of their land complaints as far as I could gather is that the Demarks ion committees are doing their jobs to close all these complaints alt was made clear to them that they have got a difficult job to do but they must is it and get it completed. Suspicion in felt by the Ana. Posei, finaba and hips people of Pepeka Caera the Previous of the North coast Demarkstion committees he is a Succession from Mark village. The four villages feel that the chairman inclines the 27/P the Successions from the South. Coast chairman to work it the north, and the north work in the South.

The people's attitude towards the atministration is

good. Many people to not realize that the Morahe Gauncil is because of not much contact between the Council and theirs. This is because of not much centact between the Council and its people. Some people have decided that the Council should produce some sort of nowspaper. This is certainly a good suggestion but I see that many will not better to read it it will only be an easy may of getting perer for rolling digarettes. There must be more verbal contect with the people and the Council. While the Advisor, Clark, or Councillors patral the area they must explain to the people what it happening, and what the Council is doing. This is the only sure way of getting the people to interstand ask questions about their Council.

Some people only say their obligations in any their Council tax.

The council has showed the people that if they require something they want something they must should be a people that if they require something they theirs. This is want something they must speak up for it, and make duct sions for the

whole village community.

The people know very little about how the present form of government works. As stated previously, political education was carried out on this patrol explaining how the present form of government in Papua and New Gulnen came into being and what it is made up of.

## M. ECON IN OF THE AREA.

(a) The following table show the number of economic trees there are in each village. This count was male by the people themselves.

VILLAGE	cecoi	TUTS	COF	PEE	0000	4
	Bearing	Semile	Bearing	Semile	Bearing	Semile
BUSO	427			A sec		
KUI	2396		(		-	
SIPCMA	500	-				
PAIEVA	1000	231	- 1	7		
MATAMA ZINABA	615					
EIPA	464		5			
WABIZEYRA	922					
GORI	1231				-	
AOMA	700	131	V - //	-	- 1989	
KORIO	300	5.5	100			
BOSADI	194	200		-		
MOU	165	93				20-
AI À PCVEI	94 65	140	1127 391			300
POLEI	65	112	39			391
TOTAL	L S 10622	1+47	1518			591

- The produce of copra is marketed through ifferent places in Lae and there is no accounts kept. Solfee does near fruit but is not harvested. All the coosa trees seen are no good and not besting. The total production for copra is hard to estimate, but would protably be about 5 tons with approximate cost of \$500-00 or more depending an the price.
- (e) fotal production for the known number of trees is estmated at about 8 tons with approximate cost of \$800-00 to \$300-00; Harvesting of coconuts is not done all the time and that is why the production is so low.
- (d) The Paiewa people spend most of their line planting pineapples which is sold in Lac. They have no problem with transport because they own a little launch.
- (a) The main cash earned by this people is from copra and fiching. Now that the fishing has stopped, they depend on copra and what local employment there is. The amount carned by absentces we imply towns is not known. What money being earned by the people now is been spent in the area.
- (f) There are no Co-operatives functioning in the area. Only one man from Mobic was noted tom be a member of the Dzia To-operative Society in the Waria.
- there are no outstanding entrepreneurs. But individuals even small trade stores of which some make a considerable amount of money About \$100.00 every six months. The stores sell goods that they think that the ordinary villager would buy. The food and tobacci.
- (h) A number of Commonwealth Save accounts are owned by the people, but it was impossible to get the total balance off the people

or from the Dank.

(1) There is very little difficulty being experienced by the taxpayers in paying up their tax. Those who are it exempt find the money to pay There are still some people who have not paid their tax for the 1968/69 year.

difficult to estimate as the people make money not only from copra but from fishing, market gardening, local employment, selling of pigs and poultry and others. Everything they do for a person was the there was be a payment for it. The income for the area as far as I bar make our is:-

Primary Production Trade stores Other

\$600 - 00 \$400 - 00 \$800 - 00

UTAL

\$1800 - 00

The total figure estimated is not a correct one and it must be a much bigger number otherwise the parle would not leave in a condition that they live in now. It must be noted that some people earn a lot more money then others. Some aged people earn nothing.

(k) Market facilities are provided only by sea at present. The people do not use the airways for transportation of market goods because it is too expensive. They use the airways for carrying pessengers only.

## N. POSSIBILITIES OF EXPANDING THE ECONOMY.

- (a) The people cwn plenty of land. The number of acres is not known. Ther is certainly sufficient trable land for increased plantings of crops especially occupate.
- Market gardening can be increased but the difficulty is, taking the produce to Lae. The Morobe market is not big enough.
- (c) The only employers in the area are the South Pacific Timbers of Kui, the Council and the Administration at Morebe. Absenteelsm is a problem and more labour taken out of the area will make the situation even more difficult in the villages then it is now.
- (d) Fish is plentiful in the area.Mr.Vivian was getting fish from the area but has finished off. The Suena people have since decided that they will buy the MV.Jawani to use for fishing. There is space for more occounts to be grown. The Forestry Department is at present trying to plant a special type of timber in between Kui and Buso. There is timber in the area but the problem is, how to get to it.
- (e) The probable reaction of the recople to programmes of increasing the cash carnings will, for the start, be a g.od idea to them. But as the hard work continues they will give the idea up altogether. They will plant the coconuts, but whether they will keep the patch clean is another thing. They expect the results in a short time if any sort of work is put into motion.

## O. ATTITUDA TOWARDS LOCAL GOVERNMENT.

Local Government started in the area in 1965 and generally the people haver a good attitude towards it. Complaints were about the ocuncil not supplying their material wests wents. Others have clearly stated that what they have received from the Council is sufficient for the time being. Others stated that they know very little as to what is happening in the Council. The reasons for this has already been explained.

## CONCLUSION.

Political education, Census revision, Taxpayers meetings, Area Study were the functions for the patrol. Instructions for the patrol were verbal.

I feel that I have been rather critical of this people in the report, but that is the situation as I saw it whilst em this patrol. It is certainly true that the Suena people think that they no a lot but in actual fact they are in the same situation as the others. Reportably the Bosadi people feel that just because their ancestors came from Papua (Northern District) they are different and much more advanced. This is certainly a very wrong thought on their part. If they feel that they are more adv. ced then they should help the others to come equal to them. They always question what little work given to them and never miss arking for payment, even though it is for their own good.

It is certainly true that the people have complaints about the Morobe Local Government Council and steps will be taken to solve these.

As soon as the Demarkation Committees can finish their work, it is felt that there will be better understanding between the different groups of people, and a better understanding that they all belong to the one Council, The Morobe Local Government Council.

M(W.H. WARREN)

Patrol Officer

MOROBE FATRUL Nº 3-68/69

ANCHORAGE. Kobio POSEI Scale 1:250;

3-68/69 No MOROBE PATROL CHORAGE O ABURU NCHOKAGE WABIZEIRA BORI TOROBE MIRSTRIP LOBIO MOROBE STATION

PATEOL ROUTE. ----

Scale 1:250,000 WH.WARREN.



TERRITORY OF PAPUA AND NEW GUINEA

## PATROL REPORT

Director of MOROBE Paport No. 4 - 68/69  Patrol Conducted by W. H. MARRE N. Batrol. Officer  Area Patrolled LOWER WARIA + MOROBE SOUTH COMS  Patrol Accompanied by Europeans.  Natives Const. KAURE  Duration—From 12/5/1969 to 20/5/1969 + 10/6/69  Number of Diss. 10  Did Medical Assistant Accompany?  Last Patrol to Area by—District Services. 9/2/1969  Medical 13/5/969  Map Reference 1/250,000  Objects of Patrol. AREA. STUDY , CENSUS REVISION.  Director of District Administration,  PORT MORESBY.
Area Patrolled LOWER WARIA + MOROGE SOUTH COMS  Patrol Accompanied by Europeans  Nicives Congt. KAURE  Duration—From 12/ 5/1969 to 20/ 5/1969 + 10/6/69  Number of Diss  No.  Last Patrol to Area by—District Services 9/2/1969  Medical 13/5/969  Map Reference 1/250,000  Objects of Patrol. AREA STUDY, CENSUS REVISION.  Director of District Administration, PORT MORESBY.
Patroi Accompanied by Europeans  Natives Const. KMURE  Duration—From 12/ 5/1969 to 20/ 5/1969 + 10/6/69  Number of Days 10  Did Medical Assistant Accompany? No  Last Patrol to Area by—District Services 9/ 2/1969  Medical 13/ 5/969  Map Reference 1/250,000  Objects of Patrol AREA STUDY CENSUS REVISION.  Director of District Administration, PORT MORESBY.
Nutives Const. KAURE  Duration—From 12/5/1969 to 20/5/1969 + 10/6/69  Number of Divs 1.0  Did Medical Assistant Accompany?  Last Patrol to Area by—District Services 9/2/1969  Medical 13/5/969  Map Reference 1:250:000  Objects of Patrol ARCA STUDY CENSUS REVISION.  Director of District Administration, PORT MORESBY.
Duration—From 12/ S \ 1969 to 20/ S \ 1969 + 10/6/69  Number of Days
Number of Days 10  Did Medical Assistant Accompany? No.  Last Patrol to Area by—District Services 9, 2, 19,69  Medical 13,5,9,69  Map Reference 1,250,000  Objects of Patrol AREA STUDY CENSUS REVISION.  Director of District Administration, PORT MORESBY.
Did Medical Assistant Accompany?  Last Patrol to Area by—District Services 9, 2, 19.69  Medical 13, 5, 9.69  Map Reference 1:250,000  Objects of Patrol AREA STUDY, CENSUS REVISION.  Director of District Administration, PORT MORESBY.
Last Patrol to Area by—District Services. 9.1.2.19.69  Medical 13.1.5.79.69  Map Reference. 1:250:000  Objects of Patrol. AREA. STUDY, CENSUS REVISION.  Director of District Administration, PORT-MORESBY.
Last Patrol to Area by—District Services. 9.1.2.19.69  Medical 13.1.5.79.69  Map Reference. 1:250:000  Objects of Patrol. AREA. STUDY, CENSUS REVISION.  Director of District Administration, PORT-MORESBY.
Medical 13/5/9.69  Map Reference 1:250,000  Objects of Patrol AREA STUDY, CENSUS REVISION.  Director of District Administration, PORT MORESBY:
Map Reference. 1:250:000  Objects of Patrol. AREA. STUDY, CENSUS REVISION.  Director of District Administration, PORT-MORESBY.
Objects of Patrol. AREA STUDY, CENSUS REVISION.  Director of District Administration, PORT MORESBY.
Director of District Administration, PORT MORESBY.
PORT MORESBY.
PORT MORESBY.
Forwarded, please.
District Commissioner
Amount Paid for War Damage Compensation \$
Amount Paid from D.N.E. Trust Fund \$
Amount paid from P.E.D.P. Trust Fund

Sub-District Office,
P.O. Bex 878,
LA Re

29th August, 1969.

The Pistrict Commissioner, Department of the Administrator, District Headquarters, Morobe District, LAB.

## MONOBE PATROL NO. 4/68-69.

paras 3 and 6. What the August, 1969 refers, specifically

Para i. The Officer-in-Charge , Horobe advises that the paragraph of his Situation Report should road "Coneral attitudes towards Local Occarment are not good."

Pro 6. Coffee production figures shown include coffee produced in the Paruan Waria. It is not known what proportion of production is from the Papuan Waria.

67-2-7

HINUTE:

The Secretary,
Department of the Administrator,
KONEDOBU.

Assistant Pietriot Commissioner.

3rd September, 1969.

My memo 67-2-7 of the 22nd August 1969 refors.

(B. BUNTING)

a/District Commissioner

Home & eld.

67-6-113

2nd Septembor, 1969.

The District Commissioner, Morebu District, LAE.

## PATROL HO. MORORE 4/1968-69.

Your reference 67-2-7 of 22nd August, 1969s

T acknowledge with thanks receipt of Assert Consus and Area Study by Mr. W.H. Watson, Patrol Of March to LOWER WARLA and HOROBE SOUTH COAST Consus Division.

Nour community, and those of the Assistant District Commissioner, Lac, provide a good coverage of the contents of this report.

Mr. Warren has done well.

(7.8.ELLS)
Secretory
Department of the identification.

Mr. W.H. Warren,
Patrol Pest,
Department of Matrict Administration,
MOPOBE. Morote District.

Please note that political education must be a continuing process in all situations with the emphasis on the advantages of national unity.

TERRITORY OF PAPUA AND NEW GUINEA Telephone 67-2-7 Department of District Our Reference Administration, If calling ask for Morobo District, LAE. 22nd August, 1969. The Secretary, Department of the Administrator, KOLEDOBU. MOROBE PATROL NO. 4 OF 1968/69 The criginal and duplicate of a report on a patrol to the Lower Waris and Morobs South Coast Census Divisions, conducted by Mr. William Warren, Patrol Officer, are attached. Mr. Warren has enclosed a sketch map of the area patrolled. Village p pulation registers and in addition, comprehensive comments by the Assistant District Commissioner Lae are attached. This is a good report and Area Study which gives a sound appreciation of the present situation in the two Census Divisions, pointing out clearly that there is little in the way of development going on at the present time. Matters arising out of the report are being attended to at district level. (B. BUNTING) 9/District Commissioner

Sub-District Office,
P.O. Box 878,
LAE.
4th August, 1969.

The District Commissioner,
Dept. of the Administrator,
District Readquarters,
Morabe District,
LAE.

## MOROBE PATROL NO. 4 - 68/69 LOWER WARLA & MOROBE SOUTH COAST.

- (1) Attached please find a report of Morobe Patrol No.4 68/69 to the Lower Waria and Morobe South Coast Division, conducted by Mr. W. Warren, P.O. Delay in submission of this report is due, firstly, to Mr Warren not having forwarded sufficient copies originally, and secondly to the report having been at this office for some weeks without action being taken on it due to other committments.
- (2) This report reveals virtually no change on the situation reported by previous patrols. A combination of decades of paternalism lark of incentive to expand a cash economy and an imborn stubbornness of character have brought about a situation where these people are generally not prepared to help themselves, and appear quite happy to remain that way. The concept of "self help" is alien to them as indicated by their attitudes to the Morobe Sapa road.
- (3) A high rate of tax default has also ansen, and the Council must launch prosecutions if it is to maintain its status, let alone improve it. In the first paragraph of the situation Report, Mr Warran states that general attitudes towards the Council are good, wheras in Section 0 of the Area Study, he states that the peoples attitude towards local Government is not good. My assessment is that overall attitudes are not good, and the Council must remedy this by collecting all tax outstanding, and by meeting, within reason, taxpayers expressed needs.
- (b) The emergence of young men as village saders could well lead to further deterioration in the Morobe situation, as most of the young men I have met from the area belong to the everything for nothing school of thought, especially those who have gained a measure of sophistication through town living.
- (5) The three ex-policemen occupying land at Morobe are sanctioned squatters, who will be required to apply for leases when title to Morobs station has been restored.
- (6) Coffee from the Papuan Waria is also marketed through the DZIA Society, and Mr Warren will be asked to clarify whether coffee production figures include this or not. T
- (7) There is obviously a breakdown in Communication between producers and officials of the society, as well as defects in present methods for obtaining cash advances for purchasing of produce.
- (8) Mr. Warren reports a total locally earned income of approximately \$7600. The economy of the area is heavily subsidised by absentees working elsewhere, such as in Lae. Was are at the mercy of visiting relatives from the home village.

(9) Nothing further has been heard regarding a fisheries survey, but I beleive the matter has been taken up with Fisheries Section.

(10) Mr Warren has not submitted a claim for Camping Allowance, and this will brought to his attention.

Assistant/District Commissions

#### MINUTES

The Officer-in-Charge, Patrol Fost, M O R O B E.

Please clarify the points raised in para. 3 and 6, and submit your camping allowance claim forthwith.

(G.G. HARDY), Assistant District Commissioner,



## TERRITORY OF PAPUA AND NEW GUINEA

Our Reference.

If colling ask for

WHW.

Rept. of District Administration, Patrol Post, MOROBE, Morobe District.

The Assistant District Commissioner, Sub-District Office, LAE.

Report Number. Sub-Dietrict District.

Council Area.

Patrol conducted by.

Area Patrolled.

Personnal accompanying.

Duration of the Patrol.

Last D.D.A. patrel in area.

Total population in the area.

Map reference.

Village populati n register.

Objects of the patrol.

MOROBE NO. 4 - 68/69. LAE. KONOBE.

MORORE COUNCIL.

W.H. WARREN (Patrol Officer)

LOWER WARIA & MOROBE SOUTH COA

Const. KAURE.

12/5/69 to 20/5/69 & 10/6/69.

9/2/69.

NEW GUINEA 1:250,000

ATTACHED.

AREA STUDY, CLASUS, POLITICAL EDUCATION, ROUTING ADMINISTRATION.

## 12th May, 1969.

Left Morobe at Sam and arrived Gugumi at 11.15am. Did census, area study. 4pm vent to Bia and camped.

## 13th May, 1969.

At Ela village doing census revision and area study, political education. 11.12am Leved onto Wuwu village. Carried of census and area study. Moved onto Bau and Auno villages, did census and area study. Camped at Bau.

## 14th May, 1969.

Left Bau at 8.30 m arrived Wainsoduna at 9am. Commenced study and communa. Hearing complaints about the Dria society. 11.30 am left Linsoduna and arrived Kobo at 12.15 noon. Did study and census, explaining cancil's works programme. Campel at Kobo.

## 15th May, 1969.

Left Kobo 15 8. 10sm varrived Dons at 8.35am. Area study, census, and political education. Proceeded onto Dona DASF and then since and Zure villages. Worked at Jinse village in the afternoof and compet at Zare village.

## 16tl Lav, 1969.

At " re village doing census and area study. Moved onto Sin to 30pm and arrived at 4.30pm and camped.

## 17th May, 1960

Siu joing area study and census, political education, kone at the coffee machines at Siu and then moved onto Popoi vilia, Arrives Popoi at 4.10pm and camped.

### 18th 1ay 1969.

atPopti dng camsus and area study political education. At Gomena doing area study and census. Campal at Popol.

### 19th May, 1969.

6.15am left Popoi and arrived Fera at 8.30am. Census and area study, political education. Left Pema at 1.15pm and returned down the rice changes cances at Popoi, Siu, Zaro and Dona. At Dona Village placed up the outboard and returned to Morobe station.

## 20th May, 1989.

Went to Sapa and Zaba, lid census and area study, and returned to Large station,

## 10th Jun 3, 1969

Census and area study at Eware village. Tso disited the Morobe Primary 'T' School.

The Morele South Coast and Lower Warie Census
Division is in the Morebe Local Government Council ar a. This
Council was formed in 1963. During the last two financial
years (67/60 & 68/69) the council has not progressed as efficiently
as it could have dere. The reasons for this been that the people
are rather reluctant or rather slow in paying their waxes. Other
reasons are that the councillors and the people have very little
interest and also of the changes been male of the advisors.
Jeneral attitudes towards the council is good. The people have
the same conclaints as those from the North Coast, that the
council is not helping them with their material needs. They state
that they pay their taxes but nothing is given in returns The
reason for this things not being received is that the council
is short of finance. The council estimated \$4,500 as tax for the
year 68/69 out only \$2,600 was collected at the end of April,
769. Tax prosecutions have not been carried out yet. This is
where the Advisor is partly toblame.

People in all the villages expect the council to help them in everything even in repairing their old copra driers given by the council in previous years. It was explained to the people that the council is certainly there to help them in certain things, but with others the people have to carry out the maintainance.

The people of Ainse village stated that the council is giving them wrong reports. The reason for them stating this that the councillors have announced to the people what the council's works programme wax consists of The people then expect the council to carry out this but because of firancial difficulties it doesnot and the people question this. They make no attempt in seeing that if there is no money the council cannot do mything. They also make no attempt to discuss these things amongst themselves, instead they leave it till the patrol officer goes on patrol. In this example it is seen that the people are still not aware of the reasons for having a council and what the functions of a council are. They still have a feeling that they should get everything for granted first the council or the idministration. The people have a feeling that everything that they do for the council they have to get paid for A good example of this is the road from Morobe to Sapa. The people want it but they want to get paid for the work that they will do on it.

One of the objects of the patrol was political education. This was done by explaining the idea of what a democratic government is Emphasis was placed on why governments make their people pay taxes even most people dislike the idea. By explaining this I was able to refer to the work of the Local Covernment Councils, stating that the councils functions the same way except that it is a much smaller body and looks after the needs of only a certain group of people. With a council the people are more closely engaged in the smooth running of it.

General attitudes to the missions and the government is good. The Latheran Mission is highly respected by the people.

Knowledge of the people about the minimistration. House of Assembly is not great. They do know that it is a place where all the members meet, but do not know what it does during meetings. Explaintions with examples were given to the people. Both members of the House have not visited thearen as yet, and probably never will.

Two Mission bodies have part control over the area, and whey are the Lutheren Mission and the Anglican Mission. The Lutheren Mission controls 14 of the 16 villages and the other only two. There are no hard feelings between the people of the different missions.

Unlike the Suena people this area has very few land complaints. The Chairman of the South Coast Adjudication area is carryir out his jeb effectively. These people seem to be able to cool their tempers quicker then the North Coast people.

## (b) ECONOMICAL.

The economy in the area is not as good as it should be. This is due mainly to the people not seeing the need for money all the time, and partly because of laziness. Coffee, coconuts and cocoa are planted. Coconuts mainly on the coastal area. People have not kept up the cleaning of their plots and some are overgrown with weeds and some. An attempt was made to persuade the people to plant more coconits but people show no interest, instead, they asked why should we when we already got coconuts.

The bota Society is operating in the area and is at present being looked after by an agricultural Field Officer. Its Headquarters is at Dona approximately 4 hours walking time from the Modace Station. I certain time ago it was stated that the people want to close down the Society but this is untrue. The people see that if they do they will have no way in which to sell their produce.

As stated previously, cocca, coffee and coconuts are grown. Total economic trees in the area as at the end of May, 1969, is as follows:-

COCONUTS - 49,657 COFFNA - 28,752

CCCOA - 9,140

The majority of these plantings were made wism before 1954.No new cocoa trees were planted after 1964.Only coffee and coconuts.During the year 1969 only 234 coconuts and 15 coffee trees were planted. The coffee was planted at Pema and coconuts at Ainse Kobo, Bau and Eia.All other villages have no new plantings.

There are no non-indigenous enterprises operating in the area. Mr. Vivian was previously buying fish of: the people of the South Coast area but has since stopped this.

A road from Morote to Sapa will ensure that produce is not left to rot in the bulkstore at Dona. But as mentioned under the heading 'Political' the people are rather reluctant to build the road without payment.

### (e) SOCIAL.

All people in the area seem to be healthy except for the few who have bronchitus. T.B., or grille (sipoma). Grille was particularly noted on the kids at Gugumi. Bia and Bau villages. This is only due, I feel, because of the lack of clean water for washing. The council has given water wells ato Gugumi and Bau villages, and a water tank to The village. Council built adiposts are found at Ria and Popoi, and one mission addpost at Zaka. Bia addpost at present is without an orderly even it is a permanent building. Others orderlies are found in Bau, Fema and Ainse. The people still have the idea that when someone is very sick it is only a used by the devil. The Siu village people especially. One child way suffering from serious malnutrition and the parents stated that it was a 'sik bilong tubuma'. The Medical Assistant natrolled the area just before this patrol and no serious illnesses were discovered.

Only one Administration Frimary 'T' School is found

in the area at Morobe Patrol Post. This is Headed to a European and 4 local teachers. The Standards taught are I, III, IV, V and VI. Total students enrolled are as follows:-Males..... 132 Females.... 27 Total ..... 159 At the end of the 1968 school year 15 students from the school went on to high schools in Lae. At present no Prep or standard II classes are being taught because of not enough teachers. Mission Primary 'T' Schools are found at Ainse, Pena and Zaka. The percentage of children not attending school is very high. Parents seem to have no worry as to whether their children are educated or not. There are no Women's Clubs operating in the area mainly one to no interest shown by the local women themselves. A little basketball and soccer is played by the people.

(W.H. WARREN)

<u>Oatrol Officer</u>



## TERRITORY OF PAPUA AND NEW GUINEA



Our Referen

67-2-2

If calling ark for WHW

Dept. of District Administration, Patrol Post, MOROBE. Morobe District.

The Assistant District Commissioner. Sub-District Office, LAE.

## AREA STUDY

## LOWER WARIA & MOROBE SOUTH COAST CENSUS DIVISION

## INTRODUCTION

The Lower Waria and Morobe South Coast Census Division is situated on the south waxxx of the Morebe Patrel Post. The Lower Waria is situated inland while the South Coast takes up the coastal portion of the division. The area is drained by two large rivers called the Waria and the Eia. Heavy rain is received during the months of June, July, August and September. Usually it rains at any time when it is not expected. The climate is hot and humid.

Soil on the coastal region is mainly sand mixed with dirt. Inland there is volcanic soil and rock together with clay and sandy loam. All vegitation near or around the area is mainly secondary growth.

- Access to the area is by ship on the coast and inland, by foot. An airstrip is situated at Dona but this is only being used by the Lutheran Mission. The reasons beer that it is subject to flooding during the rainy season and the grass is not always cut. Wharves are found at Morobe Station and Bau Island. These two places are the only good anchorages in the area during any senson. All other places get a direct beating during the South East Trades. Ships call in regularly.
- (c) The people have been under government influence since the German times and have a good attitude towards the Administration

## b. POPULATION DISTRIBUTION AND TRENDS.

- (a) The Villago Population Register is attached.
- (b) All villages in the erea are linked by walking tracks. From Morobe to Sapa Village there is a read which only a tracter can use at the present moment. On the coast people prefer to move around the place on paddle cances.
- Many adult males are absent but not to such an extent that it disrupts the social life of the village.

## C. SOCIAL GROUPINGS.

The following table shows the names of 'familias' or lineages in each village.

> VILLAGE. GUGUMI

LIVILAGES 1. BULL

RIA

1. KUWUSI

	-	
0		а
8+	o	1
V	7/	М

VILLAGE. WUWU	LINEAGES.  1. YEWA 2. WAPO 3. SAKIA 4. BEGO
BAU	1. YEWA 2. WAPO 3. SAKTA 4.BEGO
AUNO	1. YEWA 2. WAPO 3. SAKIA 4. BEGO
WAINSODUNA	1. YEWA 2. WAPO
KOBO	1. WAPO 2. YEWA 3. SAKIA 4. BEGO
DONA	1. BEGO 2. SAKIA 3. YEWA 4. WAPO
AINSE	1. BEGO 2. SAKIA 3. WAPO 4. YEWA
ZARB	1. BEGO 2. SAKIA 3. YEWA 4. WAFO
SIU	1. WAPC 2. YEWA 3. SAKIA 4. HEGO
POPOI	1. BEGO 2. YEWA 3. SAKIA 4. WAPO
GONENA	1. BEGO 2. YEWA 3. SAKIA 4. WAPO
EWARE	1. YEWA 2. MUIE

pela htm elso ware acci-

VILLAGE. PEMA

gate of the

LINEAGES.

WAPO

BEGO SAKIA

YEWA

SAPA

1. BEGO

2. SAKIA 3. WAPO

. YEWA 5. MUIE

All the above lineages are divided up into smaller groups. Some of these are large taking up the greater number of the population in the village. Some of them are small consisting of only seven or eight people.

(h) The operational or functional unit in most cases in the whole village. Cash crops are the responsibility of the simple family.

The following village s speak The language called DZIA': ECWARA(WUWU), KOBO, BAU, AUNC, WAINSODUNA, DONA, AINSE, MARE, FOFDI, SIU, and GOMENA. Ela and GUGUMI villages speak the language of 'MAMBARI'. The people of PEMA speak the language called 'MAVAI'. SAPA speaks the language called 'YEKORA' and EWARE village speaks the language of 'SUENAS. The language of 'YEKORA' is the most difficult to understand. 'KOTE' is the mission language used to communicate with the people in the whole area. wholo area.

(d) Relationships vetween all social groups is good. The only minor quarrels that happen is about land matters with are usually settled by the Demarkation Committees in the area.

## LEADERSHIP.

Leadership in the area is still held by the elderly people, but the younger generation is slowly taking a strong hold of all the say in the villages. A good example is seen with the elections of the councillors. Out of the nine councillors elected only two of them can be regarded as old nem. The younger were previously missiont eachers or have had some time spent working in the towns. In the villages there are also the mission leaders which reare from one to four in some villages. leaders which range from one to four in some villages .

The following table shows persons with influence in the area:-

### NAME.

OMBI ENGGA

## COMMENTS.

Local Government Councillor for 6 years.Ar ex policeman.An ex aldpost orderly who trained at Malahang.A copra planter & crosodile shooter.Resident at Gugumi village.

SEREGI GUGUWA

Ex mission teacher and now the President of the Council. Resident at Zare village.

AGEI

Councillor for the Pema ward. Resident at Pema village.

Others who have acquired leadership but are not influencial are :-

> KAITA TAUTE MANUA WAENDAU POREI

L.G. COUNCILLOR L.G. COUNCILLOR L.G. COUNCILLOR

(8)

BEKA SIKI TOPO DUNA

L.G.COUNCILLOR L.G.COUNCILLOR L.G.COUNCILLOR L.G.COUNCILLOR

No women in the area were found to have the qualities to be regarded as leaders. The women have stated that they are there to listen to the men only. They only labour in the gardens and that is all.

## E. LAND TENURE AND USE.

- (a) Ownership of land is both patrilineal and matrilineal. Each lineage owns a portion of land and no other person from another family our use this land even they are from the same witing villagues.g. A person from 'BEGO' cannot use land belonging to the family of 'NYPO'.
- (b) No person holds land on lease from the Administration. Only three ex policeman have blocks of land on the Morebe Station on which they have erected stores.
- (c) Cash croppings are durk carried out and usually all individuals plant crops for themselves. Previously preating of crops were carried out on a communal basis. Harvesting of the communal owned crops is done in turns by each simple family. This is seen with the coconuts on Bau Island. In this, a certain amount of time is set aside for each family. If a family does not harvest his share in the allotted time them it has to miss out and waite for the next round. The money is kept by that family.

## F. LITERACY.

(a) The family following table shows the list of schools in the Census Division.

SCHOOL in. tr Prep St.I St.II St.II St.IV St.V St.VI

MOROBE Admin. - - 29 9 - - 32 3 21 5 25 3 24 7

ZAKA Mission P.T.S

AINSE/

P.T.S Mission 21 12 13 13 19 19 30 10

PERA

P.T.S Mission

Mission 5 4 14 9

No Standard VI is taught by the Miscion schools. After completing Standard IV at Zaka the students move on to Caraina or the Morobe P.T.S.

(b) All adults can speak the village tongue, but not all the people can read and write it. The same goes for the mission language of 'KOTTE'. Pidgin is understood by all the people. English is spoken by those who have attended Primary 'T' Schools.

(c) Those who have received higher education and are now working are as follows:-

Name	Sillage	Details
ETEWI GICIMO YAURA SASO SOU WOI TAUB PIRARA KEPI WIGIRA WAUKUMA BORIDAU	EIA BAU WAINSODUNA KOBO	Training Customs Officer Trainee Filot In the village Teacher Trainee
DAUZA AIDUA WAZGI PURUNASE NAMBA OSOSO EEKA SIKI GEORGE OLDA BARA UJUJU GIYOU OIYE SOWIRI WANU	DONA  AINSE  SIU  ZARB	Warder Officer Training Postmaster Trainee Warder Officer Trainee D.A.S.F. D.A.S.F. Posts & Talegraphs Police Las Tagh.School.
EOROWA SOMI MARI BOU BOIN MERERE JASTP WOIWA SASASI IRI BINAGO ZAMUA GABU ZAMUA MOZAVA AUA	GOMENA PENA EWARE	Electricity Commissioner Folice Officer Cadet Teacher Traines D.A.S.F. Lae Tech.School Vunadidir Warder Officer Crainee

(d) Students who are at present absent and are receiving higher education are as follows :-

Name	Village	Icanal A Form
OMBI BINAGO UMEMA GCRIG BEZUA WOI YOJA POBU: KAMENI MANGIRI WARTA WORETI GABOAUNO DINA UTURA SAMANA WOEMO ASINA ANIO BOI RAITA WARI EMERI SANAI MEREMO GORCIA BAGE YOMIEAO NIBE JASTA WOIMO GORC IDNVI GUTI ESENSE INO OTO OIYE GOMI UWARE GOBARA KAMENE GOMI KAPETE YEML ZIZIGA BENAI BEGO MOJI YARAVI KAKETA SUENA	GUGUMI AUYO WAINSODUNA KOBG DONA AINSE " ZARE " PCPOI " PEMA " SAPA " " EWARE " "	Martyres School Form III Matang WS "III Stassi Virl R/S "III University of PNC. Bumaiang "III Stassi M/S "III Bugand: T/S "III """""""""""""""""""""""""""""""""
WCPAI ZIZIGA TENA SANAI TAI MAINO PEBEI KONBI NGINE ZEBUE POYOG DUEC NGINE BCBCIA KQIWA MAINO KASAI MATELL	ero	Bumaiong " I Bugandi H/S " I I I I I I I I I I I I I I I I I I
WART MATELE	н	Bugandi H/S " II,

(e) Very few people in the area show interest in newspapers. Those sometimes read are 'NIUS BILONG YULI' and 'NIUGINI TORTOK'. These are distributed through the Morobe Council. The Council has also distributed radio sets to all the villages, but many of these setshave already been should through missuse.

## G. STANDARD OF LIVING.

(a) All housing in the area are built of native materials. Wells are made of sago stalks, noofs of sago leaf and the floor of blackpalm. All rest houses in the area are in good order. It was noted that more and more people are begining to build windows on houses for better vantilation. Housing is as good as is expected. Water supplies in the area are generally good. The council has provided tanks and water wells.

European clothing is worn by all the people, but these are not always kept cleen. The popular dress with women is blouse and laplap, and men, shorts and laplap.

Latrines are built at the back of the villages and they were satisfactory.

Rubbish and refuse is rid of in specially dug pits.

(b) The main food in the area is as follows :-South Coast ..... Taro and fish Lower Waria ..... Taro

When there is a shortage of food both the South Coast and Lover Waria live on sago and sweet potatoes.

Tinned meat, fish, rice, wheatmeal and other edible foodstuffs bought from trade stares are eaten only when there is money available to purchase it. Rice is more frequently bought and eaten.

(c) There are no community centres in the area. Sport is more popularly played by the school children. Elder people have very little interest in sport.

## H. MISSIONS.

- (a) The Lutheran and Anglican Missions operate in the area. There is no conflict between the villages that they look after. The people move freely amongst each other.
- (b) Zaka Mission station for the Lutheran Mission is approximately 12 miles from Morobe. One European man is stationed there together with their circuit President, Pastor, APO and teacher.

No schools are run by the Anglican Mission. There is a total of 6 Mission Primary 'T' Schools in the area.

(c) The general attitude of the people towards the missions is good. People under both missions respect each other. There are no quarrels about which mission is the better.

## I. NOP-INDIGENES.

There are no non-indigenous plantations, factories and commercial establishment in the area. On the Morobe station there is atrade store owned by Pratt and Leahy of Lac. The prices in this store are rather high because of no other store to compete with.

## J. COMMUNICATIONS.

(a) Roads. There is only one road in the area from Morobe to Sapa village. This at present is only possible to be used by a tractor. Reople want the road but they are not willing to put some hard work on it and build it into a good road.

(5)

(b) Sea. The only anchorages are found at the Morobe Station and Bau Island. Both have wharves. Ships call in at Morobe approximately 3 times a nonth. At Bau Island they call when there is produce to be picked up.

(c) Air. At Dona village there is an airstrip which is only used by the Lutheran Mission planes. The only other airstrip is at Morobe.

## K. TECHNICAL & CLERICAL SKILLS.

There are men in the area who have the experience of drivers, plumbers, carpenters, mechanics and boatscrew. A very few have aquired certificates from attending technical schools. Others have acquired their skills from on the job training.

## L. STAGE OF POLITICAL DEVELOPMENT.

In 1963 Local Government started in the area. The people have not made any significant move to interest themselves with politics or decision making. They can think of what they need from the council and the Administration and ask for these things; they can also criticize the work of the council, but they can never give their ideas as to how these problems can be solved.

The general feeling of the mannet people towards the council is that they have only one obligation to it and that is to ray the council tax. This feeling is partly the council's fault but it is also the people's. People do not attend council meetings to hear of what is going on. They also refuse to attend village meetings to discuss the council.

Political education was carried out during the patrol.

The missions have been in the area for a long time but have done nothing to educate the people politically.

Attitude towards the Administration is good but the people depend on it to make decisions for them.

The council at present is not working efficiently enough to show any signs that it is educating the people politically as it should be doing. It is certainly a body used to transmit news to the people. There is no cause of resentment excisting that tends or will unify the people. Two men have attended the Norote District Council's conference, and they are:

GANI GANI Previous Council President.

SEREGI GUGUWA Present Council President.

#### M. THE ECONOMY OF THE AREA.

	The number of economic trees are listed below:-									
Village.		Number of trees. Year trees planted.								
1	1953 & before	1964	1965	1966	1967	1968	1969	TOTALS		
Kobo	3549		830	871	197	195	65	5228		
Wainsoduna Bau	2157 2876	193	659	224	138	471 622	75	3842 7202		
Auno	476	452	33	200	529	13	12	1503		
Wuwu	3433	319	287	607	695	338	-	5679		
Ria Gugumi	1172 762	48	1035	3639	337 519	374	42	5726 2639		
Sapa	2004	1055	1135	178	-	285		4667		
Dona	1225	204	90	162		/ ,-	- 1	1681		
Ainse Zare	1637 1229	199	28	30	_	••	-	1867 1373		
Siu	574	466	119	17	32	21		1229		
Popoi	7021	-	-	Count	-	-	-	7021		
Eware	965	43	-	9630	-	-	A MADE	1008		
TOTAL	29680	3037	5722	5535	4400	2657	234	50665		

	COL	हराराह						(4)
Village	1963 & before	1964	1965	1966	1967	1968	1959	Total
Ainse Zare Siu Popoi Gomena Pema Dona Sapa Wuwu Eia	2189 2843 4086 2114 1353 1547 1046 640 2460 368	194 128 589 29 179 81	43 204 391 290 155	83 1252 504 307 480 1022 119	378 336 216 229 %3 348 10	851 200 142 151 93 266 26	15	4438 4963 5817 2832 2395 3434 1201 692 2466 520
TOTALS	18645	1842	1235	3767	1517	1731	15	28752
Village	1963 & before	<u>0A</u> 1964	1965	1966	1967	1968	1969	Total
Sapa Jona Ainse Zare Siu Popoi Gomena Pema Kobo Bau Wuwu	718 511 1047 254 1868 1668 610 666 229 218 346	154 806 45						718 511 1201 1050 1868 1743 610 366 229 218 346
TOTALS	8135	1005						9140

(b) Produce in the area is marketed through the Dzia Society and Namesu, but the Dzia Society is the maio by r.


- (c) A large portion of the each crops are left on the ground to rot and are not being harvested. This is especially noted with coconuts. Corra driers have been provided by the council but this were not used all the time and have since rotted away. Some are made good use of.
- (d) Market gardening is not carried out in any big way, as there is only the small Morobe market. No market produce is been old in Lae except for smoked fish
- (e) The only cash wage earned is by those loyed in towns and on the Morobe station. Little of the money above spent in the area. Those working at Morobe spend their moley at the trade stores at Morobe.
- (f) The 'DZIA' Rural Progress Society in the ally ove in the area. Its headquarters is at Dona approximately house walking from Morobe.

The attitude

The attitude of the recopie towards the ideless is not good at all People state that the following reasons as why the receiving not functioning properly and therefore That many times their produce (mostly occor and coffee) was thrown away thethout any explanations been more before hand as to why this is being they have lest donc.

(if) That they are glways are told that they will receive payment later and this payment is made mouths later. It will be noted that money for buying of produce is got from Lae and this is why payments are sometimes made late.

(if) That the people are receiving the wrong payments for their produce even though they take the same amount to the society. This difference in this same are is due to whother the produce is dried prices is due to whother the produce is dried properly or not. People state that if prices are different then explanations must be made as to For the year 1968/69 the society bought produce as follows:-Copin..... 77398 lbs. Coffee..... 24238 lbs. Cocoa ..... 13878 Ita. There are no ourstanding entrepreneurs in the even. (8) (h) Individuals de hold bank accounts but it is impossible to find the belance of all passbooks held. (1) No difficulty is been experienced by the people to pay their council taxes. Tex defaulters are only trying to avoid to pay council tax. Total income for the area is approximately as (j) follows:-Primary roduction .... 2 5818-00 Other .... 2 800-00 Other ..... 21..... \$ 7618-00 Many reople make money in different ways. (k) Sea is the larg seans of transport for carrying of market produce to Last drawely Airways to operate a weekly service to Morobe but talk at present is too costly and is only been used for transporting of passengers. POSSIBILITIES OF EXPANDING THE ECONOMY. (a) Land is available for increased plantings of permanent tree crops. The patrol explained the need for more coconuts to be planted. This was confronted by many questions such as - why do this when we already have many coconuts, and, that planting coconuts now will not help them now. The people cont to work now and see the result of their work tomorrow. This attitude encourages other people to become lazy. The number of agree of arable land could not be (b) Market gardening can be increased but there is no market so it is not home. At present wage sarvings cannot be indreased. On the south coast Mishing can be increased but there



- is no one with sufficient funds to start up a worthwhile business. At present what fish is baught is smoked and sold in Las.
  - (e) The probable reaction of the people to programues of increased cash croppings will most probably be nilealthough this can be overcomed by more explanations as to why this is being ione.

## O. ATTITUDE TOWARDS LOCAL GOVERNMENT.

The attitude of the people towards Local Government is not good. This attitude is partly the fault of the people and partly the council. The council has not been taking full notice of what the people ask for Also projects have not been copleted in time to make the people see what the council is deing.

The people expect the council to make payments for every little job that they to for it. This feeling does not concern all the people because Eia, Gugari and Pema villagers have stated that it is their council and they must help it in any work, even though if there is payment or no payment. With any work, even though if there is payment or no payment. With a council like Morobe its funds are not plentiful and just cannot spend monsy on little jobs that the people can do quite easily. To solve this problem of the people, the council in the next financial year has to make a greater effort in collecting taxes and giving this tax back to the people by carrying out the new works programme as quickly as possible. Councillers themselves must attend more meetings and must persuade the people to do the next same. More explanations must be given to the people by the council and the advisor.

## CONCLUSION.

The main problems in the area seem to that dealing with the council which I have already explained.

The road from Morobe to Sapa should get the support of the 'Daia' Society as well as the council. Labour should be given freely and what money spint on the road should be used in buying cement, nails and culverts.

Attitudes to the government and missions are good. No serious complaints were brought to the notice of the patrol.

Mit Jarren

MILLAGES
MISSION
PATROL ROTE RIVERS . LOWER WARIA + MOROBE SOUTH COAST materinagitu Arche Station MOROBE PATROL No. 4 SCALE . 1:250,000