National Archives & Public Records Services of Papua New Guinea

# PATROL REPORTS

Western Highlands.

Station :Kompiom

Volume :13

ISBN NO :9980-910-96-8

Accession NO : 496

Period :1968-1969

Filmed by/for the National Archives of Papua New Guinea, Port Moresby, 1994.

Sole Custodian: National Archivez of Papua New Guinea.

## Papua New Guinea Patrol Reports

Digitized version made available by



**Copyright:** Government of Papua New Guinea. This digital version made under a license granted by the National Archives and Public Records Services of Papua New Guinea.

**Use:** This digital copy of the work is intended to support research, teaching, and private study.

**Constraints:** This work is protected by the U.S. Copyright Law (Title 17, U.S.C.) and the laws of Papua New Guinea. Use of this work beyond that allowed by "fair use" requires written permission of the National Archives of Papua New Guinea. Responsibility for obtaining permissions and any use and distribution of this work rests exclusively with the user and not the UC San Diego Library.

**Note on digitized version:** A microfiche copy of these reports is held at the University of California, San Diego (Mandeville Special Collections Library, MSS 0215). The digitized version presented here reflects the quality and contents of the microfiche. Problems which have been identified include misfiled reports, out-of-order pages, illegible text; these problems have been rectified whenever possible. The original reports are in the National Archives of Papua New Guinea (Accession no. 496).

NATIONAL ARCHIVES OF P.N.G. WAIGANI.

			PATROL REPORT O	F: KOMPIAM .	C. No:	496.
			Volume No:/3	1968/69 Number of Report	s:	· · · · · · · · · · · · · · · · · · ·
	PERORT No:		OFFICER CONDUCTING PATROL	AREA PATROLLED	MAPS	
[/	] 10F 1968-69	i-6	O.A.LAPU LEA	KOMPIAN LOWER SAU AND PART OF UPPER		15.7.68 - 30.7.68
[2	] 2 OF 1968 - 69	1-14	L.B. WARR ADO	WALE-TARUA CENSUS BIUISIDAL		2.9.168 - 13.9.68
[3	] 3 OF 1968 - 69	1-14	I.F. SMALLEY PO	UPPER AND LOWER SAU CENSUS DIV		18.1.69 - 18.2.69
[4	] 4 of 1968 - 69	1-13	P.G. NHITEHEAD ADC	KOMPIAM LOCAL GOVERNMENT	MAP	24.3.69 - 27.3.69
[5	]s of 1968 - 69	1-9	I.F. SMALLEY	UPPER SAN		
	]					
	1					
I	]					
L	]					
	]					
	]					
	]					
	]					
I						
[	J · · .					
		1				

67.14.30 67-1-1 District Office, MT. HAGEN, W.H.D. The Director, Department of District Administration, KOREDOBU. 24th March, 1969. Kompiem P/R1 - 68/69 was forwarded to you under cover of my WHD714 of 15.10.68. S. M. AFOLEY. District Commissioner.

67-14-36

20th Nov. 1969.

ino District Germinalesson Tentous Righlamic District Missississ

### PAUROL NO. ROUNTAIN S. SON. CO.

Tour rederence 67-4-1 or 7th May 1969s

Report of the last three reports of the first and the second of the second seco

He comments are considered mecemony.

(P.V. HALES)

Got Mr. A.O. Lapu,
Legal Government Assistant,
Sub- Matrict Office,
YALIG, Western Highlands D. Act.

Please note that political education must be a continuing process in all situations with the emphasis on the advantages of lational unity.

### TERRITORY OF PAPUA AND NEW GUINEA

MIN'S

Patrol Report No. 1 of 1968/69 Komplam.

Patrol Personnel

morning the tal

A.O.Lapu. Local Government Assistant.

Constable Bugler. Joshua Rorakon.

and the sage of the special state of the control of the sage of the control of the sage of

Tax Tribunals. Cr. Amai Gr. Minok

STATE OF THE PROPERTY OF THE PARTY AND THE PROPERTY AND THE PARTY AND TH

Cr. Ambi Cr. Tangupai.

Area Potrol

Kompiam Lower Sau and Part of Upper Sau. 

Duration of Petrol 15th of July, 1968 to 30th July, 1968

an extension and actions, reprinted the service of the service of

Objects of Patrol

Kompiam Local Government Council Tax for 1968/69

of say were present of hard and Started in him the

The second of th

The second was believed as the second second

with the applicant at their car head would

### KOMPIAM REPORT OF 1966/69



### DIARY

### Monday 15th July, 1968

Departed at 9.30 for Silim arriving at 11.15. Walked up to the Rest House. People not gathered so word sent out for them to gather tomorrow. Prepared Tax tickets until 7 p.m. Slept at Silim.

### Tuesday 16th July

Started at 9.00 a.m. and finished at 2 p.m. Total Tax collected was \$227.50. This was Ward 1. of Silim. Departed at 2.30 p.m. following the main road to Birip arriving at 3.30 p.m. Slept at Birip.

### Wednesday 17th July

Departed at 8.00 a.m. For Samalimanda by following the new road to Laislam.

Arrived at 9.00 a.m. and started at 9.30 a.m. and finished at 2.30 p.m.

Counted all the money and the total received was \$177.00 This Ward was Ward

3 Of Samalimanda who paid only a dollar each. Returned to Birip and slept.

### Thursday 18th July

Started at 9.00 a.m. on Ward 2 of Birip Council tax and finished at 2 p.m.
The total Tax collected here was \$154.70. All the people of Ward 2 paid \$1.30 each. Departed for Sauanda arriving at 3 p.m. and slept at Saumanda.

### Friday 19th July

Started on the Ward 4 of Saunda Council Tax and finished at 2 p.m. Total Tax collected was \$214.50. All the Ward 4 people paid \$1.30 each. Departed for Aiyuletes at 2.30 p.m. and arrived at 4 p.m. Slept Aiyulates.

### Saturday 20th July

Started on the Ward 5. Council Tax at 9.00 and finished at 2.45 p.m. Total Tax collected here was \$170.30. All Ward 5 people paid \$1.30 each. Departed at 3.15 p.m. and arrived at 415p.m. Kompiam Station. Slept at Kompiam.

### Monday 22nd July, 1968

Departed Kompiam at 9.00 a.m. climbing the steep grade to Paip arriving at 11.15 a.m. Started on Ward 19 Council Tax and finished at 12.30 p.m. Total Tax collected was \$127.00. Started again on Ward 18 Council Tax and finished at 5.P.m. Total tax collected was \$206.00. Both of these two Wards paid \$1.00 each. Slept at Paip.


### Tuesday 23rd July,

Departed at 7.30 a.m. for Kiogai arriving at 8.45 a.m. Started on Ward 20 Council Tex and finished at 1 p.m. Total Tax collected was \$209.00 and started again on Ward 21 Tax and finished at 3 p.m. Total Tax collected was \$92.00. Ward 21 people paid \$1.30 each while Ward 20 paid only a dollar each. Slept Kiogai.

### Wednesday 24th July, 1968

Departed at 8.00 a.m. for Walalam Ward 22 arriving at 11.30 a.m. Hard going down and coming up over River Kowe. Started at 12 noon on Ward 22 Tax and finished at 1.45 p.m. Total Tax collected was \$98.00. Departed again for Leoleu Ward 24. Slept Leoleu.

Thursday 25th July, 1968
Departed at 8.00 a.m. for Labalam arriving at 9.00. Started on Ward 23 first.
Total Tax collected was \$128.00. They all paid a dollar each. and on Ward 25 finished at 3 p.m. Total Tax collected on Ward 25 was \$87.00. Mr. Waugh of Baptist mission Labalam came and paid his Tax too in the afternoon. Slept Labalam.



### Friday 26th July, 1968

Departed at 9.30 for Rurisau arriving at 12.30 p.m. People not gathered so word sent out. All the Tax money from Paip to Labalam were counted and checked against the lax Tickets and the receipts were balanced. Slept Rurisau

### Saturday 27th July

At Rurisau started on Ward 26 Council Tax and finished at 1.30 p.m. Total Tax collected was \$143.00. They all paid a dollar each. Spent Saturday afternoon at Rurisau and slept at Rurisau.

### Sunday 28th July

Departed at 9.00 a.m. for Rum arriving at 130 p.m. Slept at Rum.

### Monday 29th July

Started on Ward 10 Council Tax at 8.45 a.m. and finished at 12 noon. Total Tax collected here was \$210.60. Each person paid \$1. Departed at 12.30 p.m. for Linginas arriving at 2 p.m. Slept at Linginas.

### Tuesday 30th July

Started on Ward II. Council Tax at 8.00 a.m. and finished at 11.30 a.m. Total collected was \$4218.40. All these people paid \$1.30 each. Packed all the patrol gears and returned to Kompiam arriving at 4 p.m.

End of Diary

67-19-00

MEADQUARTERS

KENEDONU

### TERRITORY OF PAPUA & NEW GUINEA

RH:MG 67-1-1 Department of District Administration,
District Headquarters,
MOUNT HAGEN. W.H.D.
7th May, 1969

The Director,
Department of District Administration,
KONEDOBU

### PATROL REPORTS

In reference to your 67-1-0 of the 18th April, 1969.

According to our files these reports were forwarded. However, copies are attached for your records with the exception of Minj 3/68-69.

Mr. Lapu's report was brief, however, as he is a Local Government Assistant, this was accepted.

A copy of Minj 3/68-69 is being obtained and will be forwarded as soon as possible.

S. M. FOLEY OF DISTRICT COMMISSIONER



### TERRITORY OF PAPUA AND NEW GUINEA

# PATROL REPORT

District of WESTERN HIGHLANDS Report No. KOMFIAM 2 of 1968-69
Patrol Conducted by L. B. WARR Assistent District Officer
Area Patrolled WALE-TARUA CENSUS DIVISION
Patrol Accompanied by Europeans
Natives FOUR
Duration—From2./9/19.68to13./9./19.68
Number of Days1.1
Did Medical Assistant Accompany ? NO
Last Patrol to Area by—District Services
Medical/19
Map Reference FOURMIL WARAG
Objects of Parcol 1 CENSUS REVISION 2 INSPECTION BIRIP-LATALAM BOAD 3 GENERAL ADMINISTRATION.
Director of District Administration, PORT MORESBY.
Forwarded, please.
/ // 19 District Commissioner
Amount Paid for War Damage Compensation \$
Amount Paid from D.N.E. Trust Fund \$
Amount paid from P.E.D.P. Trust Fund
nu Sury
Den

67-14-15 18th Pobrumy, 1969. The District Commissioner, Tentern Righlands District POURT RAGNE, Ventern Right PARPOL NO. TOMPTAN 2/68-69 Your reference WENTED dated 22nd January, 1965. I auknowledge with thanks receipt of Aus a Report by Mr. L.B. Warr, Assistant The per, to VALS-ZANUA Gerrus Myluton. A well compiled report, but there so a long delay between the completion of and the submission of the report F Only by regular and pairstaking patrolling of one such as this Sensus Division cur the people becomeged to better their let over though large ale communic development may not, at this mage, pour feasible.

Director.

G.c. Mr. L.B. Warr, Assistant District Officer, Patrol Post, KOMPIAM, Western Highlands District. TERRITORY OF PAPUA AND NEW GUINEA

Telephone

Telephone

WHD730

Wolforma WHD730

The Director,
Department of District Administration,
KONEDOBU.

### KOMPIAM PATROL REPORT No. 2-68/69

Two copies of an area study and situation report submitted by Mr. Warr are enclosed together with comments by the Assistant District Commissioner.

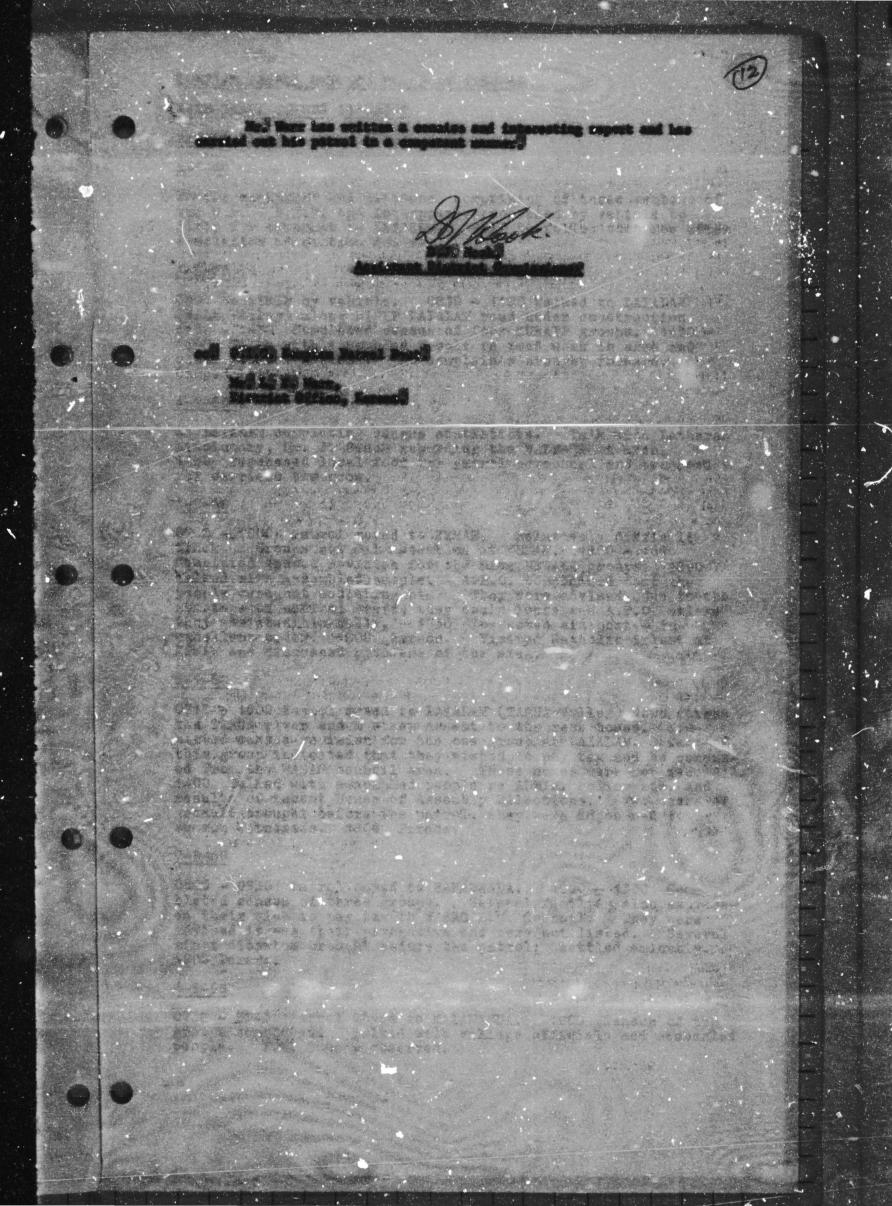
Progress in these backward isolated greas will of necessity be slow. Including in the Kompian Council will be the next Administrative step for the area.

Small economic ventures such as the tea basket activity can only supply a limited return and stimulus to the area.

District Companioner

13 the Mills land agriculture a consider and followership appears and this content data into patient as a competitud actions 67-4-18 Wabag, W.H.D.. District G le Dintrict, Konst His 2 of 1960/50 In accordance with the new proceedure for patrol reporting thechod please find in tripitation a situation report and area study of he Hele-Paren Concus Division by Mr. I. W. Marr, Million Consus figures as also attached lation Distribution and In-As stated by Mry Warr, the decrease in states from 3046 to 3110 was exceed by a signation out of the area of seplate group and the fact that the casess was evaluated to an initial due to lear of books. The probable reason for the signation is the star economic etteration of the area closer to Neugan. Birth and the units was not evaluable so the census was initial? The Valenthous census division still operates quite successfully to the faithi Tultul system, however as New Year states this sern will ably to included in the Respire local Coverment Council in the near As stated there are no schools in the cancer division and the people do not appear canious to could their calidron set of the valley for absention? Both the latheren and Catholic missions here indicated that they intend townshing out into the Stald of character in the future are after the road into the division is completed a future Council project for the eres could be a Friency I Reboth which would be staffed by Adving tendency. This school, together with the two mission projects would be apple to most the division's primary educational mode? As No. Were says, ariculture wise the essuants future of the rays does not look premising. The ecology of the area severely limits this type of development however as in all areas the advent of the vehicular used should note a difference and at least some market gardening could then be encouraged. The case ten bookst industry will provide some form of income, however the market is strictly limited. From that the Warr says their appears to be a certain end at political aptily in the erest This o' shabity stems from the fact that the eres is relatively isolated, the economy is poor and Administration contact is not continuous. I enticipate that this attitude will alter as the economy expands and administrational facilities are improved Please have three copes of the attached patrol map made out attaches to the deplicate and triplicate copies of the report and forward two to this office for our records.

1



KOMPIAN PATROL REPORT NO. 2 of 1968-59

WALE-TARUA CONSUS DIVISION

PATROL DIARY
2-9-63

Patrol equipment and personnel comprising of three members of the R.P. & N.G.C. and Interpreter proceeded by vehicle to Birip for mivement to LAIALAM. Self to follow tomorrow after completion on station duties.

3-9-68

TO to BIRIP by vehicle. 0830 - 1100 Walked to LAIALAM ALE Valley) along BIRIP LAIALAM road under construction. 1130 - 1430 Completed census of four KURAIP groups. 1430 - 1800 Talks with assembled people re road work in area and other general matters. No complaints brought forward. Camped LAIALAM.

4-9-68

It LAIALAM completing census statisticts. Talk with Lutheram Missionary, Mr. J. Geach regarding the WALE-TARUA area. 1430 Purchased local food for patrol personnel and arranged for carriers tomorrow.

5-9-68

0700 - 1000 Patrol moved to KEMAN. Relatively difficult track. Groups not all assembled at KEMAN. 100 - 1600 Completed crusus revision for the five NEWALI groups. 1600 Talked with assembled people. A.P.O. complained that the people were not assisting him. They were advised, due to the shortage of medical staff, they could loose the A.F.O. unless they assisted him fully. 1730 Inspected aid post - in excellent order. 1800 Parade. Visited Catholic Priest at KEMAN and discussed problems of the area.

6-9-68

0715 - 1000 Patrol moved to LAIALAM (TARUA Valley) down across the TARUA river and a steep ascent to the rest house. Completed census revision for the one group at IAIALAM. Part of this group indicated that they wished to pay tax and be censused from the WABAG council area. These names were not recorded. 1400 Talked with assembled people re ADMIN. policy etc. and results of recent House of Assembly Ellections. Two cases of assault brought before the patrol, they were adjourned to summon witnesses. 1800 Parade.

7-9-68

0800 - 0930 Patrol moved to RAKAMANDA. 1000 - 1300 Completed census of three groups. Several families also expressed their wish to pay tax to WABAG L.S. Council. They were advised it was their perogative and were not listed. Several minor disputes brought before the patrol; settled amicably. 1800 Parade.

8-9-68

0730 - 0945 Patrol moved to KAIAMANDA. 1000 Census of two groups completed. Talked with village officials and assembled people. P.M. Sunday observed.



### FATROL DIARY (Continued)

### 9-9-68

0730 - 1230 Patrol moved to KAIAMAS. A stiff climb to crest of WALE-TARUA divide, across a number of spurs and then a steep descent to rest house. Paople already assembled. 1300 - 1430 Completed census for two small groups. Talked with assembled people; no complaints registered. 1800 Parade.

### 10-9-68

0900 - 1030 Patrol moved to PIRIR across the WALE river.
Purchased food for patrol personnel. Censused four groups
(one group at present paying tax to KOMPIAM L.G.C.) Talked
with assembled people. Patrol was asked for an A.P.O. They
were told that medical stuff were short and it was unlikely
that their request could be met. However, the M.C. WABAG
would be advised. 1800 Parade.

### 11-9-68

0600 - 0800 Patrol moved to ARAGULI. Eight large groups to be revised. 0810 Commenced with groups already present. Completed census 1600. Talked with assembled people. 1700 Watched a doubt payment of pigs between the people from KAIAMAS and PIRIR. They requested the patrol to be present to prevent any trouble occuring. 1800 Parade. Heard two local Courts (one assault and one adultery).

### 12-5-68

0750 -0830 Patrol moved to SANGURES. Along a very easy track. People not yet assembl/d. 1000 - 1100 Revised census. One complete group YOUP-PUMAN have migrated to the DPPER SAU Valley. Talked with assembled people re read work etc. Most of them appeared willing to continue with the LAILUAM road. 1800 Parade.

### 13-9-68

0730 - 1200 Patrol moved to BIRIP where we were met by KOMPIAM vehicles. 1330 Arrived KOMPIAM. Fatrol equipment oleaned and stored.

END OF HATROL.

### AREA STUDY

### WALK-TARUA CENSUS DIVISION

The WALE-TARUA Census Division is situated south-east of KOMPIAM Patrol Post and is bounded by the WARAG L.G. Council in the south, and the KOMPIAM L.G. Council in the east, the MARAMUNI Census Division in the wast and the WAPI Census Division in the north. The area encompasses the water sheds of the WALE and TARUA rivers; both rivers flow in a northerly direction, join and then enter the YUAT river.

The area includes mainly steep heavily timbered peaks and valleys (from 2500-8000 asl), with flat level areas practically non existant. The predominent vegitation is dense rain foreal with small scattered areas of kunai grass, delineating old garden sites. The area has a typical midland climate with an approximate annual rain fall of 140 inches.

Acess within Census Division is by walking tracks only, and because of the terrain walking is difficult, although all census centres are not seperated by any great distance. The people in the area including those from the UPPER SAU area have been a natructing a vehicular road from BIRIF (some twelve miles from KOMPIAM on the KOMPIAM WABAG road). The road will cross the SAU river and up the SAU divide and eventually down towards LAIALAM. Most of the road is nearing completion and may be used when the SAU bridge has been constructed.

The rost at KOMPIAM was established in 1998 and since that time the people of the WALE-TARUA area have been visited by at least one patrol per year. Their attitude towards the Administration still seems very good. The Patrol encountered no difficulties in obtaining sufficient food or carriers.

### POPULATION DISTRIBUTION AND TRENDS

During a change of staff at KOMPIAM the entire Census books for the WALE-TARUA Census Division were lost, and during the Patrol a complete new list, using the new forms, was compiled. Due to this fact it was necessary to consider this census in the light of an initial census as it was impossible to obtain accurate information on births, deaths, and migrations.

This census indicates a total population of the Census Division of 3110 (as against 3346 for 1967). The decrease was caused by several factors. One complete group YOUP-PUMAN and a large persentage of the population from LIALAM (TARUA) and RAKAMANDA centers have migrated out of the area; also as new books were compiled as is the case with an initial census, a number of people would have been inadvertantly missed. This no doubt will be rectified by subsequent Patrols.

As stated previously, all census centers are linked by walking tracks only and although the routes are difficult the centers are not separated by great distances.

The Patrol followed route set below:-

LAIALAM to KEMAN 3 hours 30 minutes

KEMAN to LAIALAM(TARUA) 3 hours 30 minutes

LAIALAM(TARUA) to RAKAMAMDA 1 hour 30 minutes

RAKAMANDA to KAIAMAMDA 2 hours

KAIAMAMDA to KAIAMAS 4 hours

KAIAMAS to PIRPIR

1 hour 19 minutes

PIRPIP to ARAGULI

2 hours

ARAGULI to SANGURES

1 hour

SANGURES to BIRIP

4 hours (END OF PATROL)

None of the people in the census division is normally more than 1-2 hours away from their respective census centres.

### SOCIAL GROUPING

There are 31 census groups within the Census Division. They include both lineages and subclans. Those groups in the KURAIP, NEWALL, WASIN, KUKUN, DADOLI and TAGIRAP clans are contained entirely within the Census Division. The remainder are sub-clans and lineages with affiliations into either the WABAG and KOMPIAM Council areas. The language spoken in the area is mainly MAE ENGA although some SAU ENGA is spoken in the north eastern corner. However, there is little difference between the two dialects and both groups have no difficulty in conversing.

As in typical ENGA societies the main operation unit is the lineage; with obligations decreasing as the groups increase, i.e. to sub-clan and clans. However, when any of these units are threatened either overtly or covertly from an outside group or individual the members of the clan will quickly band together. As far as can be ascertained there has never been any form of stable alliances. These alliances have been formed and broken rapidly according to the situation. Fighting has never included large encounters, but mainly amough, hit and run and pay back killings.

Since the Administration influence was felt in the area; fighting has decreased and many of the groups have started to make death payments. One such payment was made between the people from KAIAMAS and PIRPIR in the presence of the Patrol.

As stated previously, many of the groups in the Census Division have strong affiliation and alliances with parent groups in the WABAG and KOMPIAM Council areas, and many of these people voluntarily pay tax to the respective councils.

### LEADERSHIP

The WALE-TARUA Census Division is still under the village official administration with Luluais and Tultuls. In the area the traditional elder leadership is still important. Although many of the young men have been to the coast working as labourers, on their return show little wish to surp the older leaders. There is little opportunity in the area once the young men return to continue working or commence cash cropping. Once their money is lost they must depend again on the traditional system. There are no young men from the area with sufficient education who would wish to question the traditional leadership. Even now there are only 31 children attending a recognised school.

It is possible within the near future that the area could be included in the KOMPIAM Local Government Council (with a lower tax rate) and listed below are possible successful candidates for councillors dependent of course on ward distribution.

### LAIALAM (WALE)

Luluai KANDALA of KURAIP-PIEM a traditional leader with apparent good control of his people. Has good attitude towards Administration and to convictions for offences.

### KEMAN

"Rossbot" ILMAN of NEWALI-ANDAIT. A forceful traditional leader; jailed in 1958 for 6 months for riotous behaviour.

### KALAMANDA

Luluai KANDEN of WASIN-PIBI. Age 35. Possibly the one exception to traditional leadership. He was appointed Luluai after the death of his father. Was jailed in RABAUL in 1958 for riotous behaviour while working on New Britain as a labourer.

### KATAMAS

Luluai IAK. Seems ineffectual, but on present indications could be a candidate.

### PIRPIR

Luluai MAMBAGALI. A strong traditional leader who works closely with all patrols. He also has been convicted of riotous behaviour.

### ARAGULI

Luluai IANGUAI of TAGIRAP A strong traditional and forceful leader who works well with the Administration.

Tultul KUNDUALI of PIPIA. Another strong leader, although younger than most.

### SANGURES

Luluai KIOGAU of TAGIRAP A strong traditional leader. He has several convictions for adultery and stealing.

### LAND TENURE AND USE

As in all ENGA societies, the basic land holding unit is the sub-clan, with the family group holding its land within that area through patrilineal inheritance. Women have no rights to land other than to gardening rights given by her father and later by her husband.

There are no individuals in the area who hold land other than that by traditional tenure. The only alienated land is that held on lease by the two Missions in the Census Division.

There is no shortage of land in the area and the small population has more than enough lend for their subsistance food crops. However, there are a number of disputes over land and land boundaries. These disputes are becomming apparent as the people are attempting to form permanent boundaries. Previously boundaries between the respective groups changed with tribal fighting and the boundary between two groups may have changed numerous times over the years. The people have heard from other areas on the work of demarcation and seemed very interested. They have little knowledge of tenure conversion and would not centemplate such a radical change, although several of the younger agreed that it could be a benefitial step in the future.

Because of the lack of access into the area and the unsuitability of the terrain for each crops, there is consequently little economic agriculture in the area. Only one group at PIRPIR, headed by a Committee man ENEAGALI, has planted approximately 200 coffee trees, of which half are now hearing; this plot is communally owned. The coffee beans are sold to the Baptish Mission near KOMPIAM some two days walk away.

### LITERACY

The WALE-TARUA Census Division has no recognised school within its area. Twenty five male children are attending schools outside the area, two are attending the KOMPIAM Primary T School. The others attend the Baptist Primary T School at SAUANDA (KOMPIAM area) and the Lutheran Irimary T School (AMBUM Valley WABAG area). Four adult males attend the paster training school at the Baptist Mission LYABUS.

It would be highly unlikely that more than 40 adults are literate in either the venecular or pidgin english. However, the people are showing increasing interest in education for their children. They now realise that all employment in the Administration or private enterprise require some standard of education. At all centres visited the people asked that a Primary T School be established in the area. It was explained to them that they had been asked by previous patrols to send their children to the KOMPIAM T. School: so far only 2 children from the area were at the school.

Cnly 2 radios, held by locals, were found in the area; one by a carpenter with the Lutheran Mission at LAIALAM and the other by the aid post Orderly at KRMAN.

### STANDARD OF LIVING

The people in the WALE-TARUA area live in typical highland houses with earthern floors, low thatched rooves and small entrance. The men's houses include two sections, the main sitting area with the fireplace and the sleeping quarters in the rear. The women's houses are normally slightly larger with a mid-section for housing of pigs.

Traditional dress still predominates, although a number of people can be seen wearing shirts, shorts and blouses.

Every male possesses either a steel axe or bushmans knife and are normally carried in their rope belts. Most women now possess small steel spades and knives for working in the garden. These instruments can be purchased at the 2 trade stores now operating in the area. The Lutheran Mission store at LAIALAM in the WAIE Valley and the Catholic Mission store at WEMAN in the TARUA Valley.

The staple diet in the area is sweet potatoe, supplemented with small quantities of cucumber, pendanas nut, and rego. As in most highland areas pig is later rarely and as a delicacy or deremonial occasions. Some tinned fish and meat is purchased from the mission stores, but is too expensive for the average family.

No organised sport is played in the area, however, a form of soccer is played on the two mission stations.

### MISSIONS

Only two missions have establishments in the WALE-TARUL area. The Lutheran Mission (Missouri Synod) has a suropean pastor and his family at LAIAIAM in the WALE Valley. This mission limits itself at present to mainly religious activities, although classes are held in the venecular for day pupils. The mission hopes to commence a Primary T School in the future. A number of local LAIAIAM men are employed as laborers on the station and have been since it was established 5 years ago.

The Catholic Mission have recently opened a station at KEMAN in the TARUA Valley, staffed by one priest. He also limits his activities to religious teaching, although plans to widen his influence, to education and health.

Both missions have numerous local pastors stationed throughout the Census Division, and have good relations between themselves and the people. There is no evidence of any conflict.

The majority of the people living near and around the respective missions seem to identify themselves with that mission. Those in other areas seem evenly divided, although the Lutheran mission, which has been in the area over a longer period, seems the most influential.

It was noticable however, that the people still cling strongly to traditional beliefs; soroery is still blamed on to all unexplained illnesses and deaths.

The people expressed the wish that they wanted rore european missionaries in the area. It seems that the people feel the area can only develop economically with an increase of cur/peans who will consequently increase the amount of capital in their area.

### NON IMPIGENES

Other than the missionaries mentioned, there is no non indigenes activity besides the Administration patrols.

### COMMUNICATIONS

As already stated movement throughout the census division is by walking tracks which link the census centres. The main route into the area is from BIRIP on the WABAG-KOMPIAM Trunk Road. It is 3 hours walk from BIRIP to LAIALAM in the WALE Valley. A road has been constructed from BIRIP to the crest of the SAU-WALE divide, requiring only the construction of a bridge across the SAU river. Unfortunately, much of this road was constructed without proper survey and supervision; one two mile stretch climbs at well over 15° and will only be usable by light four-wheeled vehicles. The writer started surveying a diversion around this section on 5°; the survey

### AREA STUDY (Ctond)

unfortunately was not completed, but the Lesent GIC KOMPIAM was advised. This diversion would greatly improve the road and its use. However, it would not be feasable to commence work immediately, but only should the amount of traffic warrent it. (BIRIP to WABAG sub Dictrict Headquarters - 22 miles; BIRIP to MT. HAGAN 90 miles).

The mountainous terrain and small population of the area will always be limiting factors in any extension of this road further into the Census Division. Before such a road is contemplated, a thorough survey should be carried out.

The Catholic Mission hold a lease on a light aircraft strip, 1 hour's walk from its station at KEMAN in the TARUA Valley. The priest at KEMAN stated that this site was not suitable because of the distance from his station. He wanted an alternative site and suggested one on a ridge just above his station. I feel this site is unsuitable as the grade seemed to be above the maximum allowable. However the patrol was not carrying an abney level and the priest was advised to check before submitting any further application for a lease.

### STAGE OF POLITICAL DEVELOPMENT

The people in the area now have accepted the fact that they will eventually be included in the KOMPIAM Local Government Council and even now a number are voluntarily paying tax. However, most are apprehensive as they feel they would be unable to meet the \$1 tax. It was explained to them that when the time came for them to be included in the Council, they themselves would have a hand in setting the tax rata. Their elected councillors would have a voting right at meetings and they would also be able to voice their opinion at taxpayers meetings.

During this years House of Assembly elections, while the rest of the KCMPIAM administrative area had 80% of the electors voting, the WALE-TARUA averaged only 50%.

The people in the area have good relations with the two missions and all administration patrols to the area are well received. However, the people seem now to be apathetic about their future. They realise that their area is not conducive to economic crop development and feel that their only hope lies in increasing the surepean population in the area.

### THE ECONOMY OF THE AREA

There is very little economic development in the WALL-TARUA area, and prospects for the future are not encouraging. The difficult terrain, the lack of suitable flat land, the small population and poor access are limiting factors, and only some will be alleviated with the completion of the LAIALAM read.

As stated previously one group at PIRPIR has a communal gorden of 200 coffee trees (half of which is now bearing). The parchment coffee is carried two days and sold at the Baptist mission (LYABUS) near the patrol post.

The main source of income into the area is from the young returning from work on the coast (70 returned 1967) with an average of \$50 each.

AREA STUDY (Continued)

The administration spends some \$150 per year in the area for payment of carriers. The two missions would spend an approximate \$1000 (estimate only) for payment if carriers, purchase of local food, building materials and laborers. An aver ge income for the adult males in the area would be \$4.

POSSISILIAMES OF EXPANDING THE ECONOMY

There is little land suitable for economic tree crops, although orfface plantings could be increased which is against administration volicy, and the lack of large flat areas for tea rules out that crop. The area is mainly lower than that required for pyrethrum. Market gardening could be increased, however a market is not available, and the lack of a suitable road net work would also limit its possibilities.

The prevelent feeling amongst the people of the areas that the only possible evenue for an income is through the Highland Labour Scheme, with the young men working on plantations.

The KOMFIAM Local Government Council has started a project to sell cane tea baskets to the Tee Estates in the WAMEN I had a number of WALE-TARUA men have received instructions in the making of the baskets. Cane is available in good quantities in the lower areas of the WAME and TARUA valleys. If the market invreases, this industry will bring a substantial income to the KNETAM area, including the people in the WAMENTARUA Census Bivision.

LLOYD WARR ASSISTANT DISTRICT OFFICER KOMPIAM PATROL REPORT NO. 2 of 1968-69 WAIE-TARUA CENSUS DIVISION SITUATION REPORT POLITICAL The WALE-TARUA Census Division is a non-council area, although the majority of the people have now accepted the fact that they will eventually be included in the KOMPIAM Local Governthey will eventually be included in the KOMPIAM Local Government Council. Their only reservation being their inability to pay the council tax. It was explained to them that they and their councillors would have a hand in setting their tax rate. Although the people have good relations with the missions and Administration, (the Petrol was well received in all centres and had no difficulty in obtaining sufficient food and carriers), and had he difficulty in obtaining sufficient food and carriers the people are becoming a little apethetic and pessimistic about the future. At all centres the village officials told the patrol that their land was unsuitable for cash crops, and the patrol that their land was unsuitable for cash crops, and that their only hope lay in more young men leaving the area to work and an increase of suropeans in the area. Their apethy was shown I feel when, although all areas in the Kompiam Administrative area received the same amount of political education prior to this years House of Assembly election, only approximately 50% of electors voted as against 80% in the remainder of the KOMPIAM area. BCONOMIC There is little economic development in the area. The un-suitability of the rugged terrain for each crops and the suitability of the rugged terrain for each crops and the limited access into the area is not indicative to a prosperous future. A read into the area joining with the WABAG-KOMPIAM Trank read with LAIALAM on the eastern edge of the Census Division is nearing completion. However, without economic development it is not warranted to anticipate extending this road any further further. A number of men in the WALE-TARUA area are making came tea baskets which are purchased by the KOMPAIM Local tovernment Council for sale to Tea Estates in the WAGHI Valley. It is possible that this industry could grow and become a good source of income to the people. At present the largest source of income to the area is from the young men returning from working on the coast with the Highland Labour Scheme. SOCIAL The area is still strongly fragmented into clans and subclans, and disputes between groups are still prevelent. However, there are signs of these disputes decreasing; the Patrol was in the area a death payment was made between two groups. The two missions, the Lutheran mission at LAIALAM and the CATHOLIC mission at KEMAN at present concentrate their activities on religious teachings, and claim a number of adherents. It is noticable however, that the majority of the people still cling to traditional beliefs and ceremonies. Sorcery is still clamed on all unexplained illnesses and deaths.

### STIUATION REPORT (Continued)

The area has no recognised schools within the Census Division although both missions run religious plasses in the venacular.

The Administration maintains four aid posts at LAIALAM (WALE), KEMAN, RAKAMANDA and ARAGULI. The people of PIRPIR asked that a new Aid Post be established in their area. The Patrol explained to them that A.P.O.'s were short and it was unlikely that their request could be met.

LTOYD WARR ASSISTANT DISTRICT OFFICER



### TERRITORY OF PAPUA AND NEW GUINEA

## PATROL REPORT

District of WESTERN HIGHTANDS

Patrol Conducted by .I. R. SMAL	
Area Patrolled UPPER AND LOWER AA SIS DIVISIONS	
Patrol Accompanied by Europeans . G. W.C. C.P.O.	
Natives 4 POLICE 1 INTERPRETER	
Duration—F.om1.8/.1/1969to18./2/19.69 (PROKEN	PERIOD)
Number of Days 25	
Did Medical Assistant Accompany?	
Last Patrol to Area by-District Services. JULY	
Medicat /19/	
Map Reference FOURMIL WARAG AND PATROL MAPS	730/2
Objects of Patrol 1. CARSUS REVISION 2. FINAL SE OUTSTANDIN	G LAND FURCHASES
3. ORGANISE ROAD CONSTRUCTION 4. DISCUSS LAPOLAN AID FOST MI	TH MISCION. 5 GIOVERAL
Director of Native Affairs, PORT MORESBY.  Forwarded, please.	
/ / 19	District Cormissioner
Amount Paid for War Damage Compensation £	
Amount Paid from D.N.E. Trust Fund £	
Anount paid from P.E.D.P. Trust Fund	
Me Sury	3
The	

The District Commissioner,
Festern Highlands District,
MULT HAGN

PATROL NO. KEMPIAN 3/68-59

Your reference WHD 745 of 21st. April, 1969.

I acknowledge with thomas receipt of Annual Census
Report by Mr. G. Tuck, Cadet Patrol Officer to Upper and
Tower San Census Divisions.

A very good first report by Mr. Tuck which indicates that his future reports should be of great interest to this Headquarters. By only comment is that the report was unsigned.

Other matters have been dealt with in respective covering memoranda.

(T. W. ELLIS) Director

c.c.
Mr. G. Tuck,
Cadet Patrol Officer,
Patrol Post,
KOMPIAM
Western Highlands District.

Please note that political education must be a continuing process in all situations with the emphasis on the advantages of national unity.

67.14.27 TERRITORY OF PAPUA AND NEW GUINEA RA.bb Department of District Administration, WHD 745 District Office, MT. HAGEN, W.H.D. 21st April, 1969, Department of District Administration, KONTDOBU. KOMPIAM PATROL REPORT 3-68/69. The report submitted by C.P.O. Mr. G. Tuck, is enclosed.

The report is of a very high standard for a Cadet Patrol Officer and Mr. Tuck is to be commended.

The assistant District Commissioner's comments adequately cover the report.

2416

Our Reference.....
If calling ask for

Mr.

00

67.4.19

Sub District Office

2 April 1969

The District Cuamissioner District Office

# ESORPIAN PARSOL REPORT No 3/68-69

Flage find attached two copies of the above

0

report. The paired has achieved all its objects.

# Polistica Transp

a decrease on provious rigares - this would seem to be and district wide trend.

fustend of 5756 and 1611.

separate cerruspendende as regards entery in Village

# Leadership & Pelitical

dirubtly, the people will met see any system, and the real readers will est 'frent' men, and batter any lask of de as the obvious prime mevels. Only whe the background and lot the Counciller and leaders whip will the leaders emergeducation is just not a matter of she continuing action. Novelepment may as

Communications & Development

DISTRICT HEADQUARTERS 7APR 1969 PR. FILE HIGHEANDS 0.0. 12 Bank, Komplem The District Commissioner District Office MOUNT EAGEN Patrel Report previously forwarded under my 67-4-19. Camping Allewance for approval attached. 67-4-19 Assistant District Commissioner Treasury Form 4 (Reg 36)

TERRITORY OF PAPUA AND NEW GUINEA

THE RESERVE OF THE PERSON OF T

FOR OFFICIAL USH ONLY

### CONTINGENCIES

Departmental Reference No. (GENERAL EXPENSES) Cash Office Registration No. Cash Office Consecutive No. PATROL POST HOMELM Amount Date of Supply or Period of Service Order No. 10 248 69 65 P.O.T. Dollar 6, 7, 0, mai 9, TOTAL Dollars ......cents TOTAL \$ Signature of Claimant FOR DEPARTMENTAL USE ONLY TO BE COMPLETED BY DEPARTMENT C.F.C. or C.F.C. or Subdiv. Regn. No. Div. Item Amount Div. Subdiv. Requ. No. DATE CLAIM RECEIVED BY D.F.O. REGISTERED. FOR STORES.—I certify that the stores included in this account have been received and taken on charge and that the account is correct as regards rates of charge and the faithful performance of the services charged. OTHER CASES.—I certify that this account is correct as regards rates of charge and the faithful performance of the services charged. NOT PREV. PAID. EXAMINEL... B.C. ACTION. Person Incurring Expense Person Licurring Expense Date. Date CERTIFYING OFFICER.—I certify that this account is correct within the meaning of Section 36 of the Treasury Ordinance 1951-1965. RECEIVED this. .19..... .Dollars the sum of ... cents

Certifying Officer

Signature of Recipient

Witness

Cheque No..

Govt. Print.-18191/6.66.-200,000.

CONTINGENCIES

I certify that this officer estually campet out on the days shown and that no cook or mensing facilities were excitable.

The sent Section is

L. F. Smalley On L. G. Rome G. Ma

Sub District Office. File: 67-1-1 WABAG, Western Highlands District. 4th January, 1969. The Officer-in-Charge. Patrol Post, KOMPIAM. Patrol Instructions - KOMPIAM Patrol No. 3 1968/69. Upper Sau and Lover Sau Census Divisions. Please proceed on patrol as discussed with you

on or about 14th January, 1969. Take Mr. G. Tuck with you and train him in general field duties and patrol proceedure. At the completion of the patrol, Mr. Tuck, C.P.O. could be given the task of writing the Patrol Report under your supervision and

guidance.

The objects of the patrol are as follows:-

1. Carry out a Census Revision of the Upper Sau and Lower Sau Census Divisions and submit separate sets of Census statistics in triplicate to this office. The Director has advised that in future be wishes the groups consused to be listed on the Village Population Register in alphabetical order as in the Village Directory and spelling is to be exactly the same as in the Directory.

2. Carry out any Land Purchases or Investigations outstanding, in the area patrolled.

3. Organise and supervise and road maintenance work necessary in the two Census Divisions, and organise work on road construction on the LATALAM and LAPOLAM roads, pointing out to people the economic necessity for roads in their area. The Agricultural Department will not carry out any intensive agricultural development programme in areas are apprised by roads. not serviced by roads.

4. Discuss the matter of the Aid Post at LAPOLAM with the Baptist Missionary in charge there, and advise him of the Kompiam Council's attitude towards same, as requested in his letter addressed to Mr. Warr of 33/7/68. Mr. Warr did not have the opportunity of visiting Mr. Brown prior to his departure on leave . Kompiam.

5. Attend to any other general administration duties that may arise in the course of the patrol.

Please advise by telegram the actual day you leave the Station on patrol.

At the completion of the patrol, please submit a Patrol Report and Area Study on the joint area patrolled, in accordance with the new proceedure for patrol reporting.

Assistant District Commissioner.

KOMPIAM PATROL PRPORT NO. 3 of 1968-69 UPPER AND LOWER SAU CENSUS DIVISIONS PATROL DATRY 18-1-69 Departed KOMPIAM 0900 with four members of the R.P.& N.G.C., one interpreser and carriers. Walked to BIRIP and inspected bridges and culverts on the way. Arrived at BIRIP 1400 hrs. and went to SILIM turnoff by vehicle. Arrived 1430 hrs. Commenced walk from road to SILIM rest house at 1530 hrs and arrived at 1600 hrs. Camp set up. 19-1-69 Sunday observed at SILIM. Mr Smalley, oic, arrived to take charge of patrol at 1045 hrs. Census emrmenced 1115 hrs and concluded 1400 hrs. Mr Smalley resrd minor disputes until 1800 hrs while I compiled cousus statistics. Parade 1800 hrs. 21-1-69 Departed SILIM at 0745 hrs. Travelled by car from SILIM turnoff to BIRIP from 0815 hrs to 0845 hrs. Walked to SAMALINALDA, arriving at 0935. Census completed at 1:45 hrs. Mr Smelley heard minor disputes during an after census. Departed 1200 hrs. and arrived at BIRIP rest house at 1245. Compiled sensus statistics. Parade 1800 hrs. 22-1-69 Census at BIRIF conducted between 0915 hrs and 1100 hrs. Mr Smalley heard minor disputes and I compiled census ctatistics between 1300 hrs and 1612 hrs. Parade 1809 hrs. 23-1-69 Departed BIRIP on foot at 0800 hrs for SAUANDA Rest House. Arrived 0825 and census conducted between 0930 hrs and 1100 hrs. Mr Smalley heard minor disputes and I compiled census statistics from 1300 hrs to 1620 bis. 24-1-69 Departed on foot for Alyuletes Rest House at 0800 hrs. Arrived 0915 hrs, census conducted, minor disputes heard, and census figures attended to from 1315 hra to 1545 hrs. Parado 1800 hrs. 25-1-69 Mr Smalley and myself departed for KOMPIAM by vehicle in morning. Saturday observed in KOMPIAM 26-1-69 Sunday observed in KOMPIAM. Returned by vehicle to ATYULNIES and patrol departed on foot for PALP at 0930 hrs. PAIP was reached at 1145 hrs. Camp set up. Parade 1800 hrs. Census commenced at 1000 hrs and concluded at 1300 hrs. Mr Smalley heard minor disputes and I compiled sensus statistics. Parade at 1800 hrs. Departed PAIP at 0940 hrs and arrived KIOGAI Rest House at 1190 hrs. Census concluded, disputes heard, and census figures attended to until Departed KICGAI at 0820 hrs . The KWOIA River was reached at 0920 hrs. Arrived at WARTALAM at 1140 hrs. Census commenced at 1215 hrs. Mr Smalley departed for LARALAM at 1300 hrs and inspected the area to determine the

### PATROL DATRY (Continued)

masibility of constructing a road. I completed census at 1/25 hre. and departed at 1335 hrs. I arrived at LEOLEO at 1403 hrs., conducted census between 1420 hrs and 1503 hrs, and departed at 1517 hrs. I arrived at LAPALAM at 1615 hrs. Parade 1800 hrs.

31-1-1969

At LABALAN. Census conducted between 0904 hrs and 1115 hrs. I compiled census statistics between 1330 hrs and 1645 hrs while Fr. Smalley heard minor disputes. Parade 1800 hrs.

1-2-1969

Observed at LARALAM.

3-2-1969

Departed LARALAM at 0735 hrs, errived at bridge over SAU River at 0309 hrs, and reached top of mountain range at 0943 hrs. Stopped at 0948 hrs and waited for the slower carriers. Carried on at 1026 hrs. Arrived at INBRIK at 1214 hrs and took shelter from rain. Departed at 1232. Arrived KOMPIAM at 1325 hrs. Actual walking time 4 hrs 52 minutes.

3-1-1969

At KCAFIAM. General office work.

4-2-1969

Departed KUNTIAN for LEMBIEM at 0830 hrs, the police and corriers having departed the day before. The vehicle had little trouble on the as yet uncompleted road and arrived 0930 hrs. Vehicle returned to KOMPIAM. Mr Smalley completed first half of census and I completed second half. Finished at 1130 hrs. I compiled census statistics from 1135 hrs to 1230 hrs, and from 1300 hrs to 1545 hrs while Mr Smalley had discussions with, and heard minor disputes of, the people. Inspected new road from 1600 hrs to 1700 hrs. Farada 1800 hrs.

5-2-1959

Departed LEMBTEM on foot along road for WINAKCS at 0755 hrs. Arrived 1015 hrs. Actual walking time 1 hr 53 minutes. Commenced census at 1045 hrs and stopped at 1115 hrs due to rain. I compiled census figures from 1300 hrs to 1645 hrs while Mr Smalley heard minor disputes and had discussions with several Councillors.

6-2-1969

Consul resumed at 0845 hrs and completed at 1018 hrs. Departed on foot for WOIPAGAM at 1031 hrs. and arrived at 1156 hrs. Mr Smalley heard minor courts and had general discussions with people after the consus for their particular lineage was completed, while I conducted census between 1215 hrs and 1352 hrs. Fatrol departed for KOMPIAM at 1405 hrs and arrived at 1500 hrs.

7-2-1969

At KOMPIAM. General office work.

8-2-1969

Coserved in KOMPIAM.

9-2-1969

Observed in KOMPTAN.

10-2-1969

At KOMPIAN. Office work from 0745 hrs to 0835 hrs. Petrol departed at 0855 hrs on foot for KAIPORES and arrived at 1040 hrs. Letual walking time 1 hr 12 minutes. Census conducted from 1110 hrs to 1155 hrs. I compiled census figures from 1230 hrs to 1730 hrs while Mr Smalley heard minor disputes.

11-2-1969

Departed KAIPORES at 0740 hrs and arrived at LINGINAS at 0940 hrs. Actual walking time 1 hr 43 minutes. Census conducted between 0948 hrs and 1200 hrs and I compiled census Figures from 1300 hrs to 1615 hrs. Parade 1800 hrs.

12-2-1969

Mr Smelley departed for KONPIAN due to impending visit of Superintendent

(12)

#### PATROL DAIRY (Continued)

of Pclice, leaving myself in charge of patrol. Patrol departed LINGINAS at 0748 hrs and arrived at RUM at 0950 hrs. Actual walking time 1 hr 40 minutes. Commenced census at 1013 hrs and completed it at 1223 hrs. Compiled census figures from 1318 hrs to 1610 hrs.

13-2-1969

Departed Auri at 0807 hrs. Crossed bridge over SAU River at 0904 hrs and at 0920 hrs, after all carriers had crossed, began arducus eliab to RUNISAU. Arrived at 1223 hrs. Actual walking time 3 hrs 8 mimutes. Compiled census figures from 1330 hrs to 1625 hrs. Parade 1800 hrs.

14-2-1969

At RURISAU, Compiled census figures from \$25.5 hrs to 1000 hrs. Census commanded at 1100 hrs and completed at 1250 hrs. Compiled census figures from 1400 hrs to 1655 hrs. Parade 1800 hrs.

15-2-1969

Departed RURISAU at 0847 hrs. Reached suspension bridge over the SAU River at 1031 hrs. Waited at bridge for the carriers to cross over. Departed bridge at 1121 hrs and arrived at LINGINAS at 1443 hrs. Actual walking time 3 hrs 57 manutes.

16-2-1969

Departed LINGINAS 0925 hrs. Reached the top of the mountain range at 1031 hrs and reached the road to KOMPIAN at 12.4 hrs. Arrived at KOMPIAN at 1317 hrs. Actual walking time 2 hrs 47 minutes.

17-2-1969

At KOMFIAM. General office work.

18-2-1969

Departed KCMPIAN at 0815 hrs for IMAP. Arrived at 0829 hrs. Commensed census at 1000 hrs and completed it at 1335 hrs. Returned to KCMPIAN Patrol Post. Commenced census at Patrol Post at 1430 hrs and finished it at 1500 hrs.

Patrol stood down.

KOMPIAM PATROL REPORT NO. 3 of 1968-69 ND LOWER SAU CENSUS DIVISIONS SITUATION REPORT POLITICAL 'improve their lot'.

These two Census Divisions have now been under a Council since 1966. Their second elections will be held on May 5th of this year. As et, the people and especially the Councilors are confused politically, and although realistic about their economic shortcomings, have little idea of how to

KOMPIAM is situated between three fairly wealthy, go shead areas; BATYER RIVER, WAPENAMANDA and WABAG. The people have easy access to these areas and can see for themselves how much better off these other people are, economically and socially, compared to themselves. This realisation has manifested itself in a gemine desire to get ahead and improve their own area. In paragraph two, under the heading of 'NATIVE AFFAIRS', Patrol Report No. 2 of 1966/67, Mr. Glover states that the people are working with a will on two new roads as a first stage to improving their lot. However, today, for the first time, the people are beginning to realize just how much work is needed to improve their area, I noticed, therefore, on this patrol, considerable apathy towards any ideas involving possible new sources of income. A main source of trouble comes from returned indentured labourers, mainly young men . These men have been a constant source of trouble, mainly in the densly populated areas between LEMBIE and RUM near the lower LAI.

Their refusal to co-operate in any form of work, such as roads maintenance and agricultural projects, coupled with poor leadership from some Councilors must have an adverse effect on the area. However, I feel that this may be a stage, what I call 'the inbetween stage'. A transition from primitiveness to sophistication. There is still a great deal of jealousy between the natural leaders, those with wealth and prestige, and the new, comparitively younger Councilors. This I know will eventually resolve itself, however, again we have an unsettling situation in most of the villages. Councilor NAPIO from WAIPAKAM was recently involved in a power struggle with themstural leaders, which actually aplit his line in two. Basically he was afraid of losing the forthcoming elections and feeling insecure tried to stop all road work in his area, and enhance himself in the eyes of his people by being a strong man. Another leader in his clan went against this, possibly steing his chance. The situstion was overcome by giving Councilor NAPTO more responsibility in the Council and in various projects in the area. He has become one of the more progressive men in the area, with good cattle interests and two well run trade stores.

From time to time I will expect pore upheavels at village level, but I believe that this is only frustration at not 'getting there' fast enough. There is a will to work but they need definite direction from this department and Agriculture.

Ian F. Smalley

#### ECONOMIC

There is an amount of economic activity in the area but it is rather limited. There is suitable land for cash crops and cattle projects but use will be made of it only if the people are given guidance and if an organised transportation and marketing system are introduced,

The proposed KOMPIAM to PAIP and KICHAI road and the KOMPIAM to LABALAM road will open up the places in the area with the greatest economic potential, and the KOMPIAM to WAPENAMANDA road will offer an alternative outlet to that of the KOMPIAM to WARAG road.



#### SITUATION REPORT (Continued)

#### ECONOMIC

The main sources of income at present are the making of tea baskets, working for, or selling supplies to, the Administration personal and Missions, and working outside the KOMPIAM area and returning with the money earnt. None of these is providing a sound and prospering economy.

#### SOCIAL

The area is peopled by groups who have, on the whole, settled down to a more peaceful way of life than that enjoyed by their predecessors.

There diet now includes some imported crops and more protein than was formerly consumed, which has improved their health considerably. There is a small hospital at KOMPIAM, a number of Aid-Posts in the outlying areas, and medical services organised by the Baptist Mission, which have also helped to improve the people's health.

The Missions teach their religious ideas and also help in the socular education of children and adults. There are a number of schools in the area, where some 288 males and 42 females recieve regular trition.

Graham Tuck C. P. O.

54

PATROL REPORT KUMPIAM- 4-68-69 P.G. Whitehead KOMPIAM

67-14-25

16th April, 1969.

The District Commissioner, Western Highlands District, MOUNT HAGE.

# PATROL NO. FONDTAN 4/68-69

Your reference WHD743 of 10th April, 1969.

I acknowledge with thanks receipt of Special Report by Mr. P.G. Whitehead, Assistant District Commissioner, to Part of Lower SAN Consus Division.

A routine patrol which calls for no further

At is noted that Mr. Whitehead omitted to

(T. V. ELLIS)

Mrector.

Assistant District Commissioner, Sub-District Office, WABAG. Western Highlands District.

Please note that political education must be a continuing process in all situations with the emphasis on the advantages of national unity.

16/



67.14.250

#### TERRITORY OF PAPUA AND NEW GUINEA

Telegrams. RA. bb
Our Reference. WHD 743
if colling ask for

Department of District Administration.

District Office,

MT. HAGEN, W.H.D.

10th April, 1969.

The Director,
Department of District Administration,
KONEDCBU.

LOMPIAN PATROL 4 68/69.

Seport submitted by Mr. Whitehead, Assistant District Commissioner of a patrol in the Kompiam area is enclosed.

The completion of the Kempiam-Wapenamanda road has high priority on the Rural Works Programme and when this is done it is possible that the general area will benefit from increased economic activity. The extension of Wase vegetable marketing facilities to the area will be the greatest initial benefit.

S. M. FOLEY.

District Commissioner

16/4

Sab District Office WARAS W.H.D. 1 April 1969 The District Commissioner District Office MOUNT RAGEN EONPIAN PATROL No 4/1968-69 Please find attached two copies of the above report, and claim for comping allowance. Main purpose of the patrol was to familiarise myself with the area, inspect read upgrading and construction. " Could two sum prints of the map be returned in due course, please. CC OIC KOMPIAN

# TERRITORY OF PAPUA AND NEW GUINEA

KOMPIAM PATROL Ne 4 19 68/69
WABAG SUB DISTRICT
KOMPIAM LOCAL GOVERNMEN T COUNCIL
Peter G. Whitehead
Assistant District Commissioner
Accompanied by:

Ian Smalley, OIC Kompiam
Two members R.P. & N.G.C.

24th March to 27th March 1969
Four days duration
Last Patrol: July 1968
Objects:

General inspection Kompiam area
Inspection of roads, upgrading and construction
General administration and contact

Population: 8,000

Map Reference: Fourmil Wabag Milinch Wapenamanda

Village Population Register not enclosed.

#### PATROL DIARY

MARCH 1969

Monday 24th: Depart Wabag per rehicle 1.30PM.

Discussion with Mr D.Vincent EMA at BIRIP
2.30 - 3.00PM, re conduct of leprosy patrels.

Arrive Kompiam 6.00PM after inspecting
road and bridges en route.

Station Inspection.

Discussion with Mr K.Green re Adult Literacy
Courses and Community Education.

Overnight KOMPIAM.

Tuesday 25th Depart Kompiam per vehicle 9.00AM along Kompiam/
Wapenamanda Read.

Via WINAKOS to YAMANDA along new read. First
vehicle to travel to YAMANDA. Arrive 9.30AM
Discussions with Primary T School Teacher John Ingle
and Aid Post Orderly Lipita Pean. Inspection of
Aid Post (12 sick) and School, and talk to students.
Walk to LINGINAS over partly completed read, 1thrs,
arrive 11.10AM. Walk to RUM 1hr 20 minutes.
Discussions with Councillors, Committees, Aid Pest
Orderly and others.
Inspection of Aid Post and Adult Reading Center.
Various minor disputes.

Wednesday 26th Depart RUM 7.37AM along new road until 7.50AM
when followed old road along ridge to LINGINAS
until 9.10AM, Followed new road to trade store
until 10.00AM, Discussions re.re-routing of road.
Followed new road from 10.10AM to D.37AM. Further
Discussions. Followed route of new road 10.52 to
11.47 when again reached road head at YAMANDA.
Further Discussions. Viewed Baptist Mission air
strip and school site (MAMANDA) and possible areas
for cattle projects. YAMANDA affords views of entire
Lower Lai River, Baiyer River, Lower Sau River and
Lower Jimmy River.
Minor disputes.
Return to Kompiam. Station Inspection.

Thursday 27th Complete Station Inspection. By vehicle to Wabag, inspecting Birip/Laialam Road and SAU bridge, and Catholic Mission sawmill. Arrive Wabag 11.45AM

# ROADS AND BRIDGES KOMPIAM AREA

In recent years considerable concentration and effort has been placed on roads in the Kompiam area. The people have been willing to agree that their area cannot develop without reasonable communications. Due to the steep and broken nature of the terrain, the construction of roads has been difficult, and their construction had only been possible because of the co-operation of the people - the limited funds provided by the Administration have been little more than a sep.

Road work has been divided into three fields:

- a) Upgrading of Kompiam/Wabag Road
- b) Construction of a three ton capacity road to Wapenamands
- c) Construction of access roads from BIRIP to LAIALAM and from WINAKOS towards LABALAM via WAMANDA and RUM.
- a) Kompiam/Wabag Road upgrading has proceeded well. Many corners have been removed or widened, and the road has been resurfaced. Most bridges have been replaced. It is now possible to take a three ten truck with safty almost to Birip. (A three ten truck has been to Kompiam recently, but thi) would not be recommended at present because of the safty factor). It will most likely be necessary to re-route the road near Birip to avaid two hairpin bends and some steep descents. The only other remaining problems with this read are:
  - i) Bridge decking and bridges the road goes mainly through grass lands with little timber, and it will be necessary to expend more on sawn bridge decking and to pay more for good bridge logs (or prevail on PWD to supply iron culverts and bridges).
  - projuding cute the road. Attempts have been made over the years to fire these, but it is obvious that they will have to be blasted up with PWD.
- construction of the Wapenamanda/Kompiam Road within the Kompiam administrative area has been completed for some time, with the exception of a very large rock outcrop near the NINIMB River. Again it will be necessary to blast this rock. Efforts by the local people have not succeeded in denting this outcrep. The NINIME River has not been bridged, but because of the timber supplies should not be difficult, despite the size. Elsewhere on this read bridges are again a problem, because of the shortage of good suitable timber small bridges which with very little traffic. The road has been well gravelled construction with of the Wapenamanda section is proceeding roder supervision.
- c) Access roads to LAIALAM and to LABAVAM have been under construction for 10 years. In many cases local enthusiasm has resulted in short sections of 10ad, built with little or no supervision or advise, which are unsuitable because of the steep grades or poor location making it impossible to link the various sections.

Mr Smalley, OIC has made determined efforts to complete these long outstanding roads, with good results. The main problem is that, due to the long period over which the people have been involved in these roads, the people are loath to go to any great I bour to re-route the roads they just want to finish them as quickly as possible and be done with them.

The BURIP/LAIALAM Road is completed except for gravelling and the 75° bridge over the SAU River. Bothw these projects currently being undertaken. This road is steet, and will remain a four wheel vehicular road - but will provide sufficient access for the development which can occur in the WALE River area for many years.

The read towards LABALAM from WINAKOS is now open as far as YAMANDA. It will be possible to complete the section to the main ridge to MAMANDA within 1 - 2 months. The read to YAMANDA is a most fully surfaced. Unfortunatly there is a steep drop into YAMANDA. This will limit the leads that can be taken from this potentially rich area. The people realise that the road should have followed another but more longer route, but no effort will be taken to re-route the read until development of the area makes it necessary. Concentration is being placed on ensuring that the extension of the road towards LABALAM is along the best possible route so that there will be no need later to re-route what will be mounted on Monday 31st April, which will construct up to foot wide tracks along the best route.

There is a section of about one mile from YAMANDA which is currently under construction which will link with a two mile section of constructed road which will bring the road head to the trade store on the main ridge above MAMANDA. From the trade store to LIMGINAS a road has been constructed, but most of it is far too steep. It would seem that this section was pegged at least once, but that the local people did not follow the pegs in order to avoid rock and steep nill sides which would entail some hard work.

From LINGINES to RUM the read will fellow a ridge for the most part. The old Councillor for RUM had constructed some two to three miles of read, but again it is far tee steep. A section of about one mile leading into RUM, over easy country; has been very well constructed and gravelled.

From Labalam a graded walking track or motor cycle track max is under construction towards RUM. When necessary, this could be opened to take motor vehicles.

The abovementioned patrol will build a 4' graded track to LINGINAS and possibly onto RUM from the trade store on the MAMANDA ridge. Actual vehicular road construction will depend mainly on the enthusiasm of the local people - they have been involved in road construction for almost six months, and their desire for a break is understandable, in fact necessary.

This road ranks high on the priorities for Rural Development Funds. The people have made a considerable effort, and the economic potential is good.

There is some pressure for the construction of a road from the Council House at Kompiam to KIOGAI via PAIP. There is some economic (cattle) justification for this road, but the people have been told that no financial assistance can be given. At this stage (after the completion of the LINGINAS/RUM gradings) no more than a graded track along the possible route will be constructed. If interest and enthusiasm remains, this graded track could be opened in say, a years time.

#### SITUATION REPORT

- a) Political:
- 1) Local Government:

Understanding of local government is rudermentary. It is being understood that Councillors are somewhat different from Lulais and Village Officials, but it is not sure just how different.

The recent decisation of the Kompiam Council to double the tax rate is gratifying, in that the extra income may enable the Council to carry out more projects which will give the people a greater return for the tax payments.

Council Elections are due in May, and the results may be of some interest, as many of the present Councillors are obviously only figure heads, 'put in' to find out what it is all about.

Baskically, Council programme is to expand the economic hasis this year (pig, poultry and cattle projects, and a tractor to assist partly with road gravelling, partly with marketing), to carry out some environmental sanitation, and then in later years provide perminant aid posts which will spread examples of Council expenditure throughout the frea.

### ii) House of Assembly

The functioning of the central government is even less understood. The local mamber is from the related but never the less different Baiyer River area, and is regarded by some with some suspixeion. He is at present on a visit to Australia, and may through his experiences be able to draw greater attention as well as imparting greater knowledge. He has made some visits to the Kompiam area, but many claim that he tells them rather than listening to them. He is ware of this, and intends to point out that he knows of, and is attempting to fulfill their desires for an Agricultural Officer, more road maintenance funds and greater economic development. He intends to claim that the posting of a second D.D.A. officer was mainly his doing, which may give poiltical rewards and eventually help increasing awareness.

Political education is continuing. One benefit of 'road patrols' which remain in an area for some time is that closer contact can be gained, and complex subjects such as politics can be discussed in greater depth.

- b) Economic
- 1) General development:

Economic development of the Kompiam area is limited. This is partly due to the terrain, partly due to the altitude, but largely due to the fact that the area is a badwater, with the problems of marketing and access. Due to the great variations in altitude, no one type of crop is suitable to the entire area, or even one part of the area, so that reather than depending on the example of one area te overflow to another.

Coffee grows very well in the lower areas. Pyrethrum grows well in the higher areas. Peanuts were planted extensivly a couple of years age. With all crops there have been marketing problems, and also the people laim that there have been drops in prices with them all, so that they are not now greatly interested in them.

The people know that they can grow very good vegetables. WASO Ltd of Wapenamanda is interested in entering the area (when the Wapenamanda/Kompiam Road is open) to purchase potatoes, and tropical vegetables (in the Yamanda/Rum area). Thus this very efficient marketing organisation will be in contact with the majority of the population. It will be necessary to introduce improved quality quality seed, and better growing methods, but WASO Ltd are very selective in their purchases, which provides the incentive to grow the Dest.

The people are also awars that they have some very good cattle country, for instance at RUM and below YAMANDA in the MAMANDA area. The Council intends to start breading or acting as a supply link for pigs, poultry and cattle. Near Kompiam is a farmer with two steers, and a grassed fenced area capable of five or six head. The OIC Kompiam is going to recommend him for a bank loan to purchase more head. As he is near the station it will be possible to keep a close watch on him to ensure his success.

At RUM the possibility of a bank loan to purchase cattle was discussed - the need to pay for and construct fencing and plant improved grass before applying for a lean, as well as the need to agree to usage rights is understood. DASF is being approached to see if they can train one or two men in cattle for up to six months, and the abovementioned read patrol will check to see if in fact the capital for fencing etc. is available within the village, and supervise available at RUM, and more could be turned over to cattle. One or two successful projects of this nature may be the basis of future development in this field.

The Council employs 3 labour which are under the direction of DASF, as it is not clear if these are always employed in extension rather than cutting grass as the Kampiam DASF center, they will be required to report to the monthly Council meetings on their activities.

Extensive area for DASF at Kompiam is not available, but 5 - 20 acres has been offered 10 minutes from Kompiam for use as an extension centre, and this is being taken up with DASF neadquarters.

e) Social

All Aid Posts inspected by this patrol were in very good order, well attended, and obviously appreciated. In recent years there has been a lack of P.H.D. patrols, but there is the intention the introduce regual ar leprosy patrols which could no doubt also supervise and oversee the general situation.

Law and Order is generally good. Land, women and pigs are the main causes of disputes, but land is not as great a problem as in the Wabag area. In fact, compaired with Wabag, disputes are not as serdous in Kompian.

Administration contact and services is limited, due to staff and access problems. Askide from the continual demand for greater economic development through cash cropping, the general situation seems good. There are no manifestations of cults or other unrest. Now that reads have almost been completed to the stage where much better internal and external contact is possible, greater Administration ephasis will be placed on economic projects.

There are them four Primary T Schools in the area - two Baptist Missien (Labalam and Sauanda), ene Administration (Kompiam), and one at YAMANDA controlled by the Council.

The Baptist Mission runs a subsidised adult literacy scheme, which aims to make the people literate in Pidgen (and via the material used, give then a wider appreciation or general subjects including economic and political). The scheme is overseen by Mr K.Green who is employed by the Mission, who obtains a subsidy from the Council (\$1,000 pa.), which is subsidised by the idministration. There are approximatly 20 reading tentions in Tarious stages of completion and activity. centers' in Jarious stages of completion and activity.
At these centers 3 one hour instruction classes are held each week. The Education Department is apparently not satisfied with the scheme at present, mainly because attendances are below those estimated. This is partly due to the lack of construction of some 'reading centres', the lack of enchouragment by Councillors (both facts will be brought before the next Council meeting), the heavy concentration on road work which has reduced available time (this is now easing off), the low rates of allowances to instructors (about which little can be done); and the impending six months absence on leave of Mr Green (the Mission is sure that it will obtain a replacement, but has not yet actually found one). The matter of chtaining radio sets for each 'reading centre', and other forms of prestige such as certificates etc, is being investigated. Because this is the only scheme on this scale of its type in the Territory, and because the area is so short of literates, it will be a pitty if it is not given a greater trial period and is forced to step because of the lack of the \$1,000 pa subsidy.

The Lutheran Mission and the Catholic Mission are both represented in the crea , but only recently, and concentrate mainly on building up a religious base. The Baptist Mission is the best established, but not highly regarded because of the shortage of finance.

The Baptist Mission intended to start construction

of a 2,800' airstrip on 68.5 acres lease at MAMANDA, in 1968, but no action has been taken yet. It is intended to build a central paster training centre with approximatly 60 students, and also to cater for lay students on a raral vocational school basis. Most of the land would be used for catha, and there are large areas near MAMANDA which would be suitable for cattle.

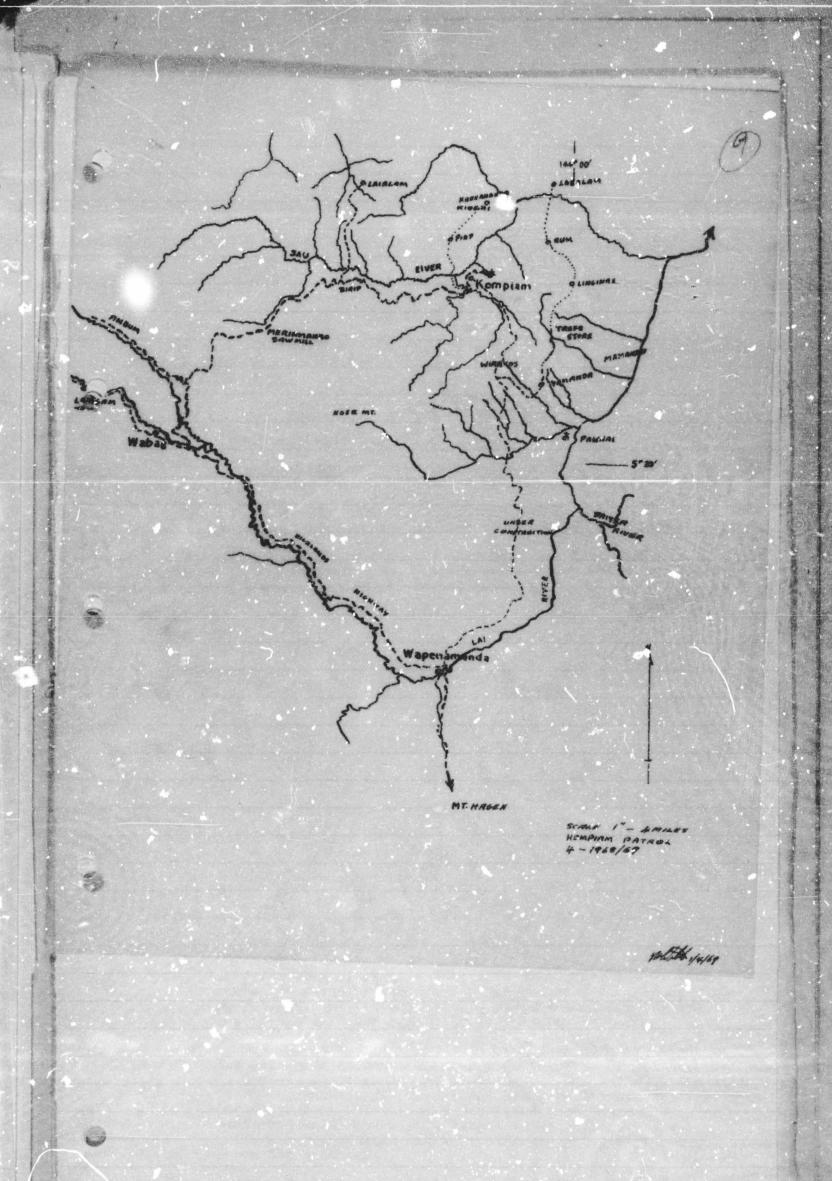
#### d) Miscellaneous:

### Summary

For many years it has been recognised that communications (ie roads) have been the main problem for the Kompiam area. Over the years various attempts have been made to evercome this problem, and recent concentrated activity should provide a reasonable level of access.

With the completeen of the present programme of construction, it is intended to reduce the level, of activity in this field, and concentrate an economic development so that the expected (by the people) results will have a reasonable chance of development fruition. On the degree of development will depend any future read developments. Economic development will be encouraged by inducing base and DASF to make use of the reads and establish buying points, and by developing one or two pilot cattle projects attempting to ensure by close supervision that they succeed. Local Government concentration on poultry and pigs, as well as on education and aid posts will take care of matters closer to home. Political education will continue throughout the area. No startling results are expected, but some increased development should be possible.

P.G. Whitehead Assistant District Commissioner



.

7th July, 1969.

The District Commissioner, Western Highlands District, MOUNT HAGEN.

# PATROL NO. KOMPIAN 5/68-69

Your reference WHD 752 of 17th June, 1969.

I acknowledge with thanks receipt of Special Report by Mr. G. Tuck, Cadet Patrol Officer to SAU Census Mivisions

It is a pity that there are some rather bad grammatical and spelling errors in this otherwise good report.

It is unfertunate the TV unit has not been more successful in the Kompies Area, however out staff have given more than reasonable assistance to the unit.

Mrector.

G7. 14-36

District Office,
MT. HAGEN, W.H.D.

17th June, 1969.

WHD 752. RA.bb

KONEDOBU.

simulating 2



The Director,

Department of District Administration,

KOMPLAN PATROL REPORT 5-68/69.

The attached report and confidential mome from the Assistant District Commissioner. Wabag, refers.

The difficulties experienced with the film unit result mainly from a complete inability of the unit members to appreciate Territory conditions. There was not a chance of any of our patrols or officers assimilating the conditions the unit required complete - i.e. completely primitive people and scenery available for filming from an armchair.

apart from the possibility of some bad nublicity, the matter should be forgotten. The unit is still working in the Highlands and has not made any complaints to this office.

Dor your mounters

Jumes

- 1711

Adjust of on a short

S. M. FOLEY. S District Confissioner.



# TERRITORY OF PAPUA AND NEW GUINEA

Telephone

CONFIDENTIAL

Telegrams

Our Reference 57 . 4 . 21

If calling ask for

if calling a

Department of District Administration,

Sub District Office WABAG W.H.D.

18 April 1969

The District Commissioner, District Office, MOUNT HACEN

> KOMPIAM PATROL No 5/68-69 UPPER SAU ROADS

NATIONAL CITIES BROADCASTING CORPORATION - FILM UNIT.

Please find attached ratrol instructions and report on the above patrol. As you can see from the report, the patrol was unable to carry out the main objects - xinspection of completed sections and survey of problem areas of road YAWALIMANDA / LINGINAS.

At the request of the OIC Kompiam, I visited Kompiam on Thursday 17th April to investigate the situation as regards the National Cities Broadcasting Corporation film unit. Basically it can be stated that confusion rains, that the film unit is frustrated in being unable to obtain what it wants, that possibly the unit is not clear on just what it does want, and that undue demands are being placed on DDA staff at Kompiam, and on the OIC's wife.

The aim of the unit as I understand it is to film native life as it was prior to contact. If this was the aim Kompiam was a poor selection, as many of the people dress in trade store clothing, and it is difficult to obtain views etc. without including roads, missions and other signs of contact and development without getting well off the roads activity which would seem to be limited because of the health of the units leader, Mr Feil.

The situation has deteriorated to the point where communications between the OIC Kompiam and Mr Feil are strained and almost non-existant.

A summary of even's is as follows:

Mr Don Vincent EMA stated on Sunday 30th March that the unit might come to film "primative people" who had assembled for his leprosy patrol. This supported the D.C.s circular.

On Monday 31st March one member of unit arrived by air, followed by remainder of unit on 1st April - no prior advice received by Mrs Smalley who was already accommodating Mr Vincent, and was expecting a radio technician (by the end of the week she had 6 visitors in her house).

Wednesday morning, film unit took film of people who had assembled at court house for Mr Vincent. Mr Smalley was at Council Meeting. In the afternoon Mr Smalley took the unit to Birip, where a 70° bridge was being built over the Sau Rv.. Due to poor light, the unit requested that logg pulling be postponed until Thursday - people agreed after Mr Smalley offered a bag of salt and unit offered to buy 2 pigs for a dance the next day.

On Thursday 3rd the unit returned to Birip with

an Interpreter and 2 police. Mr Smalley had intended to accompany, but was unable because of urgent business. Mr Tusck was sick. Unit returned after filming pulling of logs, dance and mock fight, stating that it was all wasted because people looked at the carera and some mad non-traditional dress.

On Wednesday Mr Don Vincent had offered

- take unit to Wapi over Easter holidays OIC advised against this because of terrain
- take unit to Wali-Tarua over Easter, and
- take unit to Kundip and Laiagam.

The unit was unable to make up its mind, and Mr Vincent departed Thursday without them, for Kundip.

On Thursday evening Mr Smalley stated he intended to carry out a road patrol in the knwarxSax Upper Sau, and the unit was welcome to accompany. The Unit decided to go to Hagen for Easter. Hearing that Jack Geach of Laialam Lutheran Mission was interested in organising a dance, unit went to Baptist Mission (per Admin transport) to discuss over radio.

Unit departed Friday, stating they would advise by radio if they were going to return.

On Wednesday 9th 2 members arrived by air, claiming radio advice had been sent - no radio received to date. Car and other members arrived that night, complete with freezer and 2 cartons of beer.

Mr Smalley advised that DASF officers wanted Mim to accompany them to the Upper Sau from Monday to inspect cattle projects, but that if unit wanted to depart now, Mr Tuck would carry out the road inspection.

On Thursday 10th the patrol departed, having requested Mr Smally to organise an aircraft to pick the unit up at Lapalam on Small Mr Monday 14th. Mr Smalley later spoke with the MFA pilot Mr Walley Jobe, who stated he would advise Lapalam of any arrangements he could make.

Because of the health of the leader Mr Feil, the patrol did not follow the proposed new road route, and thus did not complete its instructions. I have no doubt that Mr Tuck did the correct thing in accompanying Mr Feil.

On Monday an urgent request from the film unit indicated that no one knew of any aircaft, so Mr Smalley asked Rev Gath Manning to contact the Mission 24 hour station at Ruby, in turn to contact DCA to call up Mr Walley Jobe. This was done, and an aircraft went to Labalam that afternoon.

The Unit claimed that the whole patrol was a farce, that only 30 seconds of useful film had been taken, that nothing had been achieved, and that carriers had demanded double pay. They conceeded that it was useful as it illustrated patrol system and requirements. They agreed with Mr Smalley that they were possibly trying to do the impossible in filming such a picture. Mr Smalley offered them accommodation and a trip to Laialam to see the dance. (The DDA sked had indicated that DASF Officers may not arrive)

On Tuesday 15th Mr Tuck brought the patrol in, and DASF arrived. DASF was happy to go to Wali/Tarua, and to visit Upper Sau later in week.

Mr Feil now stated that he had changed his mind, but went the Baptist Mission to contact Laialam to see if the dance was still on. (de put his car off road twice, and gashed his leg). Was uncomunative on return. After lunch Mr Smalley asked the member of unit what they were going to do, reply was "He didnt have a clue". Mr & Mrs Feil were in radio room, so Mr Smalley asked them. Mr Feil stated that the whole thing was a farce, that it had been at Mr Smalleys invertation that they had returned to Kompium, and that if Mr Smalley did not accompany them all the time everything would foul up - "When you are with us everything goes alright, when others accompany everything fouls up". Mr Smalley advised that he was not at their perminant disposal, as he had a station and area to run, but that he could assist with staff, advice, etc.. He again offered to take them to Laialam, using his car if their car could not get there, and using carriers for bulk of cargo.

He pointed out that as the weather was deteriorating they should move as soon as possible. Mr Feil stated it would take an hour to prepare gear, but agreed to follow mr Smalley to Rem Birip. The DASF car also took some gear to keep weights down. At Birip there was heavy rain, so Interpreter was left to organise firewood and carriers. On return to Kompiam Mr Smalley found the film unit was still there, and that they did not want to move until next day. As Mrs Smalley was sick, and already had two visitors and two children visiting, Mr Smalley asked them to camp at Birip, offering his car to help reduce load in theirs. This was done.

Mr Smalley went to Birip at 7.30 next morning, to find that the interpreter had left (later found that he had difficulty in obtaining carriers, as most people had gone to the dance already). Mr Smalley anticipated that he could drive to Leialam with equipment and carriers could carry cargo. He started organising carriers. The film unit were filming some 50 yards down the road, and Mr Smalley anticipated that they would come up to the camp when they had finished. Mr Coggins 20IC wax came up to get some film, and was advised of Mr Smalleys intentions. Mr Coggin did not know if they were going. This offer was repeated to another member of the unit later. Mr Smalley was at Birip for 2thours organising carriers, by which time it was clear the Mr Feil did not intend to speak to him. (He did approach to take photos of the car). The unit drove 50 yards down the road, so Mr Smalley despatched carriers with two police and interpreter. As the unit had not indicated they wanted the use of his car Mr Smalley returned to Kompiam, and Aspartsaxanxpatraxxitis Middixia Runxibaxxaftexmeenx prepared to depart on patrol. with DASF to RUM.

That night it was found that the unit's car had bogged near the Sau bridge, that a member of the unit had walked to Laialam to request Baptist Mission assistance — which was refused that night except to call on their teacher Mr N.Cole to walk down and see how they were. The Mission advised them to sleep at Birip that night, and the car would be removed when the road dried out. Mr Smalley visited the Baptist Mission at 9.00PM after his car had returned with the Police after escorting carriers — his police had advised Mr Feil to walk to Laialam, but he claimed he could not (it is a three hour walk over an ungravelled road) Mr Smalley did not go to Birip as the driver had done a 14 hour day, and Mr Smalley had been drinking with the DASF officers.

Advised next morning that they had walked to Laialam that morning (17th) and were filming. It is expected they will walk out on Sunday.

I spoke with Mr G. Tuck CPO about his patrol, and his general impression was that the unit was confused, was not sure just what they wanted to film, and that the unit (or at least Mr Feil was incapable of patrolling).

I also spoke to the Mission teacher Mr N.Cole, who stated that Mr Feil did seem sick when min he visited them on Wednesday night, that they refused to leave their car (where they slept) for Birip (10/15 minutes walk away), but departed next morning for Laialam. It was his opinion that Mr Smalley had all that could be expected, although he thought that Mr Feil should have been advised not to drive on the rew road. On the other hand, Mr Feil was a poor driver, and anyone else may well have been able to get through.

It is my opinion that the unit was unprepared for Territory conditions, and that they will not be able to find the type of primative native they desire to file at Kompiam.

I intend to const Laiagam today to see if anything better can be offered in that area.

The CIC Kompiam has been advised to attempt to get the units car out of the bog, and to continue to co-operate. However I would not be happy if the unit remains at Kompiam due to Mrs Smalley's health - I have advised her to come to Wabag for a break at any time she so desires. Both Mr Smalley and Mr Tuck will be on patrol early in May, when Kompiam station will be closed.

In view of Mr Feil's weak heart and poor health and inability to keep up with a patrol, I would suggest that he does not accompany the initial patrol which I understand has been proposed.

Assistant District Commissioner

ce OIC KOMPIAM LEPUTTORY OF PARUA AND HEN GUINEA

Patril Post Kompism 9/4/69

Mr G Tuck Gadet Patrol Officer Kompiam

PATROL INSTRUCTIONS - KOMPIAM PATROL NO 5/68-69, ROAD INSPECTION PATROL - YAMANDA-LAPALAM

Please depart on patrol for approximately five days on the 10th April 1969
The objects of the p atrol are

- (1) To find a possible route between MANALDMANDA and LINGIMAS, compass and Abney Level will be used to ensure a good grade.
- (2) Inspect what has already been cut between ReM and LAPALAN and if not suitable in some sections attempt to find alternative routes, taking into consideration the limitated time you are required to spend on this patrol.
- (3) Mr and Mrs Feil, Fr Coggans and assistant may accompany you in order to film sequences of this patrol, however they are is to detract you from te the aims of this patrol. You will assist them with carriers and payment o of same and also with any interpretation problems they may have.
- (4) As they may be flying back from Lapalam you are to accompany their cargo from Lapalam to Kompiam.
- (5) Flease submit a type written diary, in full detail on your return. A ful Report is not necessary as this is the third patrol into this area in the last two months.

(Man Smully) Officer in Charge

#### PATROL DAIRY

Thursday, 10/4/1969.

Departed KOMPIAN by vehicle at 1000 hrs. Arrived at uncompleted bridge on YAMANDA-LINGINAS road at 1043 hrs. Carriers were organised and the patrol, consisting of four members of the National Cities Broadcasting Corporation film team, Sargeant No. 0242 GADDNI, 45 carriers, and myself, commenced the walk to LINGINAS at 1115 hrs. Arrived at LINGINAS at 1210 hrs and met Leprousy Survey team there. Carriers paid off. It was originally intended to spend the night at SUM but as LINGINAS had better scenery for photographic purposes the camp was set up there. 1400 hrs. I departed from LINGINAS and investigated possible re-routing of the new road, and returned to the camp at 1545 hrs. A small amount of filming was done in the afternoon. Night at LINGINAS.

# Friday, 11/4/1969

Was disparabled end most of these proceedings were also liked. I across departed at agreem. 0915 hrs for HEM. I accompanied Mr and as FEIL, and travelled at a slower page than the rest of the patrol. (a red at HEM at 1045 hrs and met the Legrousy Survey team which bed Mr. Ad earlier in the morning. After resting and filming several and the marked moved on at 1150 hrs. At 1140 hrs are first said he could not continue on in the heat so it was arrainged for the patrol to go on to the nearest source of drinkable water. Mr. FEIL found it impossible to keep up with the rest of the patrol of its FEIL, several carriers, and myself, continued with him at his pace. After several rests and having water brought to him, Mr. WHIL was able to reach the rest of the patrol at approx. 1215 hrs. as he could not continue on I had a tent out up on a flat piece of ground to supply some shade and we retired to it to cat and to rest. Mr. FEIL thought he could continue on in the afternoon when the sun was not so strong so the patrol departed at 1500 hrs. as before, most of the patrol went on ahead while ins TILL, several carriers, and myself, continued on with Mr. FEIL at his pace.

After numerous stops, complaints about the lack of drinking water on rests, and the lack of Lowledge of how far he had to go, Mr. FEIL suffered extremely severa leg gramps. No would not condescend to be carried to the camp by the carriers but wanted me to have a tent sent back to the necrest suitable piece of ground so he could spend the night thore. However, after having a rest and on learning that the remainder of the route was downlift, he was quite willing to continue on. I had a supply of water brought for Mr and Mrs FEIL and with the help of this, and numerous rests, we reached the rest of the patrol at 1900 hrs. I found that the Agreent had had the camp set up on the new, and as yet unused, road on the litthern bank of the SAU.

#### Saturday, 12/4/1969

At 0800 I paid off the carriers. I then arrained for 20 new carriers to carry empty patrol boxes across the suspendion bridge over the 240 River for the purposes of filming them. After the film of crossed over and returned Mr FEIL asked for a few of them to do it egain for the completion of that segment of the film. The carriers would not agree to this but I persuaded 4 men to go across again, which fulfilled Mr FEIL's photographic needs. Mr FEIL wanted to spend the rest of the abraing and the afternoon until 1600 hrs, at the carry, and so avoid walking in the hot sun, and then walk up to LABALAM in the late afternoon and set the camp up there then he arrived. The carriers would not agree to this and wanted to move the camp as soon as possible, claiming they had not caten since the previous afternoon and being fed up with the whole affair, they wanted to return to their homes as soon as tosuble. Mr FEIL, being determined not to move, asked me to offer them double their usual wages in order to encourage them to stay. It being his money, I did so, and the carriers accepted it and agreed to wait until 1300 hrs only. After lunch the camp was dismantled and at 1715 hrs the patrol commenced the walk to LAPALOM. After 5 minutes of walking Mr FEIL decided to wait until 1600 hrs before proceeding, in order to avoid walking in the hot sun. To reach LABALAM involved a 45 to 60 minute walk uphill, so the patrol arrived there at approx. 1400 hrs. and camp was set up. Mr mand Mrs FEIL subsequently arrived at 1500 hrs

- PATROL DAIRY (Continued) Mr FEIL wanted a 'sing sing' to be held or Sunday night, and no other night, so I spent most of the afternoon trying to arrainge one with the Mission and the natives, as well as having general discussions with the natives, acting as an interpreter for the film drew, and paying off the carriers. Night at LABALAN. Sunday, 13/4/1969 Observed at LABALAN. At 0855 hrs Sargeant GABUNI departed for KONFIAM, intending to inspect the already completed and the proposed sections of road between RUM and LABALAN and between LINGINAS and KUM. I spant part of the morning and externoon acting as an interpreter for the members of the film crew and having general discussions with the notives. At approx. 1400 hrs the Rev. BROWN of the Saptist Mission had a talk with Nr FELL and convinced him of the impracticability of having a 'sing sing' that night. Wight at LABALAN. Monday, 14/4/1969 I further arrainged for carriers for the trip back to KOMPIAN, having already done so the previous day. I was ready to depart at 0820 hrs but not energy carriers had errived. In FEIL want to the dission and spent most office distinctive trying to arrainge for a plane to take himself and the rest of the film crew to KOMPIAN. After various delays enough carriers arrived no I firstly departed at 1345 hrs. The plane arrived at approx. 1630 hrs are the the film crew to KOMPIAN. One to heavy rain I set up camp at 1620 hrs. The plane arrived at approx. no further that day. Tuesday, 15/4/1969 At 0815 the patrol departed for KOMPIAM and after an ardnows walk arrived there at 1135 hrs. Jamiers paid off. Patrol stood down.