FHILSMI

From the papers of Ed Fletcher, the following letters have been removed to the alphabetized correspondence files:

"FLETCHER HILLS RELATIONS WITH THE MILITARY"

CAULDWELL, O. R .:

Fletcher to Cauldwell, (2 letters) 7/17/44, 8/2/44 Cauldwell to FLetcher, 7/27/44 CLIFFORD, T. L.:

Fletcher to Clifford, (2 letters) 1/12/44, 1/12/44 DAUGHERTY, R. B. to Lemon Grove & Spring Valley Irrigation District, 10/3/44

Fletcher to the City Council of EL CAJON, 8/12/46 Fletcher to ERVAST, Andrew H., 11/9/46 Fletcher to ESAU, George, 12/6/44 FOGG, A. K.:

Fogg to Fletcher, (3 letters) 8/7/44, 9/4/46, 9/16/44

Fletcher to Fogg, (2 letters) 8/9/44, 9/19/44 FRIEDELL, W. L.:

Fletcher to Friedell, (3 letters) 9/14/44, 7/28/44, 12/6/44 Fletcher to HUTCHENS, Jas. A., 6/3/44 Agreement between Fletcher and H. M. KELLER, 2/15/43 MOULTON, KENNETH:

Moulton to Fletcher, 12/21/43

Fletcher to Moulton, (2 letters) 7/15/44, 9/15/44 PRICE, Chas. F. B.:

Price to Fletcher, (3 letters) 7/24/44, 7/28/44, 8/29/44 Fletcher to Price, (10 letters) 7/25/44, 8/2/44, 8/16/44, 8/21/44, 9/1/44, 10/7/44, 10/26/44, 11/4/44, 11/6/44, 12/8/44

PUTNAM, R. W.:

Fletcher to Putnam, (2 letters) 6/16/44, 9/18/44 SAWDAY, GEORGE to Fletcher, 9/19/44 SOUTHERN TITLE & TRUST CO. to Fletcher, 10/20/27 TIDEMAN, S. N. Jr. to Fletcher, 6/26/44 WHALING, W. J.:

Whaling to Fletcher, 7/26/44 Fletcher to Whaling, 8/2/44

October 20, 1917.

Capt. C. A. Christensen, Camp Kearney, Linda Vista, Calif.

Subjecti Mater Supply Camp Kearney

Dear Bir!

I have the honor to present for your information the following facts, pertaining to additional supply of water for Camp Kearney.

Eventually, a supply of water will be brought by gravity from Pamo or Warners Water Systems to San Clemente, but this is a matter of probably two or three years at least. In order to get an early supply of water to Camp Kearney, I make the following suggestion:

That the San Clemente Dam be built to a height satisfactory to you. Attached hereto is statement showing elevation and capacity; also area flooded. There is no reason why San Clemente Reservoir could not be built within the next three or four months, if desired. It has a water shed of approximately five sq.mi., and based on the net safe yield of La Mesa Reservoir, we can count on a catchment of roughly 200,000,000 to 300,000,000 gallons annually covering a 20-year period.

In addition to the above, the pipeline can be built connecting with the Cuyamaca flume at Eucalyptus Reservoir, and extended past Murray Dam to the Cantonment. A pipeline about one mile in length can be built connecting the last mentioned pipeline with the San Clemente Reservoir. The elevation of the outlet of Eucalyptus Reservoir is 630 feet above sea level. This will put water by gravity over the entire cantonment.

The pipeline from Eucalyptus Reservoir to the cantonment will pass our 36" pipeline from Murray Reservoir, and a connection can be made with said pipeline and Murray Reservoir new under construction and to be completed by January 1, 1918.

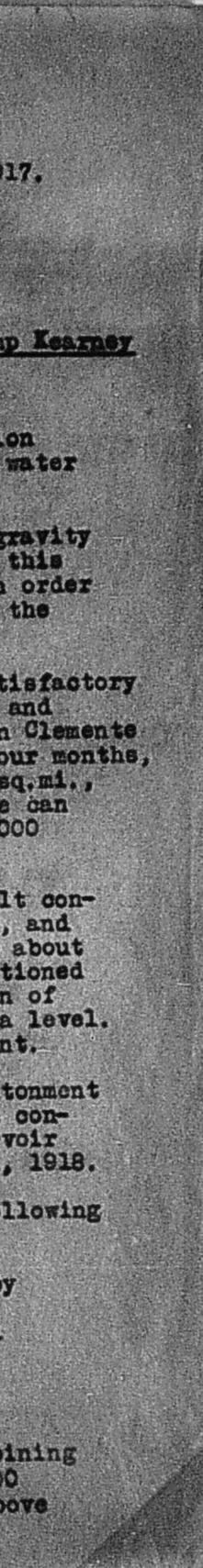
The Cantonment will then be fortified with the following water supply:

The normal flow of the San Diego River diverted by our flume;

The storage water from Eucalyptus and Murray Hill Reservoirs;

Cuyamaca Lake ;

In addition thereto, we have a pumping plant adjoining our flume, from which we can pump 3,000,000 to 4,000,000



December Seventeenth. 9 2

1st. Lt. F. M/ Wulbern, U. S. Marine Corps, San Diego, California.

Dear Sir!

EFRAK

This will serve as your permit to cut down one or two eight foot trees and ever-greens from our Silver Crest ranch on Palomar Mountain.

You go to Palomar Mountain thru Ramona, Santa Ysabel, and Henshaw Dame

We are now allowing any timber trees to be cut at Cuyamaca Lake this year.

. Jours very truly,

Lakeside. This is the best underground water in San Diego County, with no danger of contamination. We have this advantage over the underground waters of the San Diego River being pumped by the City of San Diego, as all the sewerage of the City of El Cajon, the El Cajon Valley, Lakeside country, etc. drains into the San Diego River below our El Monte pumping plants.

-2-

In addition to above gravity supply of water you will be fortified with the supply of water in Murray Reservoir. There is no question but what this dam will be filled each year. It holds 2,300,000,000 gallons of water. The annual draft or consumption supplied from this reservoir is less than 800,000,000 gallons annually, and after deducting evaporation losses there is left a net safe yield of 1,800,000,000 gallons of water in Murray Reservoir alone that is available for your use. The maximum elevation, however, is approximately 540 feet above sea level. This might necessitate a small pumping lift.

The elevation of San Clemente Reservoir is 620 feet above sea level. My understanding that San Clemente Reservoir is to be built, is required simply as a matter of additional storage in time of emergency. If the run-off into San Clemente Reservoir is not sufficient reserve storage to suit your needs, we can supplement this by pumping from our pipeline into San Clemente and always keep on hand the desired requirements for an emergency.

The price will be 8¢ per 100 cu.ft. delivered at the cantonement. The water will be properly treated, so as to be of first quality.

We will want you to approve the plans and specifications is well as the location of the pipeline, supervise all work, and the Government to advance the necessary money to build the system, and w e will rebate to the Government 4¢ per 100 cu.ft. on all water purchased until such time as the Government is refunded in full any and all moneys paid out for said proposed water system heretofore mentioned.

I see no reason why if necessity demands it that we cannot build the system from Eucalyptus Reservoir to the cantonment within 90 days from date, and San Clemente Reservoir built as well to hold at least 500,000,000 gallons of water.

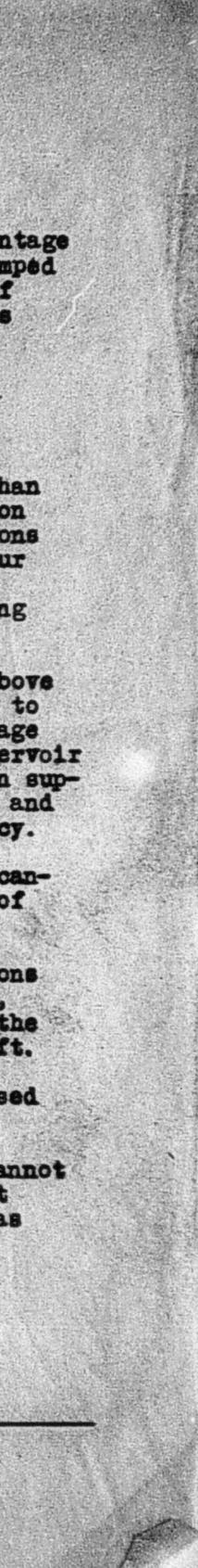
Respectfully submitted,

CUYAMACA WATER COMPANY,

Per

F-S

Manager.



IN REPLYING REFER TO No.



0

UNITED STATES MARINE CORPS Marine Barracks, Naval Air Station, California. San Diego, December 1929. 16

Dear Sir:-

It is requested that permission be granted for my truckdriver, accompanied by two marine noncommissioned officers, to visit the game preserve at Cuyamaca for the purpose of securing a tree, approximately eight (8) feet in height, and a quantity of evergreens sufficient to decorate the messhall and barracks of this command.

It is the desire of the undersigned to have this detail leave San Diego early Thursday morning December 19,1929, returning to the command same day.

Very respectfully yours,

0

F.M. WULBERN

lst.Lieutenant,U.S.Marine Corps, Commanding.

Colonel Ed.Fletcher 1024 9th.Street, San Diego, California.

HEADQUARTERS HARBOR DEFENSES OF SAN DIEGO OFFICE OF THE MARBOR DEFENSE COMMANDER

December 23, 1931.

Col. Ed. Fletcher, 1020 - 9th Ave. San Diego, Calif.

My dear Col. Fletcher:-

61-6

Confirming our telephone conversation this date, I take pleasure in advising you that the War Department has no objection to the Dirie Overland Highway Association, as representatives of the City of San Diego, making a survey of United States Highway No. 60 through Fort Resecrans Reservation to Point Loma with the distinct understanding however, that in authorizing this survey the War Department does not commit itself as to any future action regarding the building of this read by the State of California or by anyone else. I can further assure you that the question of the authorization of the construction of this read thru the military reservation will be given careful consideration by the War Department when such construction is proposed by the State.

> JOS. F. COTTRELL, Major, 3d C.A. Commanding.



Land Acquisitions, 300 Fublic Works Dept., New Navy Pier.

December 21, 1942.

SUBJECTI

Settlement with former owner for land acquired in the Condemnation Proceeding entitled United States of America V. 612.656 sores of land, more or less, in the County of San Diego, California; Irene H. Denny, et al., Case No. 163 Civil SD.

Former owners

Catherin F. Taylor and Ed Fletcher Company, a Corporation.

Farcel No. A-11. Offer to accept \$18,750.00.

Dear Mr. Scharnikow:

The Bureau of Yards and Docks, by dispatch dated Docenber 19, 1942, has authorized settlement in the sum of \$18,750.00 for Parcel No. A-11 described as follows:

> All that portion of Block 36 of Flotcher Hills Unit No. 2, in the County of San Diego, State of California, according to the Map thereof No. 2122, filed in the office of the Hecorder of said San Diego County, July 31, 1928; together with a portion of Cuyanaca Street lying Bast of and adjoining part of said Block 36, as said Street was vacated and closed to public use by order of the Board of Supervisors of San Diogo County on June 8, 1931, a certified copy of said order having been filed in the office of the Recorder of said County on June 16, 1931 and recorded in Book 1906, Page 302 of Deeds, described as a whole as follows:

Beginning at the Northeast corner of said Block 36, being a point on the Bouth line of Lot 32 of Stevens and Hartley's Free Water Tract, according to Map thereof No. 1231, filed in the office of the Recorder of said San Diego County January 31, 1910; thence North 89 degrees 41 minutes 30 seconds West along the North line of said Block 30 being along the South line of said Stevens and Hartley's Free Water Tract and the Westerly prolongation thereof and continuing along the North line of said Block, a total distance of 2662.68 feat to a corner thereof on the Southerly prolongation of the West line of Block 19 of the Subdivision of Lots "H" and "0" of the Rancho Bl Cajon, according to the Map thereof No. 817, filed in the office of the Recorder of said San Diego County, April 2, 1896; thence South 1 degree 23 minutes 10 seconds west along the West line of said Block 36 and the Southerly prolongation thereof, a distance of 4177.33 feet to a point on the Westerly prolongation of the Subdivision of H.B. Lookwood's Portion of the "R" Tract, according to the Map thereof No. 328 filed in the office of the Recorder of said San Diego County June 2, 1886; thence South 89 degrees 37 minutes East along said Westerly prolongetion, 2739.70 feet to the East line of said Fletcher Hills Unit No. 2; thence North 0 degrees 19 minutes 40 seconds East along said East line, 4180,14 feet to the point of beginning, containing 259.100 Acres of land, more or less,

and to enter into "stipulation at the agreed sum" with the former owners, Catherine F. Taylor and Ed Fletcher Conpany, & Corporation, 1020 - 9th Street, Ban Diego, California,

A copy of this dispatch together with the original of the Offer to Settle, executed by the former owners, is enclosed herewith.

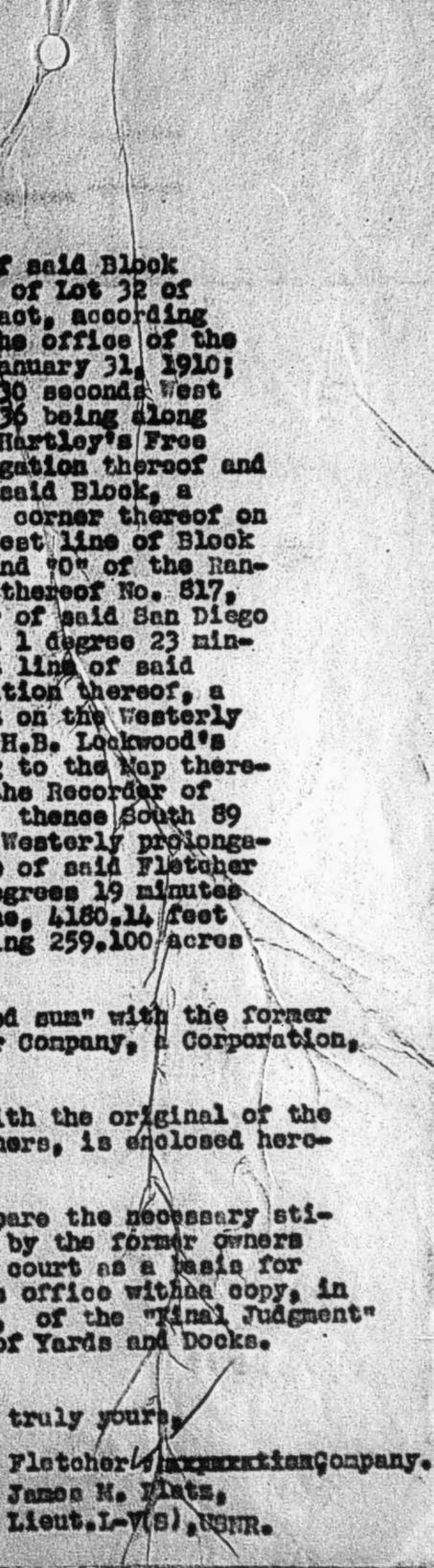
It is understood that you will prepare the necessary stipulation and judgment and have them signed by the former owners and that this stipulation will be filed in court as a pasis for the entry of judgment. Kindly furnish this office withas copy, in duplicate, complete as to all endorsements, of the "Minal Judgment" for its files and for those of the Bureau of Yards and Docks.

Budocks, 001

ce: Catherine F.TATLOR,1020 - 9th St. Wary truly yours San Diego, Calif. Special Attorney, Lands Division, co; Ed Fletcher / ArmarationConpany.

Jamos H. Matz, Department of Justice,

922 San Die go Trust & Savings Blage, S_n niego. Calif_



TO WHOM IT MAY CONCERN

I, the undersigned, do hereby grant permission to the 55th Training Battalion, Camp Callan, California, to camp on my land at <u>the north side of the dirt road about 2 mile west of Route 395</u> <u>at Poway</u> on the night of <u>February 18, 1943</u>, with the understanding that the site will be left in good order, will be well policed, and that all reasonable precautions will be taken to prevent any property damage. It is understood that the troops will be under the direct supervision of a Commissioned Officer or Officers at all times.

ED FLETCHER CO.

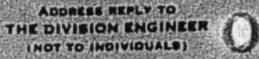
Ed Fletcher, Jr. Manager

CALIFORNIA LEGISLATURE

CONTRACTOR AN AUGUARY AND PROFESSIONS

ED FLETCHER

RYA DICAO ICTUS ANDER YAN OTH NUMBER OF AN OTH NUMBER OF AN OTHER PROPERTY AND A DOMESA танарьблаятала наспроблаятала такарыблаятала такарыблары



WAR DEPARTMENT OFFICE OF THE DIVISION ENGINEER PACIFIC DIVISION SAN FRANCISCO 19. CALIFORNIA

REFER TO FILE No. 601.53 (La Mosa, San Diego County, Callf.) LA PADRE DOG W 3460-eng-991

3 October 1944

()

Lemon Grove & Spring Valley Irrigation District 4769 Spring Street La Mess, Galifornia

Gentlemen:

This is to advise you that Lease W 3460-eng-991 between the Government and yourselves, covering 427.51 acres of unimproved land located at La Mesa, San Diego County, California, has been transferred from the Commanding General, Hq. Southern California Sector, Western Defense Command, Fort MacArthur, California, to Commandant, 11th Naval District, San Diego, California, effective 30 September 1944.

Very truly yours,

R. B. DAUGHERTY Major, Corps of Engineers Executive Assistant Real Estate Division



AGREENENT

()

Hulleller

a Tletcher Company

For The United States of

Sector of Sector

公开图 (7) 特别

O

It is hereby agreed between the United States of America and Ed Fletcher Gompany that the government is granted the privilege of cutting down such such such proces on Block 30. Fletcher Hills Valt No. 2. Map 2122. San Diego Gounty, California as interfore with sorial anvigation on government reservation known as Camp Gillespie, Bantos, Galifornia.

All trees to be out within one foot of the ground, except those which have been previously cut, the new growth of which will be cut approximately the same distance from the ground as such trees were previously cut. All limbs to be cut off and carted away or burned and the trees to be cut up into ten (10) foot lengths, without expense to the Ed Fletcher Company and the wood left on the ground and remain the property of the Ed Fletcher Company.

Pressution to be taken that in falling trees the fences will not be torn down and if by accident any fences are torn down they are to be put back in their original condition all without expense to the Ed Fletcher Company.

This work to be completed within six (6) months from date.

Dated this 1576 day of February, 1948.

Please sign and return the original. She only change inliquement is in Par. 2 which is to elemente the necessity of cutting trees (formerly cut) below the heigth the formerly were wit, which would triple the labor cost and materially delay reducing this hazard. Hukeler







UNITED STATES MARINE CORPS HEADQUARTERS, INFANTRY TRAINING REGIMENT, TRAINING COMMAND, CAMP PENDLETON, OCEANSIDE, CALIFORNIA.

26 July, 1944.

My dear sir:

C

Your letter of the 17th instant to General Cauldwell was referred to this command for information and statement.

Please be advised that the man whom you wrote of as admonishing you for trespassing on your own property is a member of this command. However, he was acting under the impression that you were trespassing and apparently neglected to determine your name or privilege as a land owner.

Since this incident the Officer in Charge of the Cuyamaca Training Area (Warrant Officer E.B. Elliott), has been advised more fully of the situation there and has been instructed to caution his men to not interfere with the authorized visits of land owners.

Please accept my sincere regrets in this matter. I remain,

Very/truly/yours Colonel U.S. Marine Corps, Commanding.

Hon. Ed Fletcher, State House, Sacremento, Calif.

August 2, 1944

Colonel W. J. Whaling, Commanding Headquarters, Infantry Training Regiment Training Command, Camp Pendleton Oceanside, California

My dear Colonel:

I do appreciate your kind letter of the 28th. Not alone was I ordered off my own property in the presence of eastern friends, but a friend I sent up there with a note to examine some property that he is considering buying was not allowed to proceed, much to his disgust, after making the trip.

However, the whole incident is ended and happily and I am with you a million. Call on me when I can be of service.

Very sincerely yours,



Ed Fletcher Papers

1870-1955

MSS.81

Box: 31 Folder: 25

General Correspondence - United States Military, various



Copyright: UC Regents

Use: This work is available from the UC San Diego Libraries. This digital copy of the work is intended to support research, teaching, and private study.

Constraints: This work is protected by the U.S. Copyright Law (Title 17, U.S.C.). Use of this work beyond that allowed by "fair use" requires written permission of the UC Regents. Permission may be obtained from the UC SanDiego Libraries department having custody of the work (http://libraries.ucsd.edu/collections/mscl/). Responsibility for obtaining permissions and any use and distribution of this work rests exclusively with the user and not the UC San Diego Libraries.