BEFORE THE STATE WATER COMMISSION OF CALIFORNIA

PROTEST OF CHARLES GANTNER

IN THE MATTER OF APPLICATION TO APPROPRIATE WATER, No. 2188

1

2

3

4

5

6

7

8

9

10

11

12

13

14

15

16

17

18

19

20

21

22

To the Honorable State Water Commission of California: The undersigned Charles Gantner, respectfully represents by way of protest against the application No. 2188 of the San Dieguito Mutual Water Company for the appropriation of eight cubic feet per second continuous flow of Effcondido Creek in San Diego County, or 12,011 acre feet per annum from year to year from said stream, and for ground for said protest states!

That he is the gwner of artractiof twenty-five acres of land, part of Rancho Las Encinitas, in the County of San Diego, State of California, which is trav...zed by said Escondido Creek, and which is located about four and a half miles below the point of the proposed appropriation under said application No. 2188 of the waters of said Escondido Creek. That said tract is more fully described as follows:

Parcel 1. All that portion of Rancho Las Encinitas, in the County of San Diego, State of California, according to the map

23 of the Subdivision of said Rancho numbered 848, filed in the 24 office of the County Recorder of said San Die go County, June 25 27, 1898, described as follows! Commencing at the intersection 26 of the center line of Sixth Street extended East, and the 27 Southeasterly line of Rancho Las Encinitas, according to said 28 Map No. 848, running thence Northeasterly along the Southeasterly 29 line of said Rancho, 797.3 feet to a point; thence Westerly, 30 and parallel to said extended center line of 6th Street, 31 1064.35 feet to a point; thence Southerly in a line, making an 82 angle of 84 degrees 36 minutes to the left of the la st mentioned 33 course, a distance of 99.2 feet to a point; thence Southerly HAINES & HAINES TINKEN BUILDING SAN DIEGO, CALIFORNIA

in a line making an angle of 8 degrees 21 minutes to the left of the last mentioned course 332.27 feet to a point; thence Southerly in a line making an angle of 4 degrees sixteen minutes to the right of the last mentioned course 281.2 feet, to a point in the said extended center line of 6th Street, which said point is 724.89 feet from the point of commencement; thence Easterly along said extended center line of 6th Street, 724.89 feet, to the point of commencement, containing 14.46 acres:

Parcel 2. Also, all that portion of Rancho Las Encinitas in the County of San Diego, State of California, according to the map of the Subdivision of said Rancho, number 848, filed in the office of the County Recorder June 27, 1898, described as follows: Commencing at the intersection of the center line of "G" Street with the center line of 6th Street, according to said map 848, running thence Easterly on the center line of 6th Street and the extension thereof Easterly 621.3 feet to a point; thence Northerly in a line making an angle of 83 degrees 45 minutes to the left of said last mentioned course 305 feet to a point; thence Northerly in a line making an angle of 9 degrees 59 minutes to the left of the last mentioned course 407.75 feet to a point; thence Westerly parallel to the center line of 6th

23 Street and the Easterly extension thereof 623.17 feet to a 24 point; thence Northerly in a line parallel to the center line 25 of "G" Street 60 feet to a point; thence Westerly on a line 26 parallel to the center line of 6th Street 20 feet more or less 27 to the center line of "G" Street; thence Southerly along the 28 center line of "G" Street to the point of commencement, containing 29 10.60 acres. 30 That in flood seasons the water in said creek spreads 31 over and saturates said land and renders said land valuable 32 in its natural condition for the growth of lima beans, Indian 33 corn, grasses, barley and other grains. HAINES & HAINES

TINKEN BUILDING

1

2

3

4

5

1

6

7

8

9

10

11

12

13

14

15

16

17

18

19

20

21

22



And protestant avers that on account of the natural conditions relating to the creation of said land by the deposit of soil brought down by said stream, it is necessary to the continuance of its productive capacity that the natural discharges of water from Escondido Creek be maintained. That, among other reasons, why it is necessary that such natural discharges of water be maintained is that it is apparent that originally the site of said land and of adjoining land constituted an extension of the San Elijo Lagoon, which has been gradually in the course of time filled in with soil and sedimentary material washed down by the waters of Escondido Creek, making an alluvial super strata of soil. That underneath this surface soil is a salt and alkaline deposit which in dry seasons tends to rise and destroy the fertility of the land. That the natural periodical overflow of said Escondido Creek spreading over said lands washes out the alkaline elements which have risen toward the surface and thus renews from period to period the fertility of the soil and renders it exceedingly productive.

And protestant alleges that the proposed appropriation of water will permanently cut off the whole flow of said Creek and, as protestant verily believes, will in the course of a very few years render said land unproductive and from year to year increasingly barren and will soon render it worthless. Protestant further alleges that from the natural flow of said stream said land becomes underlaid with water which is available for general use by means of shallow wells which furnish good water, provided that the successive renewals are supplied from the rainfalls which are natural to that region. Protestant avers that no part of the lands on which it is proposed by the applicant to use said water is riparian to said

mam

HAINES & HAINES TINKEN BUILDING BAN DIEGO, CALIFORNIA

1

2

8

4

5

6

7

8

9

10

11

12

13

14

15

16

17

18

19

20

21

22

23

24

25

26

27

28

29

30

31

32

33

Escondido Creek except not to exceed forty scres on the extreme northwesterly part of San Dieguito Rancho and adjoining it.

And protestant hereby asserts his right of property to the natural flow of said stream over his said land against what he avers is the unconstitutional attempt by the applicant to . deprive him thereof without due process of law.

WHEREFORE, protestant prays that the Commission make no order which assumes to confer upon the applicant the right to make the appropriation prayed for in its petition.

Respectfully submitted.

CHARLES GANTNER

STATE OF CALIFORNIA,

1

2

3

4

5

6

7

8

9

10

11

12

13

14

15

16

17

18

19

20

21

22

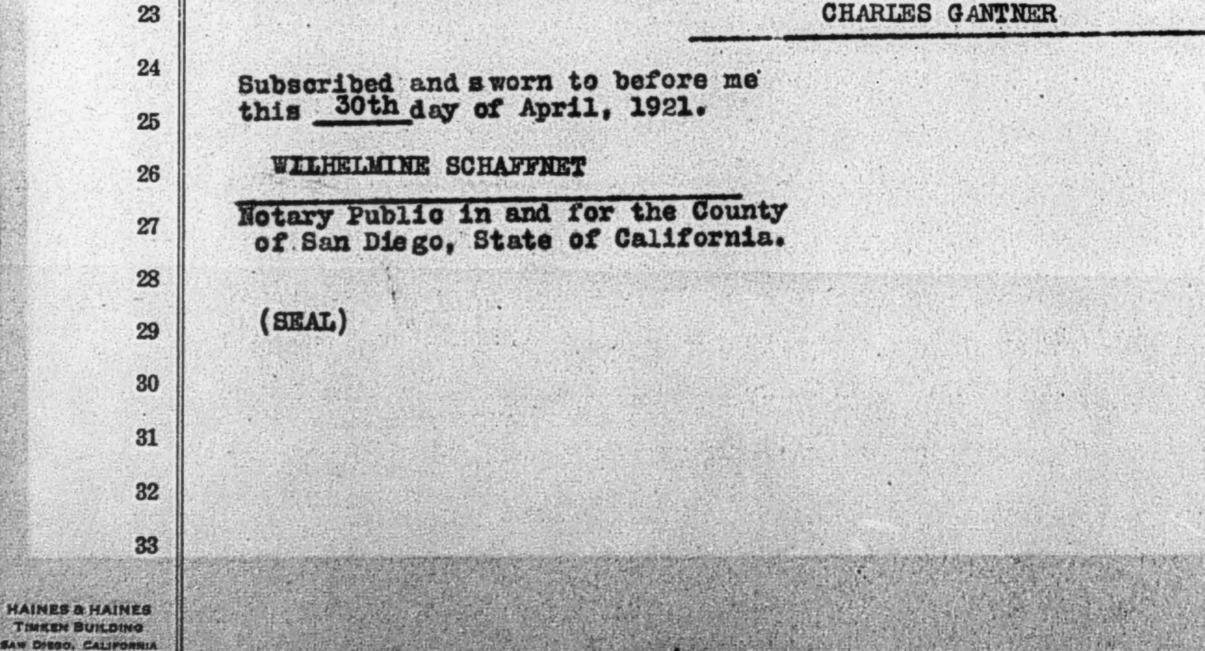
COUNTY OF SAN DIEGO.

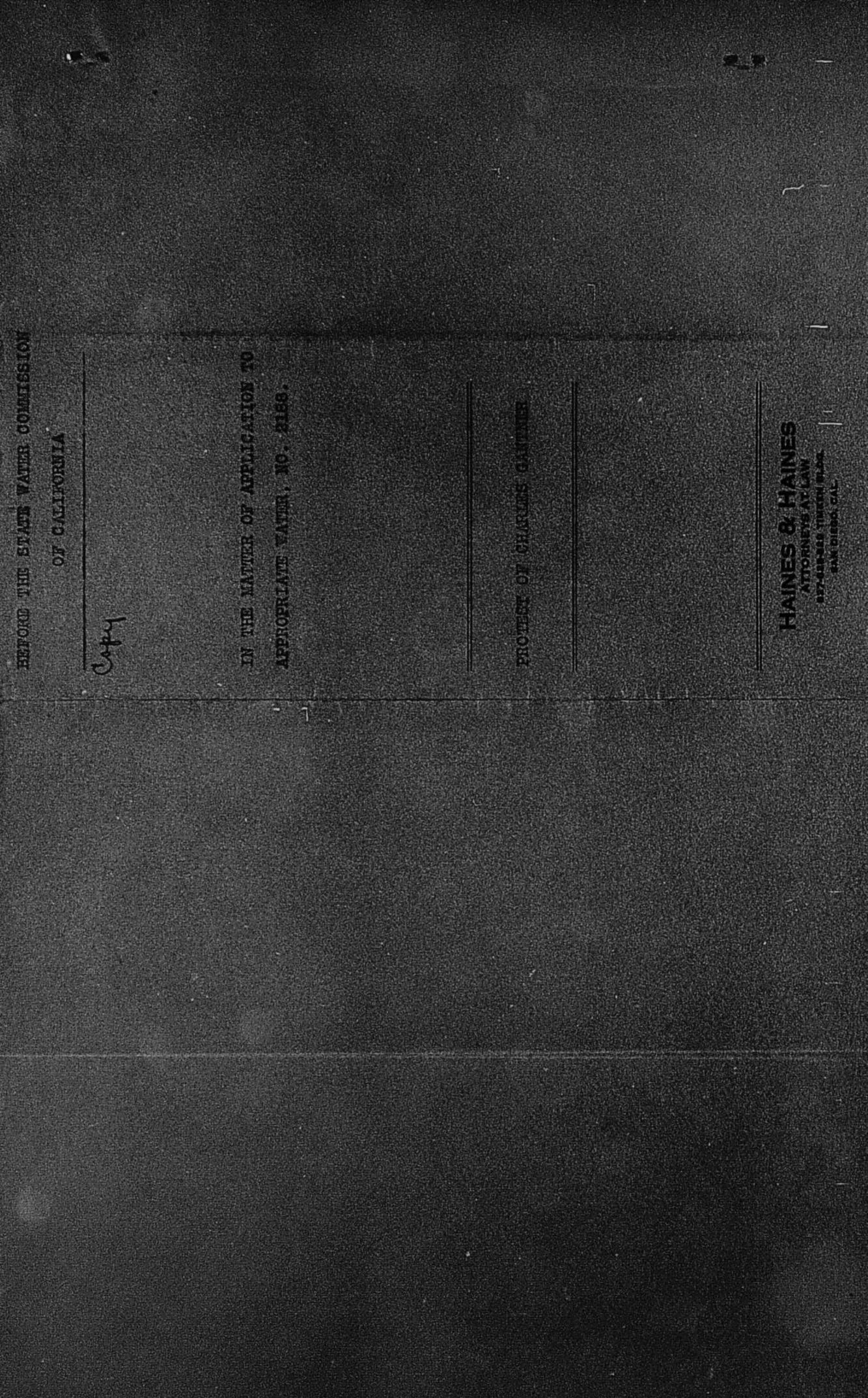
CHARLES GANTNER, being first duly s worn, deposes and says: that he is the protestant named in the foregoing Protest; that he has read said Protest and knows the contents thereof, and that the same is true of his own knowledge except as to those matters which are therein stated on his information or belief, and as to those matters, he believes it to be true.

88.

CHARLES GANTNER







STATE WATER COMMISSION OF

CALIFORNIA

ANSWER TO PROTEST OF CHARLES GANTNER IN THE MATTER OF

APPLICATION NO. 2188.

To the State Water Commission of California #74 New Montgomery St. San Francisco California Answer to protest by Charles Gantner against the granting of an application by San Dieguito Mutual Water Company to appropriste waters of Escondido Greek for irrigation purposes.

In the matter of the above-montioned protest, applicant wishes to hereby set forth the following in answer thereto and in support of the application:

1. No important sources of ground water of quality suitable for domestic or irrigation uses exists along the lower reaches of Escondido Oreek or, more properly, the upper end of San Elijo lagoon, a brackish salty arm of the Pacific Ocean, as was proven by extensive efforts of Cardiff Irrigation District to secure a suitable water supply for the irrigation of only nine hundred acres from any locality in this entire region. The results of this District's efforts were finally submitted to the State Department of Engineering and were held to be sufficient cause for

rejection of that District's plan as then proposed. 2. Applicant's plan will not deprive protestant of such water supply as he is now able to derive from wells. 3. Contrary to protestant's statement that only 40 acres of applicant's lands are riparian to Escondido Creek, its property, Rancho San Dieguito, comprising in all some 8,000 acres, adjoins and crosses Escondido Creek, and of this total area 3,949 acres is in the waterahed of and therefore tributary to Escondido Creek, thus making applicant one of the principal owners of riparian lands.

4. Applicant hereby denies that protestant's land is

riparian to Escondido Creek. The relation of protestant's land to the stream is shown by a map on file with the State Water Commission.

5. To heed protestant's request would prevent an important development, and such action would serve no purpose whatsoever;

WHEREFORE, applicant requests that protest be disregarded and that the application be granted.

San Dieguito Mutual Water Company,

By

President.

San Diego, California, May 24, 1921.

NO PERSONAL STREET

and the second state of the state of the second state and the state of the second state of the second state of the

and the second second in the second second

and the second second

The second state of the second	
· 1 2	BEFORE THE STATE WATER COMMISSION OF CALIFORNIA
3	IN THE MATTER OF APPLICATION TO } PROTEST OF LOUIS DENK AND
4	APPROBRIATE WATER, No. 2188 BRUNO DENK
6	To the Honorable State Water Commission of California:
7	The undersigned Louis Denk and Brune Denk respectfully
8	represent by way of protest against the application No. 2188 of
9	the San Dieguito Mutual Water Company for the appropriation
10	of eight cubic feet per second continuous flow of Escondido
11	Creek in San Diego County, or 12,011 acre feet per annum
12	from year to year from said stream, and for ground for said
13	protest state;
14	That they are the owners of a tract of 7 acres of land
15	in the County of San Diego, State of California, which is
16	traversed by said Escondido Creek, and which is located about
17	four and a half miles below the point of the proposed appropria-
18	tion under said application No. 2188 of waters of said Escondido
19	Creek. That said tract is more fully described as follows!
20	Five-acre Lot Thirteen (13), in Colony Olivenheim,
21	in the County of San Diego, State of California, according
22	to map thereof No. 326 filed July 8, 1885 in the office of
23	the County Recorder of the County of San Diego, State of California
24	and tract between Blocks 2 and 3, Olivenheim.
25	That in flood seasons the water in said creek spreads
• 26	over and saturates said land and renders said land valuable
27	in its natural condition for the growth of lima beans, Indian
28	corn, grasses, barley and other grains.
29	And protestats aver that on account of the natural
. 30	conditions relating to the creation of said land by the deposit
81	of soil brought down by said stream, it is necessary to the
82	continuance of its productive capacity that the natural dis-
88	charges of water from Escondido Creek be maintained. That,
HAINES & HAINES TIMKEN BUILDING SAN DIEGO, CALIFORNIA	among other reasons why it is necessary that such natural

•

1 discharges of water be maintained is that it is apparent 2 that originally the site of said land and of adjoining land constituted an extension of the San Elijo Lagoon, which has 8 been gradually in the course of time filled in with soil and 4 5 sedimentary material washed down by the waters of Escondido 6 Creek, making an alluvial super strata of soil. That under-7 neath this surface soil is a salt and alkaline deposit which in 8 dry seasons tends to rise and destroy the fertility of the land. 9 That the natural periodical overflow of said Escondido 10 Creek spreading over said lands washes out the alkaline ele-11 ments which have risen toward the surface and thus renews from 12 period to period the fertility of the soil and renders it 13 exceedingly productive.

And protestants allege that the proposed appropriation of water will permanently out off the whole flow of said Creek and, as protestants verily believe, will in the course of a very few years render said land unproductive and from year to year increasingly barren and will soon render it worthless.

Protestants further allege that from the natural flow of
said stream said land becomes underlaid with water which
is available for general use by means of shallow wells which

23	furnish good water, provided that the successive renewals
24	are supplied from the rainfalls which are natural to that
25	region.
26	Protestants aver that no part of the lands on which it is
27	proposed by the applicant to use said water is riparian to
28	said Escondido Creek except not to exceed forty acres on the
29	extreme northwesterly part of San Dieguite Ranche and adjoining
30	1.
31	And protestants hereby assert their right of property to the
82	natural flow of said stream over their said land against what
83	they aver is the unconstitutional attempt by the applicant to
LINES DING IFORMUS	deprive them thereof without due process of law.

HAINES & HAI TIMREM BUILD WHEREFORE, protestants pray that the Commission make no order which assumes to confer upon the applicant the right to make the appropriation prayed for in its petition. Respectfully submitted. LOUIS DENK

terre and several and several s

and the second of the second second

88.

the second of the second se

BRUNO DENK

and the second second

14 STATE OF CALIFORNIA,

1

2

3

4

Б

6

7

8

9

10

11

12

13

16

17

18

19

20

21

22

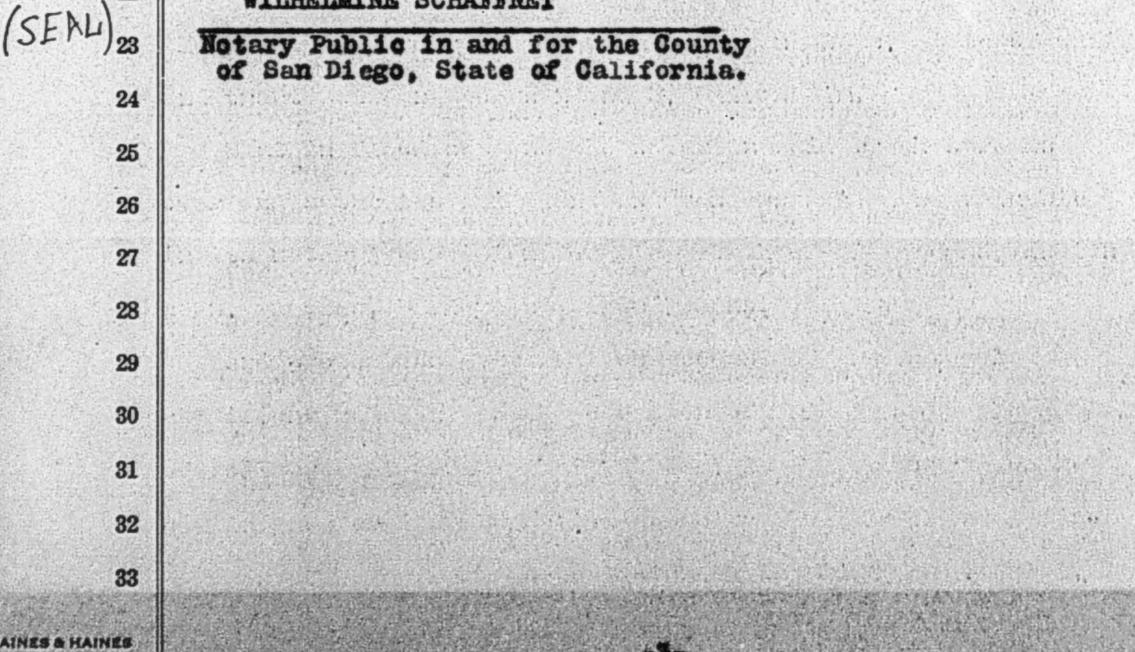
15 COUNTY OF SAN DIEGO.

BRUNO DENK, being first duly sworn, deposes and says? that he is one of the protestants named in the foregoing Protest; that he has read said Protest and knows the contents thereof, and that the same is true of his own knowledge except as to those matters which are therein stated on his information or belief, and as to those matters, he believes it to be true.

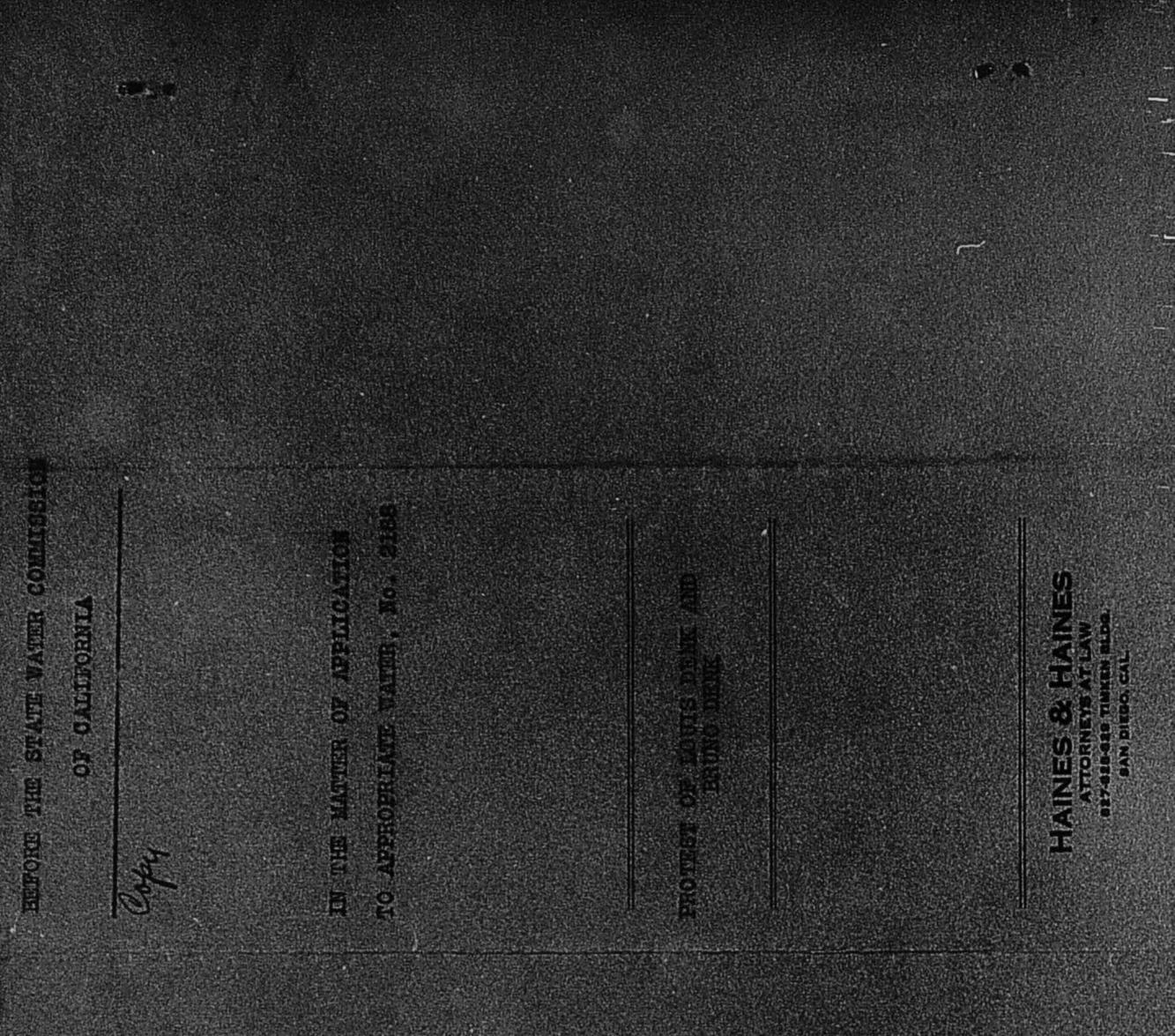
BRUNO DENK

Subscribed and sworn to before me this 30th day of April, 1921.

WILHELMINE SCHAFFNET



TIMKEN BUILDING





STATE WATER COMMISSION OF

CALIFORNIA

ANSWER TO PROTEST OF LOUIS DENK AND BRUNO DENK IN THE MATTER OF

APPLICATION NO. 2188.

To the State Water Commission of California #74 New Montgomery St. San Francisco California. Answer to protest by Louis Denk and Brunc Denk against the granting of an application by San Dieguito Mutual Water Company to appropriate waters of Escondido Creek for irrigation purposes.

In the matter of the above-mentioned protest, applicant wishes to hereby set forth the following in answer thereto and in support of the application:

1. No important sources of ground water of quality suitable for domestic or irrigation uses exists along the lower reaches of Escondido Greek or, more properly, the upper end of San Elijo lagoon, a brackish salty arm of the Pacific Ocean, as was proven by extensive efforts of Cardiff Irrigation District to secure a suitable water supply for the irrigation of only nine hundred acres from any locality in this entire region. The results of this District's efforts were finally submitted to the State Department of Engineering and were held to be sufficient cause for

rejection of that District's plan as then proposed. 2. Applicant's plan will not deprive protestants of such water supply as they are now able to derive from wells. 3. Contrary to protestants' statement that only 40 acres of applicant's lands are riparian to Escondido Creek, its property, Rancho San Dieguito, comprising in all some 8,000 acres, adjoins and crosses Escondido Creek, and of this total area 3,949 acres is in the watershed of and therefore tributary to Escondido Creek, thus making applicant one of the principal owners of riparian lands.

4. Applicant hereby denies that protestants' lands are

riparian to Escondido Greek. The relation of protestants' lands to the stream is shown by a map on file with the State Water Commission.

To heed protestants' request would prevent an important 5. development, and such action would serve no purpose whatsoever;

WHEREFORE, applicant requests that protest be disregarded and that the application be granted.

San Dieguito Mutual Water Company,

0 5 By

President.

San Diego, California, May 24, 1921.

BEFORE THE STATE WATER COMMISSION OF CALIFORNIA

IN THE MATTER OF APPLICATION TO) PROTEST OF VALLENTINE APPROPRIATE WATER, No. 2188.) EERNHARD

1

2

3

4

5

6

7

8

9

10

11

12

13

14

15

16

17

18

19

HAINES & HAI TINKEN BUILD To the Honorable State Water Commission of California: The undersigned Vallentine Bernhard respectfully represents by way of protest against the application No. 2188 of the San Dieguito Kutual Water Company for the appropriation of eight cubic feet per second continuous flow of Escondido Creek in San Diego County, or 12,011 acre feet per annum from year to year from said stream, and for ground for said protest states:

That he is the owner of a tract of five acres of land in the County of San Diego, State of California, which is traversed by said Escondido Creek, and which is located about four and a half miles below the point of the proposed appropriation under said application No. 2188 of waters of said Escondido Creek. That said tract is more fully described as follows:

Block Sixty-eight (68), in Colony Olivenheim, in the
County of San Diego, State of California, according to map
thereof No. 326 filed July 8, 1885, in the office of the

23	County Recorder of the County of San Diego, State of
24	California.
25	That in flood seasons the water in said creek spreads
26	over and saturates said land and renders said land valuable
27	in its natural condition for the growth of lima beans, Indian
28	corn, grasses, barley and other grains.
29	And protestant avers that on account of the natural
30	conditions relating to the creation of said land by the deposit
31	of soil brought down by said stream, it is necessary to the
82	continuance of its productive capacity that the natural dis-
33	charges of water from Escondido Creek be maintained That,

among other reasons why it is necessary that such natural discharges of water be maintained is that it is apparent that originally the site of said land and of adjoining land constituted an extension of the San Elijo Lagoon, which has been gradually in the course of time filled in with soil and sedimentary material washed down by the waters of Escondido Creek, making an alluvial super strata of soil. That underneath this surface soil is a salt and alkaline deposit which in dry seasons tends to rise and destroy the fertility of the land. That the natural periodical overflow of said Escondido Creek spreading over said lands washes out the alkaline elemonts which have risen toward the surface and thus renews from period to period the fertility of the soil and renders it exceedingly productive.

1

2

8

4

5

6

7

8

9

10

11

12

13

14

15

16

17

18

19

20

21

22

And protestant alleges that the proposed appropriation of water will permanently cut off the whole flow of said Creek, and, as protestant verily believes, will in the course of a very few years render said land unproductive and from year to year increasingly barren and will scon render it worthless.

Protestant further alleges that from the natural flow of said stream said land becomes underlaid with water which

23 is available for general use by means of Bhallow wells which 24 furnish good water, provided that the successive renewals 25 are supplied from the rainfalls which are natural to that 26 region. 27 Protestant avers that no part of the lands on which it is 28 proposed by the applicant to use said water is riparian to said 29 Escondido Creek except not to exceed forty acres on the extreme 30 northwesterly part of San Dieguito Rancho and adjoining it. 31 And protestant hereby asserts his right of property to the 32 natural flow of said stream over his said land against what he 33 avers is the unconstitutional attempt by the applicant to HAINES & HAINES TINKEN BUILDING BAN DIEGO, CALIFORNIA

-20

deprive him thereof without due process of law.

WHEREFORE, protestant prays that the Commission make no order which assumes to confer upon the applicant the right to make the appropriation prayed for in its petition. Respectfully submitted,

> VALENTINE BERNHARD by HERMAN HAWK, Agent

> > HERMAN HAWK

STATE OF CALIFORNIA,

and the state of the

State of the state of the state

88.

a sector man, statement and a more a

and a sub- the sub- have been a sub-

COUNTY OF SAN DIEGO.

HERMAN HAWK VALLENTINE HERNHAME, being first duly sworn, deposes and says: that he is the protestant named in the foregoing Protest; that he has read said Protest and knows the contents thereof, and that the same is true of his own knowledge except as to those matters which are therein stated on his information or belief, and as to those matters, he believes it to be true.

Subscribed and sworn to before me this 30th day of April, 1921.

23 24 25

1

2

3

4

5

6

7

8

9

10

11

12

13

14

15

16

17

18

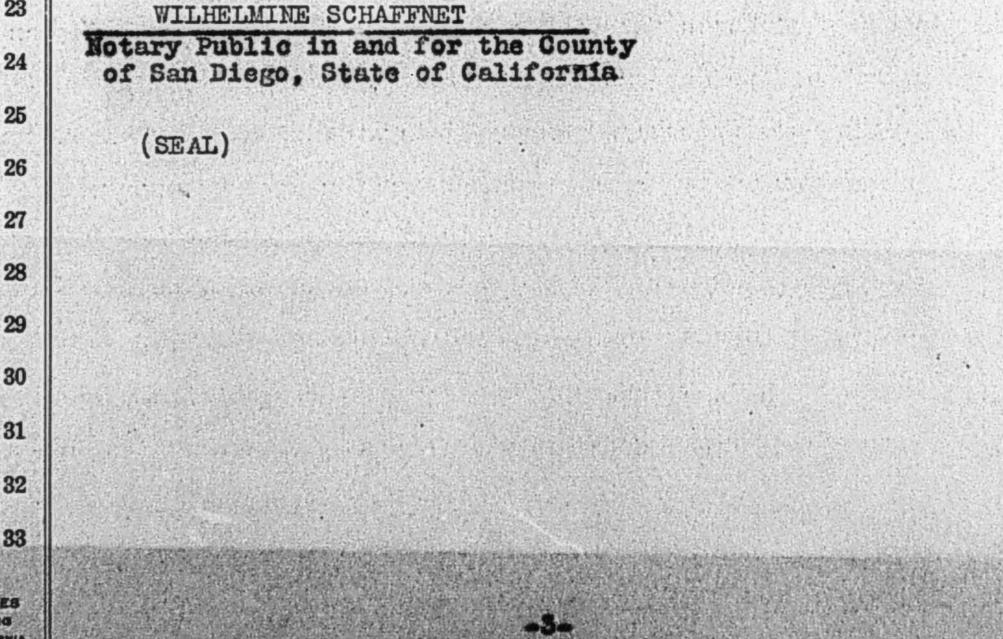
19

20

21

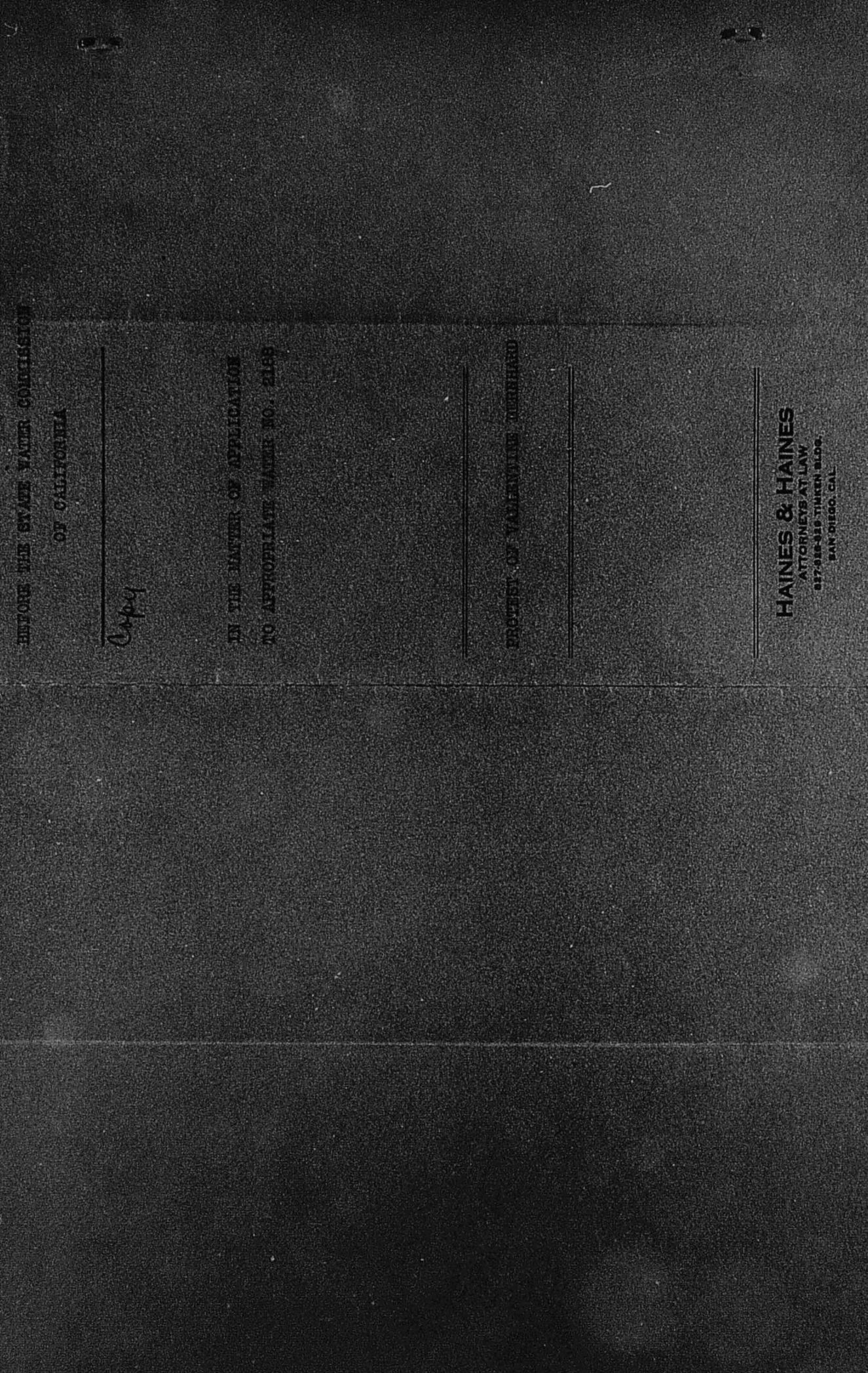
22

(Fr



TIMKEN BUILDING

& HAINES



STATE WATER COMMISSION OF

CALIFORNIA

ANSWER TO PROTEST OF VALLENTINE BERNHARD IN THE MATTER OF

APPLICATION NO. 2188.

To the State Water Commission of California #74 New Montgomery St. San Francisco California. Answer to protest by Vallentine Bernhard against the granting of an application by San Dieguito Mutual Water Company to appropriate waters of Escondido Creek for irrigation purposes.

In the matter of the above-mentioned protest, applicant wishes to hereby set forth the following in answer thereto and in support of the application:

1. No important sources of ground water of quality suitable for domestic or irrigation uses exists along the lower reaches of Escondido Greek or, more properly, the upper end of San Elijo lagoon, a brackish salty arm of the Pacific Ocean, as was proven by extensive efforts of Gardiff Irrigation District to secure a suitable water supply for the irrigation of only nine hundred acres from any locality in this entire region. The results of this District's efforts were finally submitted to the State Department of Engineering and were held to be sufficient cause for

rejection of that District's plan as then proposed. 2. Applicant's plan will not deprive protestant of such water supply as he is now able to derive from wells. 3. Contrary to protestant's statement that only 40 acres of applicant's lands are riparian to Escondido Greek, its property, Rancho San Dieguito, comprising in all some 8,000 acres, adjoins and crosses Escondido Greek, and of this total area 3,949 acres is in the watershed of and therefore tributary to Escondido Greek, thus making applicant one of the principal owners of riparian lands.

To heed protestant's request would prevent an important 4. development, and such action would serve no purpose whatsoever;

WHEREFORE, applicant requests that protest be disregarded and that the application be granted.

San Dieguito Mutual Water Company,

fatchers By

President.

San Diego, California, May 24, 1921.

Ed Fletcher Papers

1870-1955

MSS.81

Box: 49 Folder: 9

Business Records - Water Companies - Volcan Land and Water Company - San Dieguito System - San Elijo - Protest before State Water Commission by riparian owners at San Elijo (Escondido) Creek (#2188); permit #905; reply



Copyright: UC Regents

Use: This work is available from the UC San Diego Libraries. This digital copy of the work is intended to support research, teaching, and private study.

Constraints: This work is protected by the U.S. Copyright Law (Title 17, U.S.C.). Use of this work beyond that allowed by "fair use" requires written permission of the UC Regents. Permission may be obtained from the UC SanDiego Libraries department having custody of the work (http://libraries.ucsd.edu/collections/mscl/). Responsibility for obtaining permissions and any use and distribution of this work rests exclusively with the user and not the UC San Diego Libraries.