NATIONAL ARCHIVES & PUBLIC RECORDS SERVICES
OF PAPUA NEW GUINEA

PATROL REPORTS

DISTRICT: WEST SEPIK

STATION: AITAPE

VOLUME No: 15

ISBN: 9980-911-09-3

ACCESSION No: 496.

PERIOD: 1964 - 1965

Filmed by/for the National Archives of Papua New Guinea, PORT MORESBY - 1945

Sole Custodian: National Archives of Papua New Guinea.

Papua New Guinea Patrol Reports

Digitized version made available by



Copyright: Government of Papua New Guinea. This digital version made under a license granted by the National Archives and Public Records Services of Papua New Guinea.

Use: This digital copy of the work is intended to support research, teaching, and private study.

Constraints: This work is protected by the U.S. Copyright Law (Title 17, U.S.C.) and the laws of Papua New Guinea. Use of this work beyond that allowed by "fair use" requires written permission of the National Archives of Papua New Guinea. Responsibility for obtaining permissions and any use and distribution of this work rests exclusively with the user and not the UC San Diego Library.

Note on digitized version: A microfiche copy of these reports is held at the University of California, San Diego (Mandeville Special Collections Library, MSS 0215). The digitized version presented here reflects the quality and contents of the microfiche. Problems which have been identified include misfiled reports, out-of-order pages, illegible text; these problems have been rectified whenever possible. The original reports are in the National Archives of Papua New Guinea (Accession no. 496).

MICIONAL ARCHIVES OF P.N.G. - WAT ANI.

[Co	ontents for Vol.	15]	PATROL REP		AITAPE WEST SEPIK · AC	CC. No:		
ı	PERORT No:	FOLK)	OFFICER CONDUCTI		AREA PATROLLED	MAPS,		FICHILI No:
	20× 1964/65	1-7	H.F. SABBEN	PO	PORTION ATTARE WEST COMST	MAP	27.7.64-30-7.64	
[2]	3041964/65	1-10	H.C. SABBEN	p.0	PORTION ATTHE ENST COAST	MAP	8.9.64 - 14.9.64	
[3]]50F1964/65	1-26	H.F. GABBEN	P.0	EMST COMST CENSUS DIVISION.	MAP	28-10.64 -19-1-64	
[4] 604 1964/65	1-24	H.F. SABBEN	P-0	PORTTON WEST INLAND CENSUS DIO	HAP	20.1.65 - 26.1.65	
[5] 704 1964/65	1-11	H.F. GABBEN	P. 0	ISLANDS CENSUS DIVISION.	MAP	10.3.65 - 13.3.65	
] 5156 ANO		£.					
[G	100 1964/65	1-17	P.J. RUSSELL	P.0	ATTARE WEST CORST (MICE) ATTARE WEST		4.8.64 - 15.11.64	
						1		
I								
]							
[.]	1/						
E								
E]			1		.,,		
E		56						
E								
E								
1							Mark National State of the Stat	

SEPIK DISTRICT PATROL REPORTS

1964/1965

AITAPE & SISSANO

Report No.	Officer Conducting	Area Patrolled
2 - 1964/1965	H.F. Sabben	Portion Aitape West
3 - 1964/1965	H.F. Sabben	Fortion Aitape es st Cosst. Portion But- Boiken (Wewak)
5 - 1964/1965	H.F. Sabben	East Coast Census Div.
6 - 1964/1965	H.F. Sabben	Portion West Coast In- land Census Div.
7 - 1964/1965	H.F. Sabben	Islands Census Div.
SISSANO		
1 - 1964/1965	P.J. Russell	Aitape West Coast (part) Aitape West Coast Inland (part)



TERRITORY OF PAPUA AND NEW GUINEA

PATROL REPORT

District of	SEPIK	Report No2.	64/65	
	H.F.Sabben			
	TION AITAPE WEST			
	EuropeansP. RUSSI			
	Natives 2. R.P.&. N. G	1.0.		
Duration-From. 27./	.7./1964.to30/7/	/19.64		
	Number of Days	THREE		
Did Medical Assistant	Accompany ?NO			
Last Patrol to Area by-	-District Services	/19 64 .		
	Medical /	/19		
Map Reference	ITAPE WEST MILINO	H SERIES		
Director of Native Affair PORT MORESBY.	EN THE PEOPLE OF TITHIN RHAINDROM GO	DVT. PLANTATIO	N.	
24/8/1964	Forwarded,	de a	District Commission	er C
Amount Paid from D.N.I	Damage Compensation E. Trust Fund	£		

Department of Native Affairs, Konedobu, Papua.

26th August, 1964.

The District Officer, North Sepik District, W E W A K.

PATROL REPORT NO. 2-64/65 - AITAPE:

Receipt of the abovementioned Patrol Report is acknowledged with thanks.

Be careful in selecting the post site.

The people's attitude appears satisfactory.

Please keep me informed on activities in this area.

(J.K. McCarthy)



TERRITORY OF PAPUA AND NEW GUINEA

Telegrams

Telephone

67-3-2

If calling ask for

2 O AUG 1964
FORT MORESSEE

District Office, Sepik District, WEWAK.

17th August, 1964

The Director, Department of Native Affairs, KONEDOBU.

PATROL REPORT NO. 2 ATTAPE

The attached is from Mr. Sabben, the Officer-in-Charge, Aitape.

As you know funds have been made available from the Border Davelopment Project for the buildings and it looks as if we have a local contracter interested.

(J. E. WAKEFORD)

Encl.



Mr

Telegrams
Telephone
Our Reference 67-1-2
If calling ask for

Sub District Office, AITAPE.

4th August 1964

The District Officer, North Sepik, WEWAK.

PATROL REPORT 2 - 64/65

AIMS
To inform the SISSANO and WARAPU people of the proposed Patrol Post site within their vicinity. To locate and survey per chain and compass ground within Sissano (RHAINDROM) Government Plantation suitable for the satablishment of this post and an Administration school.

RESULTS

The plantation was looked over and inspected on Tuesday 28th of July and two possible sites tentatively chosen. Chain and compass surveys were carried out on these blocks on Wednesday, further investigation was carried out for other possible sites however none were found that had a suitable area.

The distance from SISSANO village and the swampy/ low nature of the termain limited the possibilities such that the two shown surveyed sites appear the only feasible and reasonably possible locations.

Survey site (1) proposed for the school, is located on fairly high ground compared to most of the plantation and has a possible extension area to the West of "K & L". Site (2) proposed for the Patrol Post has possibilities for an extention of 7 chains to the East and further West though the land does tend to slope towards the Pit Pit as shown on the accompanying map. Good firm land is available North of the boundary to the sea which would make for a more attractive site and give a larger area, this extends 8 chains out to the high water mark and is unused, vegitation being predominantly Fir trees. The local inhabitants do not claim nor use this land as it has built up since the Plantation's inauguration. Although this is specifically what is not wanted per the District Officer's instructions, I feel that a section of this land could be taken into the Post area without cost to the Government and be beneficial to it, however your advice on this proposal would be appreciated.

LOCAL REACTION TO THE PROPOSED POST

with the SISSANO and WARAPU people on the evering of the 29th July. They expressed gratitude to the Administration for this inxita move to build a post in their area and wished to show their appreciation by supplying all materials (of the local type) free. This proposal was turned down and an explanation for doing so given, they accepted this The appreciation was, I feel, genuine.

EDUCATION

The question remains as to whehter the proposed school be a preparetory or standard five or both. The following figures are submitted for your consideration from Mission school records.

	boys	Girls	Total
Prep	52	71	123
Std 1/	55	34	89
Std 2/	56	47	103
Std 3/	44	35	78
Std 4/	13	17	30

Approximatly 150 children of school age live at AROP village.

14 teachers; 3 Europeans Sisters, 1 "A" Certificate, 1 "B" Certificate and 9 permits to teach. The standards from information gathered is reasonable but not high.

Miller-(H.F.Sabben) P.O.I.C.

SISSANO PLANTATION.

PACIFIC OCEAN

UNCLAIMED BEACH LANDS.

FUR TREES AND LIGHT GROWTH.

Low LANDS
URAD FOR THER GROWING.

292 6960 A

PROPERTY PLANTATION BOUNDARY

MAIN TRACK

DRAINAGE

PACIFIC OC PACIFIC OCEAN UNCLAIMED BEACH LANDS. AND LIGHT GROWTH. LOW LANDS NATIVE LANDS DRAINAGE

Parisie Ocean. NATIVE LANDS Ropuses Sites Scars. 1 in = 5 over PRCICIE OCEAN. (2) SCALE. 1 in = 5 chain



TERRITORY OF PAPUA AND NEW GUINEA

PATROL REPORT

District of SEPIK	Report No. 3 - 64/65
Patrol Conducted by H.F.S.	ABBEN P.O.
Area Patrolled PORTION AITAP	E EAST COAST. PORTION BUT - BOIKEN (WEWAR
Patrol Accompanied by Europeans.	SGT. R. GREEN R.A.E. (Bombs Demolition)
Natives	I CPL. R.P.& N.G.C.
Duration—From. 8/. 9/1964	to.It./. 9.,/19.64
Number of	Days SEVEN
Did Medical Assistant Accompany	7
Last Patrol to Area by-District Ser	vices I / 6 /19.64
Medical	I3/7/190t
Map ReferenceARMY FOUR 1	ALLINCE SERIES
Objects of PatrolLOCATE AND 1	MAKE SAFE ALL EX - WAR EXPLOSIVES KNOWN IN
THE AREA CO	ERED .
Director of Native Affairs, PORT MORESBY.	
	Forwarded, please.
2110/1964.	District Commissioner
Amount Paid for War Damage Con	
Amount Paid from D.N.E. Trust Fu	
	ind

ula

MIGRA

67-8-11

Department of Native Affairs, Konedobu, Papua.

20th October, 1964.

The District Officer, North Sepik District, WEWAK

PATROL REPORT NO. 3 - 1964/65 - AITAPE

Receipt of the above mentioned patrol report and a covering comment is acknowledged with thanks.

I agree with your remarks in relation to bomb disposals.

I, too, have doubts about the Yakamuls.

(J.K. McCarthy)

MIGRAT

67-8.11

67-3-2 /2 OCT 1864

District Office, Sepik District, WEWAK.

7th October, 1964

The Assitant District Officer,

PATROL REPORT NO. 3

Please thank Mr. Samben for his report. However, comments.

I may be wrong, but I feel that it is up to the members of the bomb disposal unit to dispose of the bombs and not leave it to the native people.

person who can confirm the appointment of a Juluai and I feel that he will went considerably more than a line in a report. I feel the same way about the Tultul. Give us more to go on.

ADULT EDUCATION - I hope you are right, but knowing the Yakamuls, I have my doubts.

What do you want. The report says "a clearing has been made by them for use as a football or basketball field, in what way can this social improvement of theirs be aided by the Administration?" Do you want equipment.

I couldn't agree more with the remarks on education, but there is little we can do. The Education department is stretched to breaking point.

Let me know the results of what you do regarding the damage done by stock. Animals Trespass Ordinance No. 4 1953 commonced 3rd September, 1953, maybe of some assistance to you. If I remember rightly, the gist of the ordinance is that it is up to the owner to keep him stock in, and not up to the land owner to have means to keep stock out, but check this.

DISTRICT OFFICER - NORTH SEPIK

>c.c. The Assis Director, Department of Native Affairs, Konedobu

21st September, 1964.

The District Officer,

WBWAK.

Attape Patrol Report 3/64-65 - H.P. Sabben P.O.

Remoring Safe Wartime Explosives.

- 1. Please find attached field Officer's journal 1.8.64-18.9.64 Mr. H. Sabbe copies of above patrol report and erelevant camping allowance claims.
- 2. Paragraph 2 of the introduction of this patrol report is now incorrect. Further mortar bombs have been reported at Tadji, and bombs at Yakoi and Seleo Reland. These will be inspected and reported within the next few weeks. In addition it has been reported that the on the 9.9.64 has not been covered by the villagers as instructed by Sgt. Green. Apparently they are frightened to carry out the instruction.
- The Administration has been committed to building a school at Falcamul. Land is about to be purchased or this purpose. It is planned to visit the area next of children can be promised despite the distance on hildren can be promised despite the distance some a boarding school in the area. Parents of children from some a boarding school in the area. Parents of children from something of that nature and people near the cohool people to ensure that a school to cater for their own children can be established.
- 4. Once the Raihu bridge is completed it is fairly certain that children from Vokan, Pro and Lemieng can be catered for at the Aitape School. A tractor should be available from the council to bring in their food say, twice per week.
- 5. The patrol officer is being asked to prepare a claim for co-courts destroyed by Mission captle, for submission to the Mi sion as thorities.

MIGRA

In



TERRITORY OF PAPUA AND NEW GUINEA

In Reply Please Quote

No. 67-1-2

Sub District Office,

18th September 1964

The Assistant District Officer, AITAPE.

PATROL REPORT 3 - 64/65 (SPECIAL)

Herewith please find and original and two copies of the above patrol report.

Conducting Officer..... H.F.Sabben P.O.(1)

Area Patrolled...... Coastal portion Aitape East Coast.

Wewak Sub District, West Coast (portion) SOWAM to BUT.

Personnel Accompanying Sgt R. Green (R. A. E. Bombs Demolition)

Corpral Sowaikere 6645 R.P.N.G.C.

Duration Of Patrol..... 8/9/64 to 14/9/64 - seven days.

Last D.N.A. Patrol...... 1/6/64 to 6/6/64 - five days.

Last D.A.S.F. Patrol..... 6/9/64 to 13/9/64 - eight days.

Last P.H.D. Patrol 13/7/64 to 29/7/64 -

Map Reference..... Army Four Milinch Series: - Aitape (E)

SUain (E) & (W), But.

Objects Of Patrol..... Locate and make safe all known ex war

explosives.

(H.F.Sabben) Patrol Officer (1) DIARY.

ıla

Per attached Field Officer's Journal folios 25 - 26 paragraphs 48 to 55 inclusive.

INTRODUCTION:

The primary aim of the Patrol was to accompany Bombs Demolition Expert Sgt R. Green through all coastal villages East of the Aitape Sub District Office to BUT Airfield in the Wewak Sub District. To aid the above Army N.C.O. in locating wartime explosives and in making same safe.

This patrol follows up Fatrol 9-63/64 and clears this Sub District of known ex wartime explosives.

The patrol followed the flat coastal plain except for a few small hills located between SUAIN and MATAPAU villages and between MATAPAU and SOWAM villages.

ACHIEVEMENTS:

A total of 13,000 pounds of wartime explosives were located and made safe, in all cases these were buried where found thus no damage to locally owned property was incurred.

A list of villages and explosives located in the area of same are as follows;

	AITAPE	1 x	500	Lt Bomb
(TADJI) {	VOKAU PRO LEMIENG	1 x 30 x 26 x 1 x 12 x	25 100 ? 500 3	Lb " " Kilo Bombs A.A. Shells Lb Bomb
	PAUP	Nil		
	YAKAMUL	2 x	6	Teach Marral Dans
	ULAU	1 x 3 x	250 500	Lb Bomb Lb Bombs
	SUAIN	Nil.	(see	Rpt. 9-63/64)
	MATAPAU	2 x	500	Inch Shells Lb Bombs Lb Bombs Inch Shells
				Lb Bombs
	MISUAM	1 x	500	Lb Bomb
	BALAM	1 x	500	Lb Bomb
	BUT			Lb Bomb Kilo Bombs
			-	

(5)

ıla

OBSERVATIONS AND COMMENTS.

CO-OPERATION: In all villages concerned co-operation was sought and found with no trouble. Nervousness was expressed in many cases when first handling the bombs however no refusal to work was put forward and after the first burial all seemed happy to complete the other work. Both Sgt GPEEN and myself supervised the first bomb disposal at each village and had the same crew bury subsequent similar bombs after same having been checked and found "safe".

ROADS & TRACKS:
This patrol followed the coast from AITAPE to BUT with only occasional walks into the bush where no tracks were available to inspect explosives. For the most part the track fallows the old German road, now pegged for much of the proposed SOWAM - YAKAMUL road. Walking on this track is easy and pleasant, most river and creek crossings being made on the beach where wind and tide have, in the case of smaller creeks, blocked the mouths, and, in the larger rivers, narrowed and shallowed the mouths. A long fairly dry spell facilitated easy crossings.

Beach walking is necessary in a number of instances, ie before PAUP, before YAKAMUL, DEIA to SUAIN, half of SUAIN to MATAPUA and from MATAPUA to KAUK. These walks aend to be tiring due to the soft sand.

One bridge across a creek at YAKAMUL (1) needs repairing and orders for the renovation of same were left.

VILLAGE OFFICIALS:

Reference my Patrol Report 4-63/64. The Luluai KAMIES and Tultul DRANGET of SUAIN villago have retired for reasons of old age, a short election held suggest TAKAI to be the new Luluai and SABWO the Tultul. Both performed their duties well whilst the patrol was in their area. Could confirmation of these appointments be forwarded please.

HOUSING: Generally very good, a number of new structures are in various stages of completion. One house at YAKAMUL (2) not occupied and in a state of collapse was ordered to be demolished. Another in a similar state at ULAU (1) was ordered to be demolished as soon as a replacement house is available.

ADULT EDUCATION - RESULTS:

la

A recent course held at WEWAK and attended by a group of YAKAMUL people has had a beneficial effect on their village. The YAKAMUL group of villages has always suffered from internal squabbles and disputes, the present Officials are old and have little control over their people. Since this course the participants have manouvered themselves into being a younger and more active committee to help the Officials. Talks with some of these younger men revealed that they want firm trading prices, an outlet for their produce, (they have this and it was explained to them what they should do with regard to hiring power canoes). A clearing has been made by them for use as a football or basketball field, in what way can this social improvement of theirs be aided by the Administration?

With this "spark" I feel we have an oppotunity to break through the current lethargy and make practical suggestions which would effect their economy, this is essential at this time as money has been allocated for the SOWAM/YAKAMUL road for a period of two years and, unless cash crops are planted now, no real economic return could be expected until a few years after the roads completion.

REST HOUSES:

These are located at the following points; VOKAU, LEMIENG, PAUP, YAKAMUL (1) & (2), ULAU (1) & (2), DEIA, SUAIN and MATAPAU within the AITAPE Sub District thus giving the coast an adequate coverage. Those at YAKAMUL (1) and MATAPAU are in poor condition however new structures are in the process of being erected.

MISSIONS;

All this area East to SUAIN is pro Catholic, further East to BUT Catholic and DIVINE WORD teachings share the village members. In the AITAPE Sub District unmanned Mission stations exist at LEMIENG and SUAIN. One priest lives at ULAU and runs a small school.

EDUCATION: For the AITAPE Sub District only.

Mission schools at LEMIENG and ULAU have European teachers, (the LEMIENG priest/teacher is, at present, absent), however, they cater only for the very young. At present no Administration school exists in this area though land is available at YAKAMUL for an Administration makes school and teacher's house - a boarding school in this area could cover some 1,700 people, children could be drawn from PAUP, (West by three hours) to ULAU (2), (East by three hours walk).

Populations are as follows;

PAUP........385 YAKAMUL (1) 238 YAKAMUL (2) 455 ULAU (1) 399 ULAU (2) 257 1734

The three villages, VOKAU, PRO and LEMIENG immediatly East of AITAPE and across the RAIHU river, are in need of a good school, the present Mission school is not adequate for the Educational standards needs of this area. With a total population of 490 it is difficult to work out whether (1) A seperate school is required, or, (2) if, once the RAIHU bridge is completed, a "school tractor/truck run" be established for transport to the AITAPE school. By tractor it would be approximatly 12 hours from AITAPE to LEMIENG, the furthermost of the three villages.

AGRICULTURE:
This field was not gone into very much this patrol due to available time being given to the main aim of the patrol bomb demolition.

New plantings of coconuts were in evidence throughout though large tracts of grassland still remain unused, mainly around TADJI, ULAU and SUAIN. Complaints were made that pigs destroyed young plants and that cattle on TADJI also destroyed those planted by the VOKAU, PRO and LEMIENG villagers, this latter case has been, and will again be, taken up with the Mission and their cattle tendants. With regard to pigs destroying property the owners were warned of what could happen to their pigs in cases of recurring destruction and, where the pig owners were known, replacement of seedlings was ordered.

Copra production could be improved greatly especially with the increased numbers of canoes and outboard motors within the Sub District, however, to date little has been achieved, mainly through lack of organization and petty squabbles relating & to hiring rates. It is intended to have the Council canoe, when constructed, make scheduled runs along the coast for the purpose of bringing in copra. Meanwhile an attempt will be made to have the canoe owners offer their services rather that to wait until called.

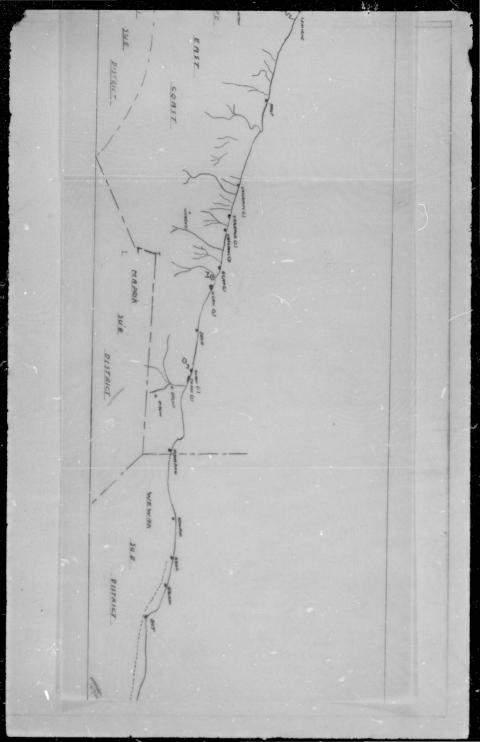
COURT HEARINGS - DISPUTES:

Nil Court hearings. One dispute settled.

END OF PATROL

(H.F. Sabben) P.O.







TERRITORY OF PAPUA AND NEW GUINEA

PATROL REPORT

District of Report No. 5 . 64/65	
Patrol Conducted by H.P.SABBKE P.O.	-
Area Patrolled RAST COAST CAUSING DIVISION	
Patrol Accompanied by Europeans	
Natives 1 RePet BoGoC. CONSTABLE	
Duration-From2810/1964to31/.10./1964 & 3/11/64 to	19/1364
Number of Days	
Did Medical Assistant Accompany.	
Last Patrol to Area by-District Services	
Medical 13/	
Map Reference	
Director of Native Affairs, PORT MORESBY.	
Forwarded, please.	
/ /19 District C	ommissioner
Amount Paid for War Damage Compensation £	
Amount Paid from D.N.E. Trust Fund £	
Amount Paid from P.E.D.P. Trust Fund	

67~8~74 67~8~74

MIGRAT

June 4th, 1965.

The District Commissioner, Sopik District,

AIRAPE RATROL REPORTS Nov. 5. 6.7/64-65

Boomist of the three area studies forwarded by your memorandum 67-3-2/1559 of 11th May, 1965, is acknowledged.

2. Hr. Sabben has compiled comprehensive detailed reports which will be extremely useful for assessing the practicability of the proposed Local Covernment examining and also as a bank for future work in the area by efficers of this and other Departments.

3. I enticipate that the consolidated submission on level Coverment expension based on those studies will be received in the near future when the necessary attention will be given.

The Malum

Units dalled a Lady

19 MAY 1965 Dept. of District Administration, Septik District, WEMAK.

11th Hey, 1965.

Assistant Platrict Commissioner, Sub-District Office, ATTAPE.

AITAPE PATROL REPORTS NO. *, 5 and 6

Receipt of the above numbered Patrol reports of patrols conducted by Mr. Sabben, Patrol Officer as area studies for the extension of the Siau Council is acknowledged.

The reports are well compiled and have some very interesting figures in the reports for the area study for the extension of the fam Council.

The consolidation of these reports and recommendations on the extension of the Siau Council is being made by Mr. Pege District Officer (Local Government) and you will receive a copy of this when prepared.

It is essential that the Assistant District Commissioner should make appropriate commonts on a Patrol Report and this must be done on future occasions.

(J. S. WAKEFORD)

A/District Commissioner.

>c.c. The Director, Department of District Administration,

Who here 3 are lunders

An. Salked has consulted iterations actively reports which is a

le extender without for future work is the area

also on a beans for future work is the area

I and injust that the consolidation hatman and

le otherwise will be received as the man future

CaG. Astron L.S.

7 12 10

Dub-District Office,

The District Commissioner,

ESTAGE AGEOGRAPHICS

AREA PATHOLESON Aleage Nest coast and inland.

OFFICER CEMEDOTING: 2.F. Sablem P.C.

10:00 MARIAN BE: I nomber R.P.N.C.C.

Area statt, in compute, routine administration and pro council survey.

Digition: goth Cotober to Mist Cotober and Ird Hovember to

NOTAL DAYO: 21 putrol days. ose attached field officers fournal roller 30 to 34 pages, 92 to 311.

N.F. BARDER

67-1-2

Altara. opik District.

10th December 1964

The District Commissioner,

ANA MUNY NUMBER NO. 5 - 64/65

WINTRODUCTION.

Marapad village is the junction, in the Aitape Subdistrict, of the TORAICALM Sountains and the coast. Soving New towards the Flags Government Station the coastal plain extends and widens to a point on the Makhu ziver, (Census Division boundary) where the flats are approximatly to 7 miles wide.

and inhabited only in the mountains are rough with few arable valleys persons distributed between 7 villages, (see attached map). Mainfall is heavy with no distinctive seasonal charges, vegetation is of the rain forest type, the soil is not rich, possibly due to the predominance of limestone in the area. A system of tracks lead in a crosent through the inhabited region beginning at Sulin, (private airfield operational and a very fair small ships anchorage), and rejoining the coast at ULU (1) where there is another operational private airstip but no anchorage for ships. Both airstrips for Gensma only.

and extends for some 50 miles from matricell has to altable.
The constal fringers is relatively high with sandy soil, this slopes down to swampy mage type land beyond, however there are areas dry enough for regular use as gardens. Small hills occurre at the base of the Tomicanki sountains, is around chance, Auda and saintannal. A constal track from altable must connecte up all the constal villages and joins the bowns read in the swam and tropical further inland. Wegetation consists of mage wamp and tropical main forest with occasional small patches of must grandland.

Contact by the Administration in this region dates back to the German times, Atsape being one of the first German establishments. Administration influence is strong though in this Consus Division a degree of apathy is orident, no doubt resultant from the limited benefits either social, connecte or relitable that they have received from the Administration compared to less contacted areas. No new cargo cults have manifested thomselves in the area

N POPULATION DESTRUCTION - TRANS

statistics forms are available thus the old form is attached.

The birth rate increase to steady with 83 increase for the 1963 period and 143 for the 1964 year - the latter is ever in 18 south period. The present population for this Communication is 4029. Absented: is fair throughout the area except for Yalanth (2) which has received after their period, complaints about this save being received since the patrol and are being attended to.

A series of tracks connect up all villages within the

and Delikiki. See attached map for further details as to walking times, location etc.

C/ SOCIAL GROUPINGS.

A total of 22 distinct social groups reside in this area, (as shown on the attached map). A number of these comprise of a varying number of hamlets, these are as follows;

CHAROK.....2 hamists..... Tohnak & Charok
CHIMAFMILI.4 hamists..... Kamukala, Mosorcin, Flauru & Makolokn.

Anuk & Labumin.

MADGAIR.....2 hamists..... Korugo, Wabou, Walabon, Mor,
Wagainil & Kelci.

PAUP......6 hamists..... Majir, Anopari, Tamalisng,
Chakila, Zamburi & Imamu.

PRO......5 hamists..... Waimismin, Waiteinlaliuru,
Waimmin, Waiteinlaliuru,
Waimmin, Waiteinlaliuru,
Waimmin, Maru & Imam.

SUAIR (2)...3 hamists..... Salial & Jaksong.

ULAU (1)...3 hamists..... Chiman, Ulabara & Ulau*t.

ULAU (2)...3 hamists..... Warubien, Kunai & Babion.

VOMSIS......2 hamists..... Walus & Vomsis.

YAKAMUL (1).5 hamists..... Ananam, Biriciam, Biamalou,
Arelin & Heir.


YAKAMUL (2).4 hamists..... Biarappics, Farakilu.

Manana & Walpohebieng.

family though no recognition is now given to them as "family" groups. Marriage is either within or outside the hamlet or villiage but abides by the rules of blood kinship marriage, is one carnot marry one of one's own kin. In most cases the hamlet script side by side in the one cannulty or village hower some healets exist side by side in the one cannulty or village hower some healets reside between five minutes and 2 hours walk from the bulk of their village population. Residential land is a defined block within the village for each hamlet however garden and Sage land is scattered and interspersed with plots belonging to members of other healets. Only village land boundaries are extinctly recognized by all. The operational unit is predominantly that of the skepte family; extended family, hamlet and village one-operation or community efforts are limited to, office growing for the latter two and house building and secassional cocount

The language pattern is as follows:

YAKASUB (1) }	ALXEG	
ULAU (1) ULAU (2) SUAIN (1) SUAIN (2)	ALI	bialect change only
VOZAU }	AIGHT	



AFUA (HUKU VIIInges ANJING

A system of "Prosice" relationships exist between some groups within their own language group on such projects as the local management is insufficient to undertake. Co-operation and acceptance outween villages of other languages is excellent.

Villages with reciprocal relationships are as follows;

VOKAU MAZAPAU SOSSIS CHAROK (TOHAUK) PRO RALBE ASAPAS MINOR LEMINO BALUP WAKINGA LASUAIS

MAU (1) SUAIN (1)

Further affilkations exist between MATAPAU and SOFAM, (MEMAK Sub District) and PAGE, both YAKABULe and the islands of ALL, SILEO and AUGE. (one language), this labter is a trade relationship only and does not bind PAUP or either of the YAKABULe to one enother.

D/ LEADERSHIP

Appendix (b) comprises of the list of influential men in each village. An most cause that follows the traditional system though cases of leadership through personality and experience are in evidence, this indicates a change though a very slow one. Subsequent Council Elections will confirm this one way or the other.

Appendix (B) lists the names of all present Labesia and Tultule in this Consus Division. Further to my report /- 64/65 concerning the appointment of a new Luluai and Tultul for SULIN (1) and (2), the following information is noted.

Imiumi; Yakai/Walkalas - Mil emildren, fairly substar shal orep of cocounts by local cide-line been to gad case for lighting, has visited all major centres a sorted on a trauler for one years. Was in EAVISIG for the war. Father was a local big sum only.

Tultul: BABAN/TAGUAN - 4 children, fair crop holdings, visited RAGANA a RADANG as a optr-Gasles once for refusing a lawful order, spont war duration at GAAIA. Fither was a German of Score's cook.

These two have done an excellent job to date in their provisional status and confirmation of their appointments is requested.

IN LAND THREETS A MINE

Throughout the Geneus Division Land tenure and inheiritance follow the most contact in two Gathon, IF A system of rotating gardens for local foods TAMP, SAUGHO, INFA, YAM

TARIOCA, Bahamad and Fampano. A number of spades (ex army), assist in the gundening and acces and bushimives are in adequate supply. Inheritance is from father to son and only goes to a some on the occasion of there being no make, land reverts again on the male resoluting maturity.

The MANAPAT villagers are the only ones with an idea on the land tenure conversion scheme, this results from their working on the Sunah soldier Resettlement blooks, they fool this system has some good points however they are waiting to see the thank results on individual holdings before constituing themselves. All other committees were dublous, mainly from lack of a clear picture of what is entailed. From observation I feel their attitude to be that the present inheritance system is adequate and a lot of good arguments would be required before they over considered a changes.

Cach eropping is in it's infancy only, copra and coffee being the proposed banks for the coonsay, (see appendix (A) for crop figures). The drive for increased plantings has had come effect and, though not large, the increase in this field is start. Cocomits are in all but two cases in this field is start. Occomits are in all but two cases in this field is start. Occomits exist at ULAU (1) & (2), both being healed one can unail efforts exist at ULAU (1) at (2), both being healed to enterprises. The ULAU (2) effort has approximatly 3000 trees to it's credit while ChAU (1), just begin ing, has only 400 old—the effect of good leadersip against poor is very evident in this example when the time factor is considered.

gardens, (see appendix (A)). These range from an individual's efforts, shrough those of the extonded family, haslet to village emborperaces. For the most part healots operate communal coffice gardens. Trained BAIRVIK coffice workers supervise most gardening however in all but one case (CHRAVALLI), the plantings are not meanly adequate emough to allow even a small profitable income. The intention is that, once planted under the shade trees, the coffice be divided up with each man receiving anything between 50 and 100 trees.

The land used for communal planting of cocomute are, in both cases, communally held land, coffee is divided, come gurdens being on communally held land and some on land belonging to one of the sen in the enterprise, one case exists where the land comer is not one of the planters, this courses at DEEA where the land comer, the TULTUL of ULAU (2) is not one of the planters, this business wide of this arrangement has been listed in the village books of both villages by Mr LALBERT A.DEC.

B/ LITARACY

Small mission catechist schools exist in the following villages:

BALUP CHAROK LABUALS	1 teacher 1 teacher Bot operating		children children		
LAMILIEUG MATAPAU	3 teachers 1 teachers		children children	(10	sep 3)
MARIN	1 teacher	13	children children		
ULAU (1)	1 teacher 3 teachers	66	children	(50	utd.2)
YARAMUL (102)	1 teacher		children		

of these only ULAS school has any auropean supervision, heated had until Jose of this year. The highest observed will be std. 2 only is school with this std. in what at Comp only started this year), an area has been set and at transfer (1) for an Assimistration school, figures and all relevant information was substited by El A. B. S. Mills A. B. C. on our file 26-1-1 dated 14/10/6; to the District Impostor. This area has the majoras

required, the need, the desire and the long history of contact to have a school in their region. All six schools, (covt. and hi sion), lie in or west of Allais and give a fair coverage in their locations, nother organisation has a worthwhile school kest of Allais, the Government effort is hil and the Mission almost uscless to criestwences, in the only students to date over 5td. (1) are the very commandation of the Government to a higher school. With the completion of the Government to a higher school. With the completion of the Government and this lack of opportunity for Education will be felt more accusely.

A total of 148 adults can be considered literate or semi literate. The Cenaus Division has 6 maios scattered within it, one of these will so when hat a maios sapears to work after leave. Interest in radios appears to be high heaver few questions apart from direct memetary ones are brought forward for explaination. If A typical recurring question is one the price of Copra, quoted as \$75 tkriing per ton and they get \$15 to \$25 per bag (4° per pound local price). Radio towak and Fort Eurosby are the acusal stations listened to.

Students outside their home villages the Tollowing;

7 at Wewak 5 at Habaul 1 at Lao

2 at Altape 1 in Amstralia

Of these 4 are in standard 7, mil being in any higher games. A further 20 odd from surrounding villages board at the Unit school however this is the first year and prep only has been taken in.

One student, Kalli Addition of ULAU (2) is at school in Australia, the standard reached is addressed by the local people.

J STANDARD OF LIVING.

The living standards are good throughout this Census Division hosever it could be improved from the materialistic side by further use and acquisition of European made artsfacts. Such goods have an even distribution throughout such that the average family has the following:

Family of sixt 1 shirt 2 Species 1 Hair trousers 1 Fork 2 Endogme 2 Endogme

labour to earn money, most earned to some only and this usually results from currying Patrol equipment during the year, (see economic development de N). Very little effort is made towards a business economy partly due to lack of transport and part to general apathy in this regard, as shown in (A) the earnings per male varies between 10/- and 425 per a use.

Rusing and general sanitation is good, all but a few coastal houses are of the migh walled style typatied by the rest houses, the older type are councied by elderly people for the most part and as they become dilapidated the new type structure is being ordered built. The seven inland villages have 50/50 old and new style, again, as new residences are required the high walled type are being ordered.

Aid Posts exist at; TAKANUL, ULAW and SUALS thus Medical attention is available to all sithin 4 hours walk of any village on the court. Somets, Waldida and Adama situated between SUALS and a MATRIK Aid Fo of - the latter is preferred for

reasons of easier walking. LABUIAN and MIALT villages combine with some DEFINIER villages in the use of an Aid Post administored from DREIKIKIR.

The steple diet consists of; Sage, Taro, Bananas and pig with an occasional tim of meat as money is available to buy mass same.

H/ MIS ICHS.

The order of the Catholic Franciscan Mission Minor operates throu hout this area with no opposition, Mission establishments existing at LEMITHO and ULAU, (rely the ULAU station manued at precent). A possibility exists that a new establishment will be set up at SUAIN (1) next year.

only the older generation returning continuition. Some its allorded by the mission include schools of negligible standards in villages with a selection system for students to study at of villages with a selection system for Educate to Study at ST. ANNA or the WATERPLATE school, at Aid post established at WLAU, a source of sale for locally produced Sago, (sent to the Aitapa Islande as a Mission transaction), a small trade store at WLAU and a project to introduce cattle to suitable coastal speak villages, (see N/).

Some 28 persons are employed by the Mission in the Census Division, most as Catechist/teachers, with labour employed in keeping coconut pleatings and airstrips cleared at SUAIN and Only one priest now resides in the area.

I/ NOW THE LUMBER.

One major copra plantation exists in this Census Division, this belongs to the Gatholic Mission and is leased by W & R PARER LDT, and is situated near TADJI Aerodrome extending work to the RAIMU river. Members of PRO, VOLAT and LANDAGE VILLAGES WORK OCCASIONALLY AS CASUAL Labour however the potential names income to these villages from this source is not realized. Gopra and seffew produced by local villages is bought, egain, copra production is for below that which is possible and coffee is understandably vary limited due to the lack of many acture tress - aget coffee holdings being under two years old.

one person evalled kimself to this work. The Administration has a standing contract of £40 per month with the villages of YOKAU, and LUMINE to cleam and out the grass of TADJI mirfield and this forms the basis of the monetary income for these three villages.

As per section h/ a small number of local people are employed by the Sission is this Commun Division, work being matnly general labour and Catechist/teachers.

With the RAINU Bridge being completed economic on in the Vestern region of this Census Division oros production in the Western region of this Census Division will improve; The SOWAN-YAK/MUL road will negate the transport problem and most commonly veiged argument against the transjort problem and most commonly veiged argument against consmit devolutions in villages hast of Yakawat. The initial use of this devolution in villages hast of Yakawat. The initial use of this devolution with the lowever, over a 5 to 6 year period productivity who will be little however, over a 5 to 6 year period productivity who will be a supported by 200% or more as the young trees become productive (see appendix A of Economic Areas).

See M/ for possibilities of a monetary income from readwork over the next 18 months on the SCHAM - YAKAMUL road.

J/ COMMUNICATIONS.

(see map), however membrages exist only at MATAPAH and SMAIN and those for small ships only. Venicular read od of out venau, Fac and

ASSELANCE, (Chinapelli is connected by a rough but passable road), the only wehlcles are two tractors used on the FARNI plantation, a Missian owned private enterprise leased plantation. Tracks connect all villages, the max major one going along the coast and eventually to SCAM where the road to WHAK is at the moment. Another circles inland trans STAIN to ULAN and connects the seven inland villages. Minor tracks connect TOMAUK to CHARCE and AFUA to FARN - See attached may. Nork is in progress and manney allocated for the SCHAM - YAKASUL road to completed by 1966. Beyond TAXANNUL to proposed extensions of the read follows the coastal track for 95% of it's course. I doubt that the river crossings (bridges) are in the best locations, (per surveyors page). Alternative cites were not cought by the patrol heaver bridging the mouth of a winding river does not appear to be a personant solution, (in this I do not profess to be an expert, they are merely stationate of my belief).

Airfields exist at TADJI, ULAU and SUAIN, the for at it a Covernment upkept ex war sirfield suitable except for width for DOSS, the latter two are Mission sirfields and suitable for Greenes only.

Money is allocated for a bridge over the RAIES river, whis will allow transport for use in economic development for the vallages cantioned in pera (1), (Verau, PRO, and LEMIES) and Causal Land alarmy will be in use again.

A road to comment CHISAREAN to TADJI will open this area which has many young command trees and the posple the will to improve. An area set saids for reset itement, 400 scree, will need the road before being evelishe for leasing. To date this willings has cleared a road of the required width and placed suitable bridges of local material cross the creeks. This road is about 4 miles long with river gravel avilable at the CHIBARLAN and for covering the existing clay surface.

d former small aircraft airstrip at ulou could be oleared and re opened and used , (Kumai covered to 3 feet high only), this is apart from the present Mission Airfield being used.

W TECHNICAL BRILLS.

The following list shows the total technical skills of members in this East Coart Commun Division, of these approximatly I are absent from the village;

Caryenters 21
Drivure 14
Boatagrow 52 (all present in the village)
Glorks 3
Rechemics 8
Plumbers 4
Teachers (cort) 3
A.F.O.s 3
Painters 8

L/ STAGE OF POLITICAL DEVILOPEDAY.

in this area dates to the German times of occupation however limits achievements have been made in the fields of social and economic of development compared to other here contacted places. A form of yof apathy ecome to exist in these people in seeing themselves bypassed by as many other meas - the burder development at VANIMO I feel to be the big contributer to this apathy. Schools have never been set up apart from the sission of orth, commonic development was left in their own hands to a large extent up until recently, probably due to the difficult transport problem. A few suggested crops were allowed to "lapse" through lack of following up. IS Fearmts and Rice.

Hene of the people in this Geneus Division have taken the time to find out the workings of the SIAH GOURCIL - sec O/ for attitude towards L.G.C. as regards political development.

Talks were given to the people whilst on this patrol covering the functions of the House of Assembly, economic development and their area development, the functions of the Local Covernment Council and the connection between L.C.C. and the overall government or House of Assembly.

The people are pro Administration and have faith in the comdesinistration as is evidenced by their willingness to join the Council in spite of their fears, allocate lend for schools and pleat new props if suggested by this office, (try scain those crops that failed before, rice and peanuts) see N/.

One can in the Consus Nivision has visited a meeting in TERAK as an exservor for a Local Severament Conference. The Monorrable Measer of the House of Assembly MR IMSOON PITA has walked through this Consus Division twice and given talks, once before and once after the elections, however, comprehension of the machinery of Askinithration is still vague. VORAW, FRO and IMMIMIO, being close to AITLYPK, have a better understanding but even here it is an inadequate scapeshomaion. I believe that they understand the basic principles well enough however the complexities of actual administration; law, finance ste confuse and complicate the practical side such that when asked if they know or understand any of it they reply with a negotive.

M/ BOGNOMY OF THE ARGA.

See Appendix (A) for the totals of economic trees in each of the Census Division villages and the average cash earnings of the indiciduals.

The total annual production of copra as of 1963/64 is 10 tors, all being produced by the villages of VORAU, PRO-LENIERO and CARLANNIA In previous years constal traders and some from other villages however inconsistent runs by the traders and small copra production by the local villages led to the eventual feilure of this business relationship. No markets gereaming is practiced spect free some Sage sold to the Attape Islands during the good season of April to Revember.

A negligible cash carning is made from in contage, at the grankers and the production of gold in the mountain villages accounts for some 20% of their cash income. The bulk of the money extred on a result of memual labour in some form of labour employment.

region though after talks, and with the aid of individuals who know the workin s of the Go-op movement all villages to be on the GOMAN - TAKAMUL road agreed that it would be worth their while to join a Gooperative when the road passed through their willages.

Two individuals have made outstanding efforts as business non, one as an individual, (TAPI) and the other as as the organizer of a local "society" enterprise.

1/ Ex/Sgt Major TAFI - Ex Folice, has approximatly 3,500 Caffee trees, all work is done by himself and his immediate family.

2/ Inlust ASIMAU - Of ULAU (2), has organized his hasled in a Cocomit planting enterprise and k has to date some 3,000 trees planted.

Setither of these two capley men, all workers have shared in the plantings.

R

As par 3/ the number of communal efforts in plantings is increesing (see size appendix A of this sub-booking), most communal efforts being applied to earlie plantings. Communal afforts apply also to gold production in Pulthice, sapes, somais and Labusin, in these cases the holders of uning permits act as bone boys and supervise the dignin; and adulting of a group of five. Two systems of dividing the resulting account, it they split all the income between all workers and, 2, they fill a small bettle for each man i.a. concentrate the product to one man it a time. The former is the best system however, both are working at the secont (see R/ for gold production potential).

As of this patrol Walinion, Asspan, Tomsia, Labusia and Charok all mine for elluvial gald, this is an increase of Josefa and Charok since my first patrol in February of this year. Octual production varies from 1 profain bottle full every 5 washe of work to 1 in a weeks, an average r turn on a bottle is 225 and usually 5 or 6 work in one group, hence the income so derived varies from 21 per week to 225 per week (see M/ for further potential).

The people of Belup and Melin had a newe as pig release in or efforce of floors the advocated outfloo and occanity as an accessary (pigs were destroying gardens and causing uncenitory conditions within the village). Orders were left with them, that they could resume pig relating on the condition that a large area was fonced and fenced a fair distance from the village and that any deviation from this the pigs could be ordered to be abendanced as any deviation from this they have no elternative economic enterprise other than coffee and occumits, the latter do not thrive and both cases a necessitate rough carrying of produce to Sucin (2s and 4 hours respectively) which I don't that they would do. For appendix y present order as far too low in number to efforce and occument them, with sufficient plantings now, predestion would not be effected until 1971 or latter. They are shown for their pigs and know how to reluc them and this would afford at least accessional linears within a to 1 years. The result of this suggestion was a "we'll think about it, I have confidence that this project will be taken up.

An increase of from 5/- to 10/- taxation in these 7 inland villages was not with no difficulty scoopt with the older son not sable to leave and work but aligible for taxation, oversall 10/- is well within their means for both old and young alike. The coastal people found no difficulty in paying an annual 10/- tax.

The Mission cattle at Tedji, the cause of some dange to locally comed gordens, will be moved to a new site at the Seihu thus climinating further compleints. Most claims sure over 6 annths old and could not be enforced, herever all will be submitted to the Mission and a mutually acceptable compensation will be supplied.

N/ Possibilities of Expanding the Secnosy.

All villages with the exception of Deis have an abundance of land thouch only the courted people and the land concord crops on it. The acuntain villages have scattered patches of unitable arable land, the scattered mature of the patches together with the long and ardous walks with produce elimits the practicability of further cash cropsing, though, as seen item, because willingness to try. Deis Village is a settlement of some laburin people on Uleu II land dating to pre-war years, the land occapied is sufficient for substitutions food and could support a few someonic forces, however no personnels sufficient income could be obtained from such crops about. Fro and Vokau villages lost such of their land to the Mission fresheld grants early in Althor's not leasunt, however sofficient remains to live a fair income if pleated of the scattest crops and the close presimity to Tadji plantetion and Altaps to-noisy makes careal labour a good alternative source of mash income.

Both Labusin and Hibst villages oun fairly large troots of the coastal plain behind Ulau land and part of Ynderul land. Labusin owns land sast of the Bendrivap river and Hibst seat of it. Hibst has two healets, lohank and Charok already residing here and they intend to move to their old village site of Labus shortly, it is intended to begin gardens and houses, as of January 1965. The site appears suitable and has moter supplies locally - the fact that it was as elevillage afte indicates into saitebility. The present Minet site is 6 hard hours walk intended and on a soundain ridge with site is 6 hard hours walk included and on a soundain ridge with siteble gar. on land and building materials in short supply.

Lebuain is just beginning to talk of soving, no site has been selected nor has any definite proposal been made. The harlot of bein, as per paragraph 1, resides on Uzu 11 land, boundaries are fixed. one 3 femiliae of arms healt (Labusin) are trading pigs on Jucin 1 land, this is with the Lumin perpiss approved, if, has, labuain village sigrator to heir coastel land holding whose people could nove beet though there is arms y possibility the 1 families will follow the loss of 2 others and migrate into Augin.

Earliet gardening would prove uncommonic except for those vill gen made accessible by the Kathe Bridge, high transport costs and difficulties amounted plus the limited potential for male in stage steal makes much gardening amounted for villages, further east. Sage cals could improve with campo transport however the inlends are the only surket and all ocental villages try to sell excess eage there - the cach turnover is negligible.

Labour as a course of income is available, however, few of those meeding the mency take savantage of this, along the mark const complaints of "me source for mency" were plantial but whole villages failed to produce one men who engaged in casual labour. The main remean appears to be the distance from Altapose system is in force whereby them labour is in exceeds a number from each village are chosen thus ensuring a distribution, of money from this source. The Sowary-Venaul read villate a golden opportunity for labour and resultant cash, however the means and Matapous people have heard that imported labour will be used on this road, is there saything definite in this regard or does it depend on the countractor if may I have heard of a contract the total council and the administration re, read work, does this cover this particular road and does it include the total caphoyment of same council members?

The expansion of the gold mining operations is a heart-ning one with excellent results, previously only Walinias, Acapas and Labusin mined minerals, persits axisz in the following numbers: Walinias 3, Acapas 2 and Labusin 1.

shifting for soi, the former has tried 3 creaks and all produce gold, that two that produce gold, the potential at conda is much the case as slikings i.e. I proxim bottle full in 3-0 works or a return of roughly all per week. Cherok, with only one bottle to date filled it in 2 works, casily the best in the abdistrict and giving an income of £20 per week to the sorkers.

Orders were given for four non from Labusin to spend 2 weeks at Mosais and Waliniga to train in the similar, motheds then to try all the tributories leading from the hills into the main river, this will give a full overage west of messis to Labusin. The members of Albet volunteered to train at Charok them, with other Charok people to investigate the rivers on their land.

Five gold washing dishes were sold during the patrol: 2 to Walthiga, 2 to Wessia and 2 to Lebusin.

Considering that gold as alluvial deposits have been found as far wast as Karette in the west coast imland, it is a fair presumation that all or merly all the rivers off the formially mountains have some gold, the task nes is to determin those with the best returns.

All coastal villague have tried both peanuts and rice tosever, he follow up was made and the rice, through lack of a Saisable milling device was left and not me planted. Feanuts gree successfully but the lack of transport lad to the lapse in this enterprise. Angulries were made as to chather they would be willing to attempt both again if transport and machinery be willing to attempt both again if transport and machinery were evaluable, all villages without exception agreed to try again, on face value this is goed. A small local mark the greenest of the amended for parameter. It the amende market fully covered or our any amount in excess he sold? That volume tearrage) of fice is needed before the Government will put in a Redition for the processing of rice? It is understood that one is in ope atlan in Maprik, the labusin people had, in earlier years, a ment buller but claimed that it was too slow and impactationary and that as a result the local production caused.

Talks were given in all villages and stressed the Sounc of Assembly siz at economic development and the people's obligation to produce more now that the read and bridge were to be constructed. Cocovys plentings should continue to improve and many coffee gardens are only now ready to receive the first transplantings from the nurseries, thus a great increase in young coffee plantings should be in ovicence within the next 12 months.

Fishing and timber are improctical for the time being: suitable timber stands occur around Chimspells, hosever the fixed measuall has an adequate supply for the time being and will be else line time to come. He entable road yet achite to Chimspelli even if a source of communication were located. Fishing has no potential.

It is falt that the reaction to suggestions for increasing the see carning, even with increased work, would have the required effect. A perusal of Appendix A shows that, even with me can return today meet and perticularly some villagers are trying to propose for an increased asah senting, the problem is now over to moure modes of transport for produce.

As mentioned previously the read to Yabasal and the bridge over the Relba siver will open this area. Meraphile it is intended to run the council conce (to be completed in May, 1965) slong this conce at cost i.e. the cost of cartage to effect the cost of running, this cance will run as often as it can be fully loaded i.e. initially it is estimated at 1 wrip per ments and later to 1 trip in a weeks. With this in wind all villages producing cocamula were erosend to robuild their driers and to produce hot air copys. This, if it orks, will stimulate production prior to the completion of the read.

The local Mission is starting pilot projects of ontile in the villages of beain and Ulsa (Balap to join with Sudin for the initial few years). This project consists of a cows and I built initially with the first & progray being returned to the Mission and use being given to the supervising the sea a payment for his services. Both then villages have fair masts of Kumit granuland suitable for raising cattle. In the sense of Social a teach being I mile x I mile in area, water provision masts a well and pump. I Ulsa two smaller areas exact some a mile x 100 years, of these one is uncar young occanion, it is intensed to raise earlie on the squared land then transfer them when the occanion says big escaph and plant up the second area. Each villages claim williances to rense and tand the cattle if they are provided. Complicating the both the villages will be in the chastle rous cattle could be a fair



boost to their economy, with this in mind it is suggested that a recommendation as he was lit and, if possible, trainess be said to Salver River as soon as possible. It is felt that the deinistration should aid or take ever this project and puch it if the petential is god, under the present History progres 10 years or nors will elapse before any especial gain is made by the villages.

A scaple of heavy black sand has been foreward to the Mines Dept., Port Moresby for identification. This is the last send Acft with gold show washing and is identified with because of gold by the Actives. My own guess is either assessment or an exide of cilver, most probably the former.

Attitude to Hale 0.0.

Talke were given in all villages explaining the functions and reasons for training a native local government council. In all cases for was expressed on the tar question and the security of work (unputs) involved in the council. Both these queries ever succerted and all but a village voted an affirmative for equal entry (see Appendix D). These people are willing to join the council, however, enthusises is dulled by this fear of the unbown quantity - which about the target council and the council of the people of the people of the people of the council of the people of th join the council, however, onthusiase is duiled by the fear of the unknown quentity - what about the tar? Experience witnessed in the Bian council saw the tex rise to 22 in 3 years and acce of those villages are only just now 16/-. In talks with the villagers are only just now 16/-. In talks with the villagers are such trying to make a layer tax meals and remains each villages according to the potential into one or other recing each villages according to the potential into one or other recing each village according to the potential into one or other recing each village according to the potential into one or other the administration to present that a cartain truck is left in the administration to remark. With the overell intention which would take years to result. With the overell intention which would take years to result. With the overell intention of it will be equivalent to a low income council, i.e. of the it will be equivalent to a low income council, i.e. of the further 11,000 people to be included the eathered first year tax makes and if less developed areas can and are willing to go patential and if less developed areas can and are willing to go into the council it is felt that all of this goast who do included.

The five villages wishing to runnin emission the council area dumin 2 and 2 (since changed their minds), Malin, Balup and Charok. A total of 618 in the canasus division total government of 4,0.7. All five villages admitted that the council sould be, and is, a good thing but that they manted the rund and an increase in business economy first, the two facts is, that entry arts the bouncil is not determined by reads, i. that entry arts the bouncil is not determined by reads, i. that the business economy hoped for in the best 5 to 6 years hence was to ne avail in changing their at best 5 to 6 years hence was to ne avail in changing their at seast had to join first and they later, morningly as a matter the guarant had to join first and they later, morningly as a matter the latter would be gary with them - the latter point they quickly admitted as being a figurant of their insulnations and having no factual basis. having no factual basis.

a legar, present at Sucin, walking to Altage one, on salking of each ville, o, teld all to right and remain outside the council or mean had, if Smin could "ein the hisp" so could they. he dusin has, if Shain could "sin the hisp" so could they. From information exthered this appears to be an individual effort and not village organised, this man will be interviewed in the near future. The result of his tokes was to make it were rifficult to get the resaining descend villages to write for commoil entry. On rok was the early absolute williage and here account development is decidedly he reason, with gold being you at the rate they can produce it, this village has one of the best development potentials in the sub-district.



I strongly advocate the inclusion of all sent coast illeges supporting a claim to remain cuscide the commoil and the new implicit of the or two groups could load to decement in later years as coursed in Tabash and other areas.

Hounday

Enroughout this concus division housing was good. A number of mes atructures same ardered at blow 1 and 11 and integral, resembles the constant was a residence of the constant and the village officials tole that all new residences were to be const would be to a shallow lines to the rest house, i.e. higher walls and better ventilation.

accidentally burned down since the last paired, a court howing resulting from the former led to 3 youths and their permits ordered to construct a new residence. I hearings at Ribet for not complying the hearing at Ribet for not complying the hearing and the iscuring of new ordered.

The new root house at Yakozul 1 has been completed, and Ulan 1. No further work has been carried out at Matapau since the hast points! housever, this is due to the small make population and the fact that scatting and seem spent working on the court property of the small make the fact that scatting occurres.

Health and W. Syclene.

found to be in good order. The Justs a.P.O had sent in some equipment to Airage to collect his old equipment and what new equipment available.

What and Labuain attend an ald Fost supervised by end supplied from Devikikir, Josefa, Wellings and Asspon reside midway between Sasin (E have walk ever) and a Emprik aid Fost, most attend the latter as the walk is easier.

The Yakamul aid Post is unsamed following a dispute between the locale and the A.P.O. this is being resolved and an A.P.O. should be allocated again in the near future.

Education.

Catholic Sission Schools of negligible stenderl are scattered throughout this census division (see F) no administration school exists summed proliminary work has been undertaken for one at Famual and land is evaluable. Eith the long history of contact, sufficient number, eacomess to attend and last or my other calified school in the sequences to attend and last or my other what of Altere this area both deserves and urgently requires consideration. So, our file 56-1-1 of 14-10.4 to the District Inspector (Schools) for further information.

Africulture - Mormonic Development

See paragraphs N and N for the bulk of the interaction

An agricultural patrol is argently needed in this census division, the recepts are trying, not particularly industrially in most cases, but trying neverthe less. An agricultural patrol would enthusiase in that we are interested in their efforts. Coffee shade trees are sufficiently green in most gardens to caller for the

transplanting of seedlings, many murseries are being readied.
Some of the young plants need an experienced man to show the
correct pruning methods and alternative growing techniques; i.e.
2 and 3 stm trees etc. In most gardens a Bainyik Agricultural
traines is in charge, however they need supervising.

Further uses for an Agricultural patrol would be to an account of the possibilities of cattle in the Suain and consideration of the possibilities of cattle in the Suain and Ulan areas. What alternative crops or plantings could aid these rillages in the Torricelli Houstains and what acrosse could be put under rice at Each village considering the available land and man power.

Cattle and gold possibilities have been discussed under both M and M.

See Appendix A for economic trees.

Low and Order

1

- 3 Court hearings non compliance of lawful orders.
- EXCENSIVE WARRANT.
- 2 Maintanance of children.
- 6 Debts.
- 3 Assorted other complaints.

Village Officiale.

for confirmation of the Lahual and Tultul of Sumin. Other village efficials requesting to be retired, for the most cases we old age, have been requested to held their positions pending the outcome re their untry into the Council.

A THERETA

55		1198	1E99	134	5626	3244	54779	PSUNE	0,000	
1.		54	139	334	647		2380	2683	159	Voken
-2		46	569		1	1	2504	1362	×	220
2		109	355		259	30	12750	5349	266	Brandon
-4		12	88	,	553	2942	3700	969	160	Oldmeyedli.
		32 103	13		149		692	140	24	SEPER SEPER
NA.		15 80	190	,			37722	3346	420	dieg
44	3. 0. 0	200	92				5963	4942	246	Tablema 1
1-71		220	493	,	-		0471	7264	467	Yakamil 11
		20	12-	1		,	193	169	70	Chares:
1		83	178			•	4669	1235	419	T MINE
,		14	5		1059		0.00	234	93	Delo
,		18	100 100		22.0		6563	1327	265	Will the Til
100		24	,		i k	,	210	129	23	Miket
-		25	10				345	415	250	in and or
10		7.4	66	1			3777	727	92	THE STREET
-		Ti3	0.0				OFE	136	62	Acapes
*		*	164		583		1037	266	370	Sozdie
N		6	10	,	11.6		1570	284	3	Malte.
10	2. 3. 0	,	68	,	553		1130	327	103	delap
10.3	2. 0. 0	,	155				1240	1237	143	Justn (2)
-	2. 5. 0	34	73		241	272	1989	3402	269	Statin (1)
w	3.10. 0	30	255	•		,	1075	262	94	distribute
Eo.	-				NEE GITS	OTTO .	Contacts and property of the contact	Section 2	and the same of th	4 0.000

Minister (2) Brium Sandre (2) Brium Sensis Nachice Assence A	
Ainjung/suo Sakad/saisation Sakad/saisation Sakand/saisatiol Sakand/saisatiol Sakand/saisatiol Enrik/Saisatio Animal/saisation Enrik/Saisatio Matend/saisatio Enrik/saisatio Matend/saisatio Matend/sa	
salvey/terkam Come/acte Ti-baren/ida*psu Jaibal/Lalagu Pali-auth/relagu Pali-auth/relagu Pali-auth/relagu Baren/i-auth/relain Baren/auth/relain Baren/auth/relain Baren/auth/relain Baren/authos Apal*/relain Baren/auth Bar	and remain
Pary old - not very effective Pary good - probationary Good combrol but unimediately Good combrol but unimediately Good combrol but unimediately Pary good and de-operative Good and effective Good - wery slow withed Good - wery slow wit	S. NEW WIELD

(3)

1

AFFERDIX C

HAME	VILLEGE	BRIST MISTORY
merci/Ealclup	Estapeu	Fort All p t Mitapau - long stay at latter. I year visit to kee, I year h.k. Lesbrum. Not a big business man, father a Gorman policeran. Fomily obligations - 2 children.
Empitei/Heilowei	Entayau	Pive children, visited School and most of New Britain, no business enterpoints, Salled it years for odd, buretten with the Japanese.
saher/herak	Katapau	Three children, visited Rabsul, Kaviong and Las, secompanied a "meeta Jim" count entoner in this ered, small occount holdings, father was a toltul.
Teksi/Seinoism	Sunim (1)	He ablicam, fair ores heldings, visited smoond and Madene as a bosts- erow. Seeled once for fighting. War durviled in Enviorg, present Lulust.
cabou/Torkan	Swein (11)	4 children, fair crop holdings, visits to Medeng and Rebail. Gooled for discbeying an order. Yorked as empen- ter, father a german's assvert. Der duration at Dusin. present bulbul.
Sone/Note	Falup	5 children, fither a local men, visited land, Augrik and britithin. Gasled once for fighting. Local tultul at present.
Udutlop/Kumogiam	Belup	Hil children, visited the and Weenk for a period of 50 years.
Nameile/Urabature	Weggs) children, lerge land holdings, no visite away from the village, das some second issue.
Seusi/Seselin	Venais	3 children - visited Rabenl, Madans and Lac, side lulusi and tultul in their work, Tabber a traditional big men, no gaol. feir land holdings.
Ashilot/Kombin	Walinega & Anopas	Village molected, single, visited Mebeul, mids lumus and tultul. No gool. Father of no consequence.
Cholutum/Chelohuin	Labuain	3 children. father of ne consequence, visited Jalamous 12 years, 32 years of ver. Large land holdings. No gaol.
Dawaik/dimn	Labunia	No children. Tather imponeequential. 5 years in Jesse, large lend holder. never gooled, former 1.1.0. of Preibitic and Alves.
Peri/Perei	Hihet	a children, visited sel mate and Kavisse. Settor a traditional big more of Mihat. Golds once for fighting. large Vand holder.
second of Mundul	Minet	6 children. large land helder. Present tultul, fother a former a. A.C. (madisal tultul) mil gool. mil visits away fro this area.

MAMS	VZLLAGR	BRIEF HISTORY
Animou/Animora	91au 21) children, procus; lulusi and leader of an enterprising society planting occourts. Visited Same only, Bil gool. Bose boy of despe line during the sear. Pair land holding.
. Narasuo/Karbul	Dela	children, father a traditional big men. fair amount of land held by him. Visited Raboul only. We good, nil work duries the care.
Wiernbu/Maname	Dein	I children, his land holder, visite to lac, nort Morseby, Karteng and Rabaul. Stevadore in Karteng during jap openiation No gool. Justow of no consequence.
Deingirei/ipong	Vlau 1	5 children, a young men, fether a big Jen of the village, marks for the level missionery, he visite outside Ulan 1. Mil gad. Asrgo buy during the wor.
sensu/ssayi	Visu 1	2 children, present lulusi. Pather an old garmen lulusi. Geoled once long ago - doesn't know the reason. Been bey of cases line turing the war. Yisted Manus and Yavieng.
Telel/Seponer	Charok	5 children, father a Minet resident. 5 years in Womer and Metaul. Accompanied on A.M.C. A.U. for assault. Merge land holder present buittle.
Tapun/Tuxwel	Charok	d cidldren, father of no consequence. No visits any from situpe, Social case for assoult, large land holder.
folkut/Innert	Yokosal 11.	4 children, fother a previous to this visited work and habanl, worked no a been boy. who. J. w. curing war, Saught amound Maprik large land habdar.
kaboin/Asten	Yakumal 1	5 children, father aid lulumi, vicise to Madan, chile, varied as an A.P.C. around the sea years. Feir land holdings nil goal.
Waldel laws	Paup	4 children, risited most contras as a labourer as a supporter. Cargo boy at Frup during war, present consists member.
Pagent/Lamel	Povp	3 children. Mil visite cuteide Paup. Cargo boy during the car. Nil paol. Present constitue member.
dagasis/-		deliaren. Telhar big men only. Hit visite outside Allape. Feir land holdings but ousil coorant line.
/Alep/ambiet	Volcau.	4 children, father present lunus, good land holdings and good line of screenic manner, where there is a series of the series of

NAME	VILLAGE	BRISS HIUTORY
THE RESIDENCE OF THE PARTY OF T	-	
Animon/Animera	51 mu 21	3 bildren. present hulest and loader of en enterprising society pleating occumute. Visited Emma unly. bil gool. Zose boy of carge line during the var. Fair land holding.
. Harassa/Karbul	Dein	children, father a traditional big man. fair amount of land hald by him. Vioited mabaul only. We gool, nil work during the car.
Miarabu/Hanmuse	Dein	3 children. Me land holder, vicita to Lac, Fort Morseby, Karleng and tabual. Mercebers in Kaviang. In Kavieng during jap acception No gaol. Father of no consequence.
Deingirei/Aprig	Vleu 1	5 children, a young men. Inther a big man of the william, sorks for the local missionary, to what's cutoide Ulam 2. Bil gad. darge boy during the war.
Sensu/Senyi	View 1	2 children, present luluat. Pother on old garmen luluat. Gooled once long ago - down't know the reason. Bees boy of cargo line during the war. Visited Manus and Kovieng.
Telal/sehoneu	Charok	5 children, father a Mihet resident. 5 years in Menus and Raboul. Accompanies on A.H.C. s.U. for account. Large land holder present tuitul.
Tapun/Toursl	Churck	4 oldldom, father of no consequence. No visits any from attape, Social cone for cascult. Targe land holder.
alkul/Teneri	Yakasul 11.	6 children, father a provious teltul, visited decok and laboul, worked as a boos boy. Math. V. R. Gride wor, fought scound keprik large land halder.
ekaboin/Aitem	Yakumul 1	9 children, father did lulual, vicite to Hedray unly. Norked as on a.r.c. arrund the ser years. Feir land holdings nil gool.
Maidel/Hour	Faup	4 children, visited seet contres as a labourer as a carpenter. Corea boy at laup during wer, present committee member.
Popul / Lanct	Peup	3 children. Mil vicits cutcide Punp. Cargo boy during the way. Mil paol. Propent consists a member.
Jacoust-		I children. Father big men only, Mil visite outside allege. Fatr land holding but muchl communities.
/Alop/Sambiot	Vokau.	4 children, father present lulust, good land haldings and good line of apprenic

P	

NAME	VILLAGE	BOXES HINGORA
Morie/Assur	Pro	nil children. Hil vicite cuteide Altape. lorge lend bolder and fair line cach orope.
Niapo/Selson	Leniung .	4 children and violated Rebaul, nil court hearings. Endw land holdings. small soccour line. con is a mission technic.
apel/Dreidrain	Lenieng	4 children, viett to Lac. nil gack. good line of cocomut trees. frim land holdings.
Tari/Caken	Unimapell1	2 children. ex let. Major police. Sood consule business plantings. father a german lulus; dest work fone end is real villega leader.

		drawing a	RESIDENCE TENENCE OF SALESA SO SECURED.	W. TINKNOO	1200		
CONTELL	502	MALLES	AGAIBST	EDE	CONTYNET	SOMEVEY	ROMES
BYSTAN	10			23		,	
STANTE 1	(4)		N.			30	
ALL MATERIAL	,		62	1		83	Enved obenged their sinds and non
SATURE .	,		12	,		14	pes cometile
STATE OF THE PERSON NAMED IN COLUMN 1	*		10	,		13	
STEEDS	10 45		-	18		1	
NATHER.	22			23			
ASADAS .	11		*	16		,	
2.	36		ы	20		,	
17877	19			20		,	
DI DI DI	49		1	63			
TIERL	20		+	20			
T DETTO	52			00 No.			
CHARAN.	,		10	1		12	
II TRINIZIA	93		1	76			
THE LEGISLEY	34			49		1	
TARR	559		,	32			
TART	N			w		,	
DAT TAST	81			72			
2005	23			23			
MAZAN	36			40			
TERRITOR	145		1	22		,	
0	-						
	667		131	647		179	

11111111

This report is the first of four to open the whele sub-district with a view to extending the existing Sian Sennell to cover the sub-

has so the massan asonomy of this eres (last occas census division) and the Sub-District it is intended that 3 for rates should exist within the council, and each village, depending on it's sources and location, will be it can on other of those to trackets. Such general meeting will determine both the rates and what changes should present i.e. what villages should now into the higher/lower tax, brokets. In this regard the hoped for the scales village is at 10 to 1

SA - I THROADE

6

BRLONER 3 - 10/-

the Burt senst divicion,

Due to the approhencive affirmative elven re against entry due to the fear of high taxes. I recommend a sick increases in texts that will, ever the next 2 - 1 years, allow for an acceptance of the council in whole and not cause any rescalashit.

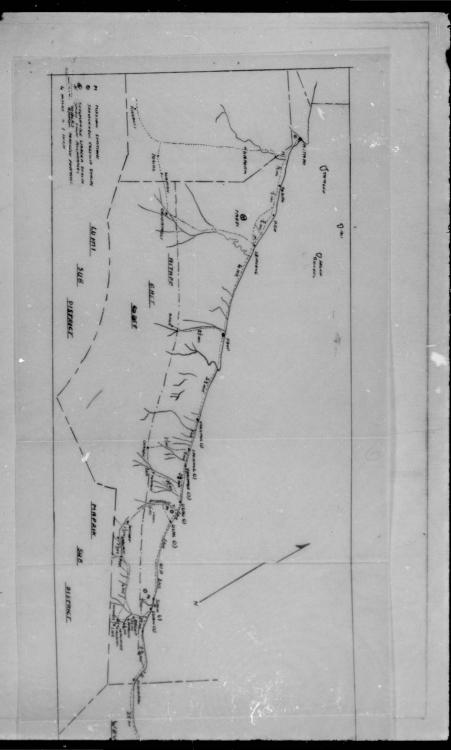
It is felt that this council should in chale or part be regarded on a low level souncil one be gramed uses aid from the administration.

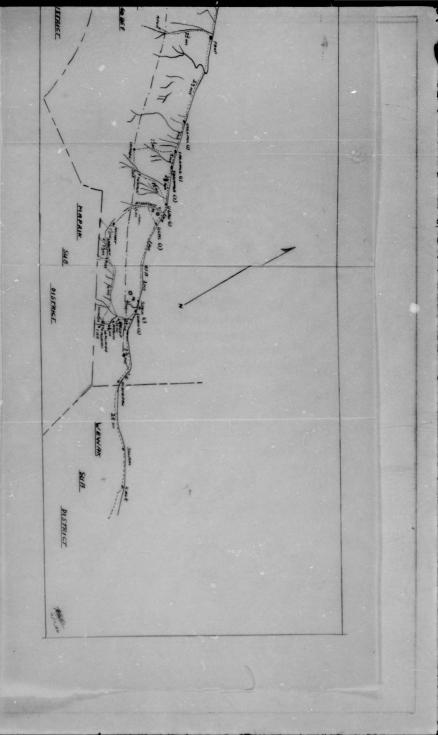
For the independent in 11,000 persons over a feirly large uses only \$700 - \$1,000 in expected in taxes. I winerity will be contr. buting the bulk of the income, present tax is \$2,000 for 1,000 persons in the size Council on it is or 1964.

this compily results from a four of the bet-bothen count are the But-Boilen bing the alternative council, and while the health affects which the better the better the better the best from seven (But-Beilen council) and is hour from task (to be in the untersion of the bind council). The local language extends from begun west to Kethper and includes them, Balen, Womels, Willings and language of the best the best the best the best the best than the best the best than the best than the best than council.

or the 5 villages to return a magative to joining the Council Dawin I and 2 (the largest) have cined changed their minds and over now pre souncil. If extension of the present time council in approved all of this has council should join, no isolated podests should be left outside the truncil.

On the cubmission of the canolning) reports a full recommendation report ourseing all will be submitted.







TERRITORY OF PAPUA AND NEW GUINEA

PATROL REPORT

	SEPTK Report No. 6 - 64/65
Patrol Conducted	by. H.F.Sabben P.O.
Area Patrolled	PORTION WEST COAST INLAND CENSUS DIVISION.
Patrol Accompan	ied by Europeans
	Natives 1 CONSTABLE R.P.N.G.C.
Duration-From.	20./.1/19.65.to26/1/1965 plus 2 days (field)
	Number of Days EIGHT
Did Medical Ass	istant Accompany?NO
Last Patrol to Ar	ea by—District Services. 16./2./19.64
Last Patrol to Ar	ea by—District Services10./2/1904. Medical30./5/1968.
Map Reference	
Map Reference Objects of Patrol.	Medical
Map Reference Objects of Patrol	Medical
Map Reference Objects of Patrol	Medical

67-8-73 67-8-74 67-8-75

RAT

June 4th, 1965.

The District Commissioner, Sepik Metrict, WEWAK.

ALTAPE PATROL REPORTS Nos. 5, 6,7/64-65

Receipt of the three area studies forwarded by your menorandum 67-3-2/1599 of 11th May, 1965, is acknowledged.

2. Kr. Sabben has compiled comprehensive detailed reports shich will be extremely useful for assessing the practicebility of the proposed local Government expension and also as a badis for future work in the area by officers of this and other Departments.

3. I anticipate that the consolidated submission on local Government expansion based on these studies will be received in the near future when the necessary attention will be given.

(T.G. AITCHISON) W AMPRICATION

67.8. 742

Telegrams DISADM
Telephone
Our Reference.......
If calling ask for



Department of District Administration.
AITAPE.
Sepik District.

26th February 1965

The District Commissioner, WEWAK.

PATROL REPORT 6-64/65 (AREA STUDY) PORTION WEST COAST INLAND CENSUS D.

AREA PATROLLEDPortion West Coast Inland Census Division.

OFFICER CONDUCTING H.F. Sabben P.O.

ACCOMPANIED BY One member R.P.& N.G.C.

AIMS..... Tax Collection, Census Revision, Pre

Council entry survey & wther routine

duties.

DURATION..... 20/1/65 to 26/1/65 inclusive plus three

single field days.

MAP REFERENCE ARMY Four Milinch Series - "AITAPE"

(H.F.Sabben) Patrol Officer PATROL+REPORT 6 - 64/65

AREA SURVEY

PORTION WEST COAST INLAND CENSUS DIVISION.

AIM

To carry out an Area Study in the Eastern portion of this Census Division with the view towards their entry into the SIAU LOCAL GOVERNMENT COUNCIL. To carry out tax collection, Census revision and other routine duties.

This patrel is part of four covering the AITAPE SUB DIST-BICT with the aim to incorporating the whole Sub District into the one Local Government Council and should thus be read in conjunction with reports 5 - 54/65 and SISSANO 1-64/65.

INTRODUCTION

Since the establishment of SISSANO PATROL POST the West Coast and West Coast Inland Census Divisions have been temperarily divided North South for reasons of easy accessibility. Sissano Report 1 - 64/65 covers the area West of this line and, with regard to Council entry, deals only with the inland Cansus Division villages. This report covers the villages East of this line but within the West Coast Census Division.

All villages in this area lie either on the Coastal Flain between the TORRICELLI MOUNTAINS and the Coast or on the small foothills immediatly North of this range of mountains, The whole area is in of the Tropical Rain forest type of vegitation with a rainfall varying from 80 inches near the coast to approximatly 150 inches in the Torricelli foothills. Sage swamp is in evidence right up to the base of the mountains.

The villages form a rough circle immediatly South (inland) from the AITAFE SUB DISTRICT station. A read runs inland from Aitape S.D.O. to the YALINGI river at WAUNINGI village and connects six of the inland villages, (see attached may). This read is in poor condition and passable in good weather bally to MAROK, from MAROK to WAUNINGI is virtually impassable. Rough walking tracks connect the remaining villages in an arc as shown on the accompanying map. The rough nature of this track is possibly due to the heavy rains of a few days previously though a track built on tree roots is difficult to negotiate at any time. No airfields exist in this portion of the West Coast Inland Census Division,

European contact dater back to GERMAN times though, wery little concentrated contact with an aim to economic or political improvment was carried out until post W.W.(2). The people are pre Administration and welcome patrols, no cargo cult activities are in evidence and, I feel, most accept that little can be done for them and have an apathy to suggestions of improvment. Transport difficulties put a dampner on any economic enterprises except gold.

POPULATION DISTRIBUTION.

See Appendix "A" for village populations and the attached map for tracks connecting the various villages. Over the past few years village changes have occured which alter previous maps considerably, the attached gives approximate locations and walking times. The YONGITEL/SELYOM settlement request to be allowed to move to their old SELYOM stte near KARAITE, at the moment SELYOM has the bulk of the resident population and both villages live on land purchased from LUPAI by the YONGITEL LUIDAI. The new location, to be discussed further within their own ranks, will be on SELYOM land and close to gold bearing streams I am interested in their making use of.

PATAWA village has broken into two smaller groups shown as

WOMAN and KIRIEL, (see map). A breakaway from KAPOAM now known as KAPOAM (1) now resides on the benks of the RAIHU river near the LEPROSARIUM as shown on the map.

Absenteeism as shown on the Population Register is inaccurate in that a number were absent taking their children to the BBS Mission School which began during the course of the Patrol.

SOCIAL GROUPINGS

Some 16 distinct social groups live in the area covered, of these YONGITEI and SEIVUM reside in the one village as do KARA and AUSI. PAIAWA is now divided into WOMAN and KIRIEL and KAPOAM into KAPOAM (1) and (2).

The basic unit is the simple family consisting of a man, his wife and children. Extended families cooperate in coffee and Coconut plantings and house construction. Vilinge units do initial clearing for economic purposes and Government maintenance work, these clearings are then sub divided into family holdings. Intra village reciprocal relationships exist for projects for which the available village manpower is insufficient, notably the patrol carriers and track clearing projects.

All these villages are of the "OLO" language group, this extends into the Western section of this Census Division and up into the LUMI SUB DISTRICT.

Intra village cooperation is excellent, for the most part this is determined by geographic location and manpower, however, within the whole "OLO" lamage with the exceptions of PUITALUL and KAPOAM cooperation is excellent. These two are somewhat isolated and within easy access to AITAPE. The primary reciprocal relationships exist as follows;

MAROK SIAUTE JUPAI KARAITE
AISERAP WAUNINGI YONGITEI KARA-AUSI
EES (NENGIAM) KARAITE KIRIEL
SELYUM WOMAN

Relationships with surrounding villages is also excellent, with CHINAFELLI, LoMI villages and other West Coast Inland villages West of the area patrolled. With the Council area villages little contact is made however the relations between them is cordial and no friction is in evidence except between PULTALUL and YAKOI, the latter is making great strides in development which is probably a source of "sour grapes" to the FULTALULS.

LEADERSHIP

There is no outstanding leader in the area, those listed in Appendix "B" are more from a traditional line of leadership rather than of enterprising and experienced young men. There is no evidence indicating a change in the accepted leadership pattern.

A list of village officials for the area is shown in Appendix "E".

LAND TENURE & USE

Traditional land tenure and inheritance fellows the most common form, that of rotation of gardens of simple family units with the eldest male as heir to land holdings.

No person holds an Administration lease though stepr are being taken to purchase some 500 acres on the BES read from the AISERAP people. The intention is to sub divide and lease this land to ex soldiers and landless individuals, (probably residents of TUMLEO and SELEO islands), for rubber or coppa production, with this the people will see the benefits of private individual ownership at first hand, to date there is no real understanding of land private ownership thus none of the Land Tenure Conversion shheme.

Cash cropping is in it's infancy both in existing plantings numbers and maturity. All on the BES read have small copra and coffee holdings, (See Appendix "C"), however no appreciable income could be made from same even if all were bearing. Further inland occomuts barely supply food, and coffee plantings are insignificant in number.

All coconut plantings are either individually or family owned, (father, sons, grandsons). Coffee is in all cases extended family joint enterprises, no individually owned coffee blocks exist to date. Plantings are tended by BAINYIK trained coffee assistants.

Most of these villages have migrated short hops at a time, from high in the TORRICELLI Mountains to their present positions over a period since the German occupation however each (except WAUNINGI & YONGITEI), have a fairly flat area of traditionally owned land on which they reside now. WAUNINGI is squatting on SIAUTE land and the Luluai of YONGITEI has purchased land from LUPAI on which the whole village now resides.

LITERACY

See Appendix "D" for literacy and numbers in schools around AITAPE and outside the Sub District.

The area has no radio in it except that belonging to the BES Mission. Interest in the radio is high along the BES road and at KAPOAM, in these areas news filters from the AITAPE residences very quickly.

STANDARD OF LIVING

This varies considerably from PULTALUL just outside AITAPE having an abundance of European type goods by comparison to such villages as KARATTE and KARA-AUSI. EES, AISERAP, MAROK and to a lesser extent, SIATTE, have a source of monetary income by working for the EES Mission, (See "Missions" and "Economy"). An average family has the following list of goods;

Family of 6;	pr trouders entries dresses laplaps plates cups sysons fork knives axes bushknives saucepans rasor holder	Family of 2;	2 pr trousers 2 shirts 3 dresses 2 skirts 1 belt 3 axes 2 bushknives 3 laplaps 4 plates 4 cups 4 speons 2 knives 3 saucepans 1 razor holder

Other items individually owned but not common enough to be called average include; blankets, lamps, towels, mosquito nets and torches.

Food consists of Sago, Kaukau, Taro and Bananas, very little tinned meat is used, wild animal life or pig (domestic)constitute the meat diet.

organizations. Community centres exist in the area, nor any youth

MISSIONS

The Catholic Order Of The Franciscan Friars Minor operate virtually unopposed throughout the entire Sub District. The only spark of opposition occurs at WAUNING! where a Seventh Day Adventist Catechist and his foller reside without causing any disturbance. A Mission station at BES is the religious headquarters for the area patrolled and is held in high esteem by the villagers.

The mission has aboarding school established from which students from all these villages visited, with the exception of PULTAIUL, attend. PULTAIUL children attend the ALTAPE Primary "T" School. This communal boarding school is one of a number of mission works which aid in binding the entire area into a knit group. The Mission has organized and carries out cane chair making and building blind making, both enterprises are worked by the local people with a cut for the mission, this provides the major percentage of the areas cash income. Other Mission efforts include the distribution of cattle throughout the villages (only just started), and the setting up of a series of trade stores cut of local capital and with the Missionary as business adviser. The local people claim a subscription of 15/- per person for these latter two enterprises over the past eighteen months.

Mission personell consisted last year of four Europeans and a number of indigenes - all local villagers, this year the staff position is uncertain until the total lay missionary complement is on hand.

This station is the most posative of all within the Sub District with regard to indigenous welfare dispite their "rake off".

NON INDIGENES

Apart from the aforementioned Mission there are no Europeans resident in this area.

COMMUNICATIONS

A poor condition road exists from ATTAPE through MAROK to BES. The branch from MAROK through SIAUTE to WAUNINGI is now out of commission - this is an expensive road to upkeep.

A check was made as part of the patrol for a possible bridge site over the YALINGI river, after walking the full length to YONGITEI at ne point is the width (river plain included), less than 100 yards, a few possible fording points were located however some work would be required and extensions would be needed from time to time as the river course varied. The District Engineer is considering putting a bridge near the mouth of the YALINGI as an experiment in low cost bridging.

A system of tracks join the various villages as shown on the attached map, these were slippergand rough though for the most part probably due to the heavy rains of a few days previously. Two tracks to LUMI Sub District exist, one from YONGITEI continueing up the YALINGI river and the other over the mountains from KARA-AUSI.

With the change of the PALAWA village location the access track is now through CHINAPELLI and down to TADJI Airfield, (both in the East Coast Census Division). A very rough track has been cut from KIRIEL to the old KAPOAM - PALAWA track, mainly for access to the PALAWA Aid Post, (see Medical & Health for further comment). I followed this track to the old road and down to KAPOAM and thence to AFRAPE, it is rough and the alternate route is suggested to subsequent patrols entering or leaving the area. This isolates the KAPOAM vallages which, it is suggested, be patrolled as a one night outing from ATRAPE. Because of lack of manpower permission has been granted to cease maintenance on the old KAPOAM - PALAWA - KARA-AUSI road and to concentrate on the new access routes. The resiting of the PATAWA Ail P ost will leave this track virtually unused, (See Medical & Health).

The Honourable Member to the House Of Assembly for LUMI has been trying to get an access road to LUMI from AITAPE, to date his main obstruction, apart from funds, has been the TORRICELLI mountains. The patrol heard that he had located a possible froute to finish at KARA-AUSI and aimed at surveying it's practicability, however, this was apparently not so, the KARA-AUSI people knew only that the LUMI road finished at the AITAPE/LUMI border. Orders were left to try to locate a possible road route, to clear same a little and to contact this office for such a survey to be carried out. It is realized that money for such a road will not be forthcoming in the forseeable future so no promises or reasons for hope were given to the villagers.

No Airfields exist in this area.

TECHNICAL SKILLS

Very few have any skills at all from this portion of this Census Division, a few are part trained in such work as carpenters however they could not be recognized as such. The totals of skilled and semi skilled persons may be seen in Appendix "D".

STAGE OF POLITICAL DEVELOPMENT.

Those villages on the BES Road feel and recognize that the SIAU COUNCIL is ahead and better off than they and they have the will to go ahead and want to join the Council. As with my 5-64/65 on the East Coast Census Division, talks were given on the House Of Assembly, it's work. The system of obtaining and distributing money, the relationship between the House Of Assembly and Local Government Councils, the work of the latter, their responsibilities and what they get from same. Finally, economic development, it's importance to themselves and Aitape and the Territory as a whole.

All villages not on the road seemed apathetic to councils, a form of recognition that it exists and that those in it are somehow different but "why" has not, it appears, entered their thoughts. The workings of the Administration are accepted but not understood, again, in some cases, I think the principles are comprehended but the intricies of finance and law etc. complicate the issue.

No representatives have visited Local Government courses or sat in on any form of intra District or Territory meeting either Political or otherwise.

On the Bes road the villagers are restive and seem to feel that the Administration is leaving them and concentrating on the West Coast Council villages more. The others didn't seem to care in this regard. All are willing to join the Council. The road connected villages with more enthusiasm.

THE ECONOMY

See Appendix "C" for total crop figures and cash income etc.

Copra and Coffee production to date is nil though a small number of coffee trees are of bearing age. In most cases the coconuts supply food requirments only and the coffee (bulk of it), is still too young.

No market gardening is practised though with their entry into the Council and subsequent use of the Council tractor for cartage purposes, those villages on the BES Road could attend the ATTAPE market on Saturday mornings. A small return is made by selling Sago o the Mission for it's own consumption, this averages out to 10/- F.A. per working male in each of BES, AISERAP and MAROK.

The total income is derived from one or other of, the Administration casual labour line, and, the various Mission enterprises

in and around BES. Throughout the area patrolled some 50% of the capable young men worked in ATTAPE for 2 weeks in a year and thus gained £3. The villages of BES, AISERAP, war MAROK, SIAUTE and WADNING! have had large weaving machines given them by the Mission on which to produce building blind from strips of the Sago Palm leaf centre piece. Usually six men work for one week and sell their sheets to the Mission for 5/= each, they in turn sell to the Administration for use in border development building projects. Individuals from all villages spend some time on the mission station making came chairs under the guidance of the mission father, the return for this work works out at 30/- per chair.

Returns from their cattle enterprises and trade stores group will be forthfoming in a few years time. The total outlay on the local people's part is, as claimed by them, 15/- per person.

The only "co-operatives" are those mentioned in the previous paragraph and under the guidance of the local Mission father. Co-opertaives as managed by the Trade and Industry Department de not exist.

We outstanding individual entrepreneurs reside in the area.

No difficulty is experienced in meeting tax obligations. It is recommended that those villages on the EES road have their tax raised to 10/- or 15/- and PULTALUL to at least £1. When one considers MATAPUM, MALIN and BALUP of the Rast Coast all pay 10/- and that RANU and SUMO pay the Council £2, PULTALUL, within fifteen minutes walk of ATTAPE station should be paying in the vicinity of £1 P.A.

POSSIBILITIES OF EXPANDING THE ECONOMY

Villages on the BES road as far as WAUNINGI plus the villages of KAPOAM and possibly KIRIEL could improve their economy through increased agricultural plantings, all have the land available and some source of transport, KAPOAM, just across the RAIHU river and KIRIEL, through GHINAPELII and down to TADII. Of the future plantings possibly rubber would provide a better income than either coffee or copra, this has been discussed within the Sub District Office and information sought however agriculture sanction and an Agricultural Officer for the work is not available.

The villages have tried rice and peanuts, rice failed through the lack of follow up, there was no machiners nor transport was difficult. Peanuts failed through the lack of what was thought to be a fair price by the people, again, it grew but did not thrive.

Timber is a definate possibility however the Franciscan Mission have a mill and use timber off their own land and supply mere than the Sub District's requirments thus the introduction of equipment to use the indigenous owned trees is impractical for for the time being.

For the villages more inland geld mining is suggested, KARAITE has a cluice box and has started mining in one of their streams, to date with little success however they have not yet begun working up the stream. YONGITEI/SEIYUM claim to have gold in two streams on SEIYUM land near KARAITE, the people were told to try the river and see it's potential. At KARA-AUSI four men volunteered to train at KARAITE and to investigate the numerous small streams coming off the TORRICELLI mountains down into their land.

Those villages on the road won't increase their crops any appreciable number while cash wages are available. A form of "2/6 in hand is worth more than 5/= later" prevails, the loss of sale for building blind could lead to increased plantings, this could covere

(16)

as there is no longer a demand for as much blind as they can produce. In villages off the roads the problem of transport is fully realized and increased plantings with the aim towards sale is not viewed with much enthusiasm. Gold is the only real possibility here at present.

ATTITUDE TO LOCAL GOVERNMENT

All villages agreed to join the council already established in AITAPE, this ready agreement stemmed mostly from a realization that virtually all the Bast Coast was willing te join and that we are siming at bringing all of the AITAPE Sub District under Local Government. The affirmative was easter and easier to obtain as the patrel progressed and each village realized that it's neighbour was "in". It was, I feel, more of a "shame" at staying outside the Council rather than a willingness, through understanding, to join. Appendiz "F" shows figures of village votes re joining the council.

Recommendations re three-dentry into the SIAU COUNCIL are shown under that heading as a separate appendix to this report.

HOUSING

In all the read connected villages housing was good, as were the rest houses. Villages further inland had good rest houses, however, the remainder were generally right on the border line, in all villages a number of structures were ordered either repaired or replaced. Notations to this effect were entered in the relavent village books.

HEALTH & HYGIENE

Two Aid Posts exist in this area, one at BES and the other being located at the old PAIAWA village site. At SIAUTE and WAUNINGI the people complained that they created an Aid Post at their own expense and that the A.P.O. was removed and is now at BES (See map and population figures). They requested that the Aid Post be removed and put at MAROK, the road junction of the BES and WAUNINGI branchem roads. They replied with an affirmative to the query as to whether they would move the Aid Post at no Govt. cost to the proposed site. The villagers were told that this would be brought to the notice of the Medical Assistant as has been done.

With the breakup and re - location of old PAIAWA into WOMAN and KIRIEL, the Aid Post which once serviced PAIAWA, KARA-AUSI, KARAITE and KAPOAM is now isolated some 2 - 3 hours walk from each place and on a track not being upkept, (See communications). The PAIAWA'S complain that they still keep the Aid Post area clean and do all whe work but that they have no adventage now as their walk is as long as that of the other villages. Again, this has been put into the hands of the Medical Assistant, I can see no real solution equable to all by any re-locating of the Aid Post.

General health appeared fair, Grillea was prevalent in the villages off the road, T.B. and Leper patignts come from these villages and others like them, a fair number are recorded as being absent in ATTAPE for one or other of these aliments. Very few ulcers were in evidence indicating that use is being made of the Aid Posts.

EDUCATION

BES Mission rebool takes both male and female students from all villages in this area patrolled except math PULFALULA (See "Missions") as both day pupils (local) and boarders, (distant villagers). The standard realized is std. 3 from which, this year, some 16 have been absorbed into the Administration schools at ALTAPE and YALINGI. This will not be a permanent feature thus in succeeding years the problem will be the Mission's to further

educate the people. One Mission school, that of the "Water Plate", takes the bright students from the AITAPE/LOMI Mission schools thus leaving, or will be leaving, 90% approximatly at standard three from which their only recourse is to return to the village - standard 3 is a negligible standard these days.

AGRICULTURE

Coconut plantings and coffee blocks were not found to be in good condition. In all cases hasty clean - ups had been made prior to the patrols' arrival. The coffee in many cases needs pruning and shade thinning. The lack of an Agricultural officer is having a bad effect on the young coffee trees which are 95% of the Sub Districts' total coffee plantings and which need constant attention.

VILLAGE OFFICIALS

All were found to be cooperative and willing to help, a list of the names of same and their respective villages is shown in Appendix "G". Nil requests for relief of duty were brought forward.

TAXATION & CENSUS

Tax was collected at the rate of 5/- per able bodied male, there was no hardship indicating the amount to be onerous. Census records were revised throughout.

LAW & ORDER

Nil Court hearings.

Complaints brought to the patrol's notice consisted of the following;

1 debt 1 compensation for a pig shooting Both forwarded to the A.D.C. LUMI per our file 76-1-1

3 bride price disputes (settled).

(H.F.Sabben) Patrol Officer

APPENDIX (B)

REAL & POTENTIAL LEADERS IN THE AREA COVERED.

NAME	VILLAGE	REMARKS
YERWAN/APAI	PULTALUL	Present village committee member, has a fair following, 1½ years in a Mission school, is pro Admin. Has a small business in supplying bush materials required in Aitape.
KIMBAI/TOPUL	MAROK	Present Luluai, 5 children, large land holdings, visited RABAUL,KAYIE- NG, MADANG & LAE. War duration at WAU as a corgo carrier. Nil convict.
KAMILA/WARPO	BES	Present Tultul, 2 children, large land holdings, visited RABAUL, KAV- IENG, LAE & WAN, War duration as a cargo carrier at MADANG, Nil convict.
ATENAI/AROK	SIAUTE	Old, nil children, Luluai of SIAUTE, large land holdings, visited RABAUL, MADANG, GOROKA. Cargo carrier at AITAPE during the war - followed through to WEWAK.
MANUWEI/MAUSE	WAUNINGI	4 children, small crop holdings. Visited RABAUL, MADANG & GOROKA, tim as alabourer in WEWAK. Child in RAB- AUL during the war. His father was the old Luluai.
OPOM/SAMGUR	LUPAI	Present Luluai - fair land holdings, has not visited outside the District 3 children. Nil convictions. war duration as a cargo carrier at MOEM.
KOMGELAN/TIALU	SEIYUM	2 children, small land holdings. 12 years with the P.H.D. has visited RABAUL only. War duration as a carge carrier between AITAPE & WEWAK.
IWAN/AINOL	KAPOAM	Nil children, large land holdings. Visited PT MORESBY, (as a police CON= ST. for 3 years during the war.).

APPENDIX (C)
VILLAGE ECONOMIC; TREES & ANIMALS, &, CASH INCOME P.A.

VILLAGE	POPULATION	COCOL	NUTS NEW	COF	FEE NEW	COCOA OLD N		PIGS	AVERAGE EARNINGS PER MALE ADULT	BANK SAVINGS BOOKS
PULTALUL	97	1621	1595	98	343		59	4	£5-5-0	3
	79	328	266	133			19		7-0-0	
MAROK	80	252	128	303			36		5-0-0	
AISERAP	133	318	263	199	12		35		4-0-0	
BES		1607	1671	383	303		68	21	10-0-0	1 x £50
SIAUTE	212	425	628	9	290		95	25	3-0-0	2 x £9½
WAUNINGI	75	248	230		71		29		1-6-0	20.0
LUPAI	36		61	2 28	100		12	7	10-0	
SEIYUM	60	20					8		10-0	
YONGITEI	43	6	31				26	Essa St	7-0	25 3
KARAITE	90	88	76				22	15	1-2-6	14.5
KARA-AUS	109	31	88				31	2	1-2-0	
PAIAWA	170	173	100	314		1	34	5	1-9-0	1
KAPOAM	110	78	46	10	190	1	100		5257757	6 x
TOTA	<u>L</u> 1294	5197	7181	1440	1209		474	79	AREACRES S	99

RECOMMENDATIONS RE ENTRY INTO THE SIAU COUNCIL

My report 5 - 64/65, under the above heading, should be read in conjunction with this recommendation.

As recommended in the above report it is suggested that three tax brackets be introduced into the Council when the inclusion of the remainder of the Sub District into it takes place. Villages will then be included into the bracket the Council feels them capable of paying, IE Bracket (1) at a tentative tax rate of £2 per adult able male to include villages where the economy is such that the average man is able to pay this amount. The SIAU Local Government Council is paying £2 at present. Similarly the 2nd and 3rd brackets for the less economically developed villages. It is suggested that the area covered by this patrol would/should come under the following;

Bracket (1) - £2	Bracket (2) - £1	Bracket (3) - 10/-
Pultalul	Bes Aiserap Marok Siaute Wauningi	Lupai Selyum Yongitei Karaite Kara - Ausi Kiriel Woman Kapoam (1) & (2)

The suggestion has been made that one rate should prevail throughout and the tax tribunal determin the individuals capabilities to pay. This leaves a distinct possibility that, through the ward votes, the total tax will come down to 10/- which is what the majority to be included want at the moment, in such case the Council would less and be barely above the Low level Council Status. The present Council population is 5496 and those to be included number 3401 thus it may be appreciated that, per wards, there is a good chance that if a total overall tax is to be levied it could and probably would turn out at 10/- and so cut the Council revenue dispite the increased population.

With the above arrangment the yearly tax meeting would determin the rates for each bracket and shift axx villages from one bracket to another as they saw fit. If it is within the Ordinances' powers cash wage employees could be forced to pay the ruling rate of bracket (1) thus A.P.Os etc would not be allowed a low tax rate merely through circumstance of posting. A further possibility is that absentees be presumed to be on a cash wage, this would perform a two fold task, if they are employed they can afford to pay and if they haven't work they should be in their home village anyway and could aid in having unemployed urban migrant residents of Terratory towns return to their home villages.

The 1963 L.G. Ordinance does not stipulate a specific arrangment for levying tax, could the above be instituted? and is it felt that it is practical if all of the Attape Sub District be included in the Sizu Local Government Council?

For your consideration and advice please.

(H.F.Sabben) Supervising Officer.

APPENDIX (D)

VILLAGE	POPULATION	LITERATE PIGIN	LITERALE ENGLISH	SCHOOL MISSION	SCHOOL OUT= SIDE SUB.D.	CARPENTER	DRIVER	PAINTER	CLERK	AG.TRAIN
PULTALUL	97	4		THE LEW COLUMN TWO IS NOT THE PARTY OF THE P		2		2	1	
MAROK	79	4		19		2	1			
AISEPAP	80	5		15	31 1E	3	1	1		10000
BES	133	四 開 当		24	3M 1F	2	1			
SIAUTE	212	6		45	1	3	1		1	2
WAUNINGI	75	7		10						2
LUPAI	36	5		4		2				
SEIYUM	60	1 8	3 1 2	} 22						
YONGITEI	43	4	100000	1						
KARAITE	90	1		14		1				
KARA-AUSI	109	3	10 M M	17		1 4				2
PAIAWA	170	2		20		1				1
KAPOAM	110	2		14		3	1-	-	-	7
TOTAL	1294	44	NIL	204	5	23	5	2	2	1 7

00

APPENDIX "E"

VILLAGE OFFICIALS

VILLAGE	LULUAI	TULTUL
PULTALUL MAROK AISERAP BES SIAUTE WAUNINGI LUPAI SELYUM	TEPU/ROPI ATUNAI/AROK KISINE/KOLO CPOM/SAMGUR	wamo/solu kamila/warpo erukau/mungasi sobi/salwaroh
YONGITEI	EI*TAU/APAM KAI*UEI/WALAU	TUTU/MANAUEI
KARA-AUSI	KAIMO/SALI MANAI/MOSU SEMBER/TAKAIU	SALUAI/ETIKAI KIOR/SIREN
PAIAWA	IWAN/AINOL	PANIU/SOTUM

APPENDIX "F"

VOTE RE ENTRY INTO THE SIAU COUNCIL

VILLAGE		F	OR			
		М	F	M	F	-
-	PULTALUL	16	19			
	MAROK	12	5			
	AISERAP	16	8			
	BES	13	7			
	SIAUTE	39	19		1	-
	WAUNINGI	19	14			
	LUPAI	7	8			
	SEIYUA	11	10			
	YONGITEI	6	3			
	KARAITE	1 14	13			
	KARA-AUSI	14	12			
	PATAWA	24	15			
	KAPOAM	19	16		1	

TERRITORY OF PAPUA AND NEW GUINEA DEPARTMENT OF NATIVE AFFAIRS

Folio No. 37

Station Borrape 4-6-5ABBEN FIELD OFFICER'S JOURNAL Govt. Print.-9301/1.62.-2,000 bks. Para. No PERPERANDENCE 2 ORTENZ ROCKE 24/00 TO march & SUPERUSED FIRST STAGES COUNTY AID PEST PROTECT 5 5 male complements DUTTES - CORRESPONDENCE 142 COUNCIL WEEK OFFICE ROUTINE DUTTES DUTTES, LOCAL COLORNOIST BOOKS OFFICE DUTTES 30/12 145 WORK, I DISPUTE & OFFICE QUITAS 31/12 146 OFFILE CORRESPONDENCE, COUNCIL 4/1/5 147 1 court, WORK THE LENGTS BES MIKERIP & MANCE THE COLLNELL SURVEY CARRIED WAS 6/1/65 149 STATION DOTTER + CORDESIVATION 2 LEYST HEARINGS & LENGUE RECES OR

> Total Field Days recorded this Folio = 2

Assistant District Officer to send Original to District Officer and Duplicate to Assistant District Officer.

TERRITORY OF PAPUA AND NEW GUINEA DEPARTMENT OF NATIVE AFFAIRS

Folio No. 38

Station Merry H. F. SABBEN Name FIELD OFFICER'S JOURNAL Govt. Print,-9301/1.63,-2,000 bks Para. No. Date CENSUS REGISTER FIGURES COUNCIL MONTHLY BALANCE FALL GOX THE CORDESPONDENCE PIN COUNCIL METTING P. m I count HEADING I DIS PUTE FOR ALL DEAGRIMENTS WEITTEN PATRICE PERSYED PUE NO INFORMATION RE COUNCIL EXTIMATES, RELYINE CEFFEE D4 4755 CLENCIL ESTIMATES PROCEDURE CUARED 147 RRITING UP ESTIMATES 2 DISPUTES IN THE COMPRESSION OF ESTIMATES FOR 1965, THE 19/1 Ellemperant memberson TALK with P.D. outry Assure & course Roso WORK CONTRACT POSSIBILITY RAIN DELETED PHYRIC LETTER TO COUNTY ENDINEER MR LEE 2 YAKARAL DISPLOTES with 3 70 come DEAT ATTAKE BY L'ROLES OSUE TO YOUNGE, WHERE WE THE YAMAN BLUEL FROM OF 16 WAS TO The Leveline FOR AFFORS 1846 BRIDGE SITE. Assistant District Officer to send Original to District Officer. Total Field Days

recorded this Folio =

Patrol Officer to send Original to District Officer and Duplicate to Assistant District Officer.

TERRITORY OF PAPUA AND NEW GUINEA DEPARTMENT OF NATIVE AFFAIRS

Folio No. 3.7

Date Date	Para.	% FIELD OFFICER'S JOURNAL GOVI. Print - 9291/1.67 - 2009 ENG.
- 5047.	161	
		BATROL FRUITMENT TO MARCH BY LANDROVER
•		RENCE CARRIED TO SIAUTE CENSUS REVISION
-		4 PRE COUNCIL SURVEY TO 6 PM. BEOK WORK
		TO 2130 HRS. SLEPT SLAWITE
,		
21/1	16.	2 SIAUTE TO WAUNINGS, INSPECTEN OF HOUSING
		& COMMERCAL GARDENS. CENSUS REVISION & TAKES
		SLEDT NAUMINAL
,		
22/1	163	ARRIVING 1230 MRS. TANGERSUS
		+ TACKS THEN INSPECTION OF VILLAGE DEPT
		TROOTES FOR YONGITES SEITHM ARRIVING
		1750 HRI -RAIN - SIEPT YONGITE!
23/1		
23/1	164	ENSUS PERE
		BUNGE SURVEY , TAKES GIVEN DEPT
		BECKES WALKING FOR KARAGE MIRRIUMS
		THE TIME SEEDT KARAITE
24/1	165	THE CENSUS OF THEIR SIVEN P. IN SUNDAY
		REYNOL SURVEY CARRIED WIT. BECKWOOK
		COMPLETED SLEDT KARACTE
25/2	166	DEAT OSHOKAN FER KARA 2411, 2405
		30 MINNITES SUPPERY WALK. TOU CENSUS
		SPIEC & PRE SOUNCE SURVEY CARRIED CAT
		LOUSTHBLE EN TE CHINAPEUS TO CHECK ON
		RESETTIONENT LAND, "ROSO TO LUMI NOT SHEELED
		EN & NOT CLEARED WILL RETEIR WHEN THIS
		S CONTRETOR SIEDE KARD - JUST
		Total Field Days Assistant District Officer to send Original to District Officer. Parcel Officer to send Original to District Officer.
		recorded this Folio = Parrol Officer to send Original to District Officer and Duplicate to Assistant District Officer.

TERRITORY OF PAPUA AND NEW GUINEA DEPARTMENT OF NATIVE AFFAIRS

Folio No. 40

Date	Para. N	Station Filed OFFICER'S JOURNAL Gevt. Print - 9301/1.62 - 2,000 p
26/1	167	Die + 1
		1/1000
		LECT STITE 18 CE HIS HERLING
		The The Sus ETE COMPLETED
		END OF PATROL
22	16%	
	100	OFFICE WORK; PATEN GER GARNES EX
		PALAUS VIS CHINARRY & LEMIEUE 42 HOURS
25/1	269	THECK ON PURE PROPERTY & PROPERTY SECONDS
		EXTENSES GATTERED ON MARCH BETTO IN CHAMPEN
20/1	12	SERRESPENDENCE - ALL REPLEY D. 7 45 5
		DISPUTES FRUM YOR MOUL LETTER TO FIDE
		LO RE PIPE & Exercis EMPIRS
30/1	171	TO maid & CHECKED PROBAGES ON
		majer and a second
	77.3	EREA!
2/2		
42	172	SOUNCE MEETING 9AM TO 3 PM.
3/2	173	PERCUTION WITER WRITEN, HOMEN'S CLUB
		MEETING HELD PM + WIT OF PURE
		DR.45760.
1/2	174	MATERITY RIDING CORRESPONDENCE PERCE
		WITH CHESK IN PROCESSION
		PROTESTS
5/2	175	9AM to 4PM PATROL REGART 6-64/65
		WRITTEN UP.
		Total Field Days Assistant District Officer to send Original to District Officer. Patrol Officer to send Original to District Officer and

TERRITORY OF PAPUA AND NEW GUINEA DEPARTMENT OF NATIVE AFFAIRS

Folio No. 4/

Station. PHTTPE FIELD OFFICER'S JOURNAL

Govt. Print.-9301/1.63.-2,000 bks.

pare	rare. No.	
6/2	176.	PATROL REPORT ALL PRIM
8/2	177	more weak on the FINAL FINANCES
		STATEMENT.
4/2	178	AM 3 COMPLAINTS SETTLES PM
		AM. 3 CAMPLAINTS SETTLES P.M.
10/2	179	FINANCIAL STATEMENT COMPLETED AND
		FURUARDED DNE COURT HEARING PATROL
		REPORT MARS BEGUY.
11/2		S. A. P. CORRESPONDENCE MADE FOR
11/2	180	PATRICE REDERT TALK WITH CEMIENCE
		INDUDURES ARAFANT TO PURINASE A BOST.
		COUNCIL EMPIRES PARILED.
/		PERSON APENNITES & SENSUS FIGURES
2/2	181	REPORT APENDIUES & CENSUS FIGURES.
		PATON FARMANTO
13/2	182	ROUTINE CORRESPONDENCE VOFFICE WARK
151/2	183	DEST FOR ARCE TO SUPERVISE PID POST
		CONSTRUCTION - NOTHING PREPARED - OVAST
	1	DELIVERED LAID FORM WARK NIGHT OF
-		SISSEND. COUNCIL MEETAL MER TAX RULE
10/2	184	TO AROD, I PROUT BEING LAW, MATERIALS
		ATTILL THORT, AT MALON TO PITTOPE
		P.M.
		Total Field Days Assistant District Officer to send Original to District Officer. Patrol Officer to send Original to District Officer and Patrol Officer to send Original to District Officer and

TERRITORY OF PAPUA AND NEW GUINEA DEPARTMENT OF NATIVE AFFAIRS

Folio No. 42

Station. ATTAPE

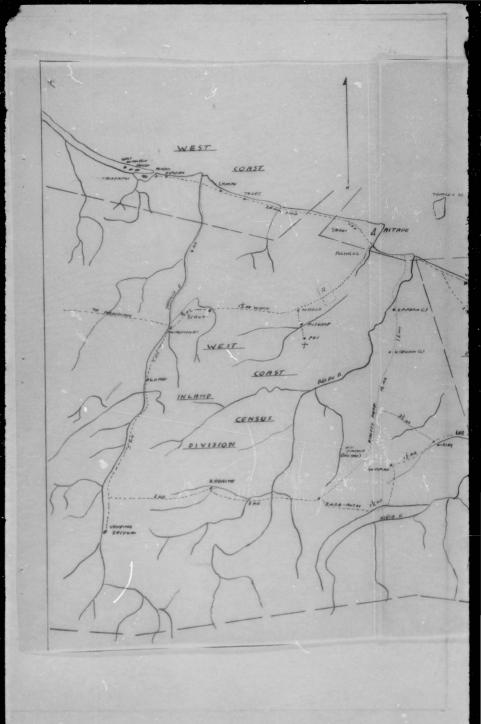
Name # E 3/15/3/41

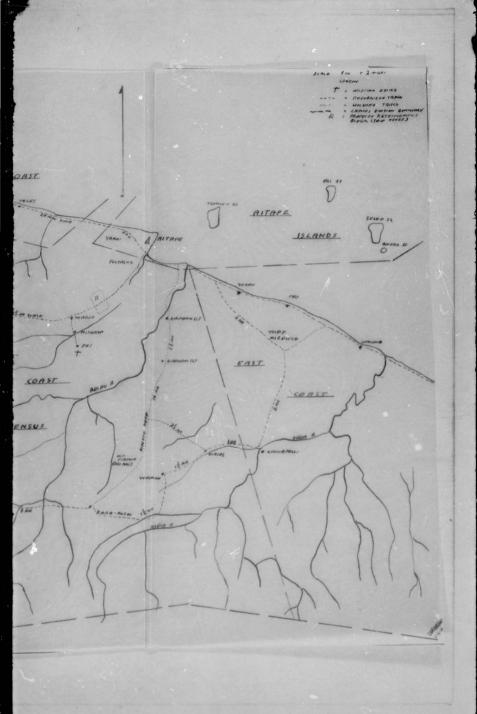
FIELD OFFICER'S JOURNAL

Govt. Print.-9301/1.63.-2,000 bks

MINTER APPRICAL CORRECTION THE THE TENTES AND POSTS MARILED 2 COURT HERRINGS 8/2 186 UNICODES THEMES IN PART 3 COURT WESTERNS MARYENDES FOR COUNCE PRIME PROCESSION HERRINGS AND POSSOTIONNES 8/2 188 COURT HERRINGS AND POSSOTIONNES 8/2 189 TO CHINAPPEN ON TO PURCHASE RETURN 8 PM 8/2 190 CORRESTENDENCE COUNCIL E POMIN S RAY 19/2 191 2 COURT HERRINGS AM CORRESTENDENCE PM 192 1 COURT TYPIN OF POTROL REPORT, 194/2 193 COMMETTEN OF ESTIMATES DRAWS PATRIC RESTANT SURVEYS AMERICAN AMERICAN PROCESSION RESCONDED QUARTERS DRAWS PATRIC RESTANT TYPIN S INVISION.	Date Para. N	
AND POSTS ADRIVED 2 COURT MEDICUS. 18/2 186 UNICODES THORS IN PART 3 COURT WESTERNS . DISTENDED FOR COUNCE PUMP PROCESSION DESCRIPTION OF COURSE PERSON 187 187 COURT HEADINGS ALL P.M. 1/2 188 COURT HEADINGS ALL P.M. 1/2 188 COURT HEADINGS ALL P.M. 1/2 189 TO CHINAPPEN ON CAND RESOLUTIONENT 1/2 189 TO CHINAPPEN ON CAND RESOLUTIONENT 1/2 189 TO CHINAPPEN ON COUNCE ROOMIN IS 1/2 190 CORRESTANDENCE COUNCE & POMIN IS 1/4/2 191 2 COURT HEADINGS AM CORRESPONDENCE 1/4/2 191 2 COURT TYPINI OF PATRIC ROPORT, 1/4/2 192 I COURT TYPINI OF PATRIC ROPORT, 1/4/2 193 COMMETION OF COMMETTES DIRECT PEDICETT RESOLUTION OF COMMETTER DIRECT PEDICETTER RESOLUTION OF	1/2 183	THE RULE UNITED UP & SELLY FOR
HEARINGS MATERIALS FOR COUNCE PRIME PROCESSION OF CAMER CANCERED) 1/2 188 LOURT HEARINGS ALL P.M. 1/2 188 LOURT HEARINGS ALL P.M. 1/2 189 TO CHINAPPEN ON LAND RESENTIONANT BECK SURLEY PRIOR TO PURCHASE RETURN 6 PM. 18/2 190 CORRESTANDENCE COUNCE & POMIN IS PAY 191 2 LOURT HEARINGS AM. CORRESTANDENCE PAM. 192 1 COURT TYPINI OF PATRIC REPORT, LOUNCE ESTIMATES DAME? 192 183 COMMETTEN OF ESTIMATES DRIVER. 196/2 183 COMMETTEN OF ESTIMATES DRIVER. 194/2 198 COMMETTEN OF ESTIMATES DRIVER.		AND POSTS ADRIVED 2 COURT HEGRINGS
PROCESSION OF CONTESTS OF THE PROPERTY OF THE	8/2 18	6 UNICAMES THEORY IN PART 3 COURT
1/2 188 18487 HEARINGS 1/2 189 TO CHINAPPEN ON CAND RESENTIONANT BECK SURVEY PRIOR TO PURCHASE RETURN 6 PM 1/2 190 CERRESTONIONNE COUNCE & POMIN IS 1/4/2 191 2 COURT HEARINGS AM CORRESTONIONNE 1/4/2 191 2 COURT TYPINI OF PATRIC REPORT, 1/4/2 192 1 COURT TYPINI OF PATRIC REPORT, 1/4/4 193 COMMETTION OF ESTIMATES DIRECT PERCENT RESERVORD QUARTER MARY AMEN ARMA PATRIC RETURN TYPINI SINISMEN.		PERCUSS. MATERIALS FOR COUNCE PRINCES
1/2 189 TO CHINAPPEN ON CAND RESENTANTANT Breck SURVEY PAIEN TO DUNCHASE RETURN 6 PM. 3/2 190 CORRESTANDANCE COUNCIL & POMIN IS NAV. 14/2 191 2 COURT HEADINGS AM CORRESTANDANCE DOM: 192 1 COURT TYPING OF FATRE REPORT, COUNCIL ESTIMATES DATE: PEOUSEN RESCROED QUARTER AUTHORISMENT PEOUSEN RESCROED AUTHORIS	9/2 18	? LOURT HEADINGS ALL P.M.
18/2 190 CERRESTONIONENE COUNCIL E POMIN IS 18/2 19/2 2 COURT HEARINGS AM CORRESTONDENC 18/2 19/2 1 COURT TYPINI OF ESTIMATES DIRECT 18/2 19/2 CEMPLETON OF ESTIMATES DIRECT PEOUSON RESCROSE QUARTES AMEN AMEN ARMY FATIRL RETURN TYPIN & FONSMEN.	9/2 18	8 LOURT HEADINGS
19/2 191 2 COURT HERRINGS AM CORRESPONDENCE P. M. 192 I COURT TYPING OF ENTRE REPORT, COUNCIL ESTIMATES DAMET. 106/2 193 COMMETTEN OF ESTIMATES DAMET. PERCEST RESERVED QUARTES AMET ARMY FRANKL RETURN TYPING FINISMED.	/2 18	9 TO CHINAPEUN ON LAND RESERVEMENT BLOCK SURVEY PALED TO PUNCHASE RETURNED 6 PM.
19/2 191 2 COURT HERRINGS AM CORRESPONDENCE P. M. 19/2 1972 1 COURT . TYPING OF PATRIC REPORT, COUNCIL ESTIMATES DARRET. 106/2 193 COMMETTION OF CATIONATES DARRET. PERCENT RESERVED QUALITIES AND ARREY PATRIC REPORT TYPING FINISHED.	3/2 19	DAY.
PATRIL REPORT TYPING FINISHED		
PATRIC REPORT TYPING FINISHED.		
I CLEAR THROUGH ESTIMATES	6/2 15	REQUESTS RESORDED & WALLES
weeten Typing IN PATROL REPORT	27/2	CHICKED TYPING IN PATROLL REPORT, FIXED CHICKED THRING IN PATROL REPORT, FIXED COUNTY TRANSPORT I RECORDED UPTOON ALLOY A DOWN

Total Field Days recorded this Folio = 3 Assistant District Officer to send Original to District Officer. Patrol Officer to send Original to District Officer and Duplicate to Assistant District Officer.







TERRITORY OF PAPUA AND NEW GUINEA

PATROL REPORT

District of Report No. 7 - 64/65
Patrol Conducted by H.F.SABBEN P.O.
Area Patrolled ISLANDS CENSUS DIVISION
Patrol Accompanied by EuropeansNII
Natives4. GONST. R. P.&. N. G.C.
Duration—From10/3/19.65to13./.3/1965
" Number of Days3
Did Medical Assistant Accompany?
Last Patrol to Area by—District Services/5/19.64.
Medical/19
Map ReferenceARMY MITTINGH SERIES "AIT APE"
Objects of Patrol
Director of Native Affairs, PORT MORESBY.
Forwarded, please.
/ /19 District Commissioner
Amount Paid for War Damage Compensation £
Amount Paid from D.N.E. Trust Fund £
Amount paid from P.E.D.P. Trust Fund

67-8-73 67-8-74 67-8-75

lat

IGRATIO

June 4th, 1965.

The District Commissioner, Sorth Edstrict,

ATTARE PATROL REPORTS Non-5,6,7/64-65

Receipt of the three area studies forwarded by your semorandem 67-3-2/1599 of 19th May, 1965, is acknowledged.

2. Wr. Sabben has compiled comprehensive detailed reports which till be extremely useful for accessing the presticability of the proposed Local Government expension and also as a bands for fature work in the area by officers of this and other Departments.

3. I enticipate that the consolidated submission on Local Coverment expension based on these studies will be received in the near future when the necessary attention will be given.

(T. a. Altonion) 5

PATROL REPORT 7 - 64/65

AREA STUDY

AITAPE ISLANDS CENSUS DIVISION

19 MAY 1965

AIM

ATIO

To carry out an Area Study of this Census Division to determin their ability and willingness to join the SIAU LOCAL GOVERNMENT COUNCIL.

This patrol is the last of five covering the whole non Jouncil area of the Aitape Sub District, all aired at incorporating the whole Sub District into the existing Council, Reports to be read in conjunction with this are; 5-64/65, 6-64/65, Sissano 1-64/65 and Sissano 2-64/65,

Note. TAKOI village, though in this Census Division, has been omitted from the Area Study as it is already in the Council. This will be included at a later date as part of the Council. villages Area Study Report.

INTRODUCTION

The four islands forming the bulk of this Census Division all lie within an area of eight miles East of the Aitape Sub District Office. All islands are of the ceral atell type being only 6 to 10 feet above sea level. TURLEO island has a small hill at the Northern end which rises scale 200 feet. Vegitation in all cases consists of scrub, (secondary), and Occombts.

The area of these islands is as follows:

Tumleo.....125 Acres
Ali......180 Acres
Selee.....165 Acres
Angel...... 6 Acres

Access is by caroe or other sea transport. Small coastel ship anchorages exist at; TUMLEO, ALL and SELEO. The Franciscan Eissien has proposed a small Cesona Airstrip on SELEO however the lack of funds has forced the abandonment of this project for the time being.

The German Administration, late in the 19th century, established it's first Sepik Headquarters at TULLEG, later this was moved to the mainland at Attape, thence to WWWAK. Contact has thus been long in this Census Division though the results of such contact is poor by comparison to other areas.

POPULATION DISTRIBUTION

See Appendix "A".

Wishin each island a network of tracks connect the warious hamlets and give access to garden areas, (see attached

Men working away, mainly in MADANG, constitute a fair percentage of the able bodied males however not in excess of the recommended figure. The absentecism is an asset in that all islanders must buy ar trade for Sage, this cuts the village subsistence work considerably but demands mere cash for food, their wages back to enable the bulk of the population to purchase these requirements.

SOCIAL GROUPINGS

these in turn are comprised of shall hamlets as shorn below.

TUNDEO..... Ali, Anupes, Sapi (Raihu) & Aisamul. ALI..... Buait, Touralia, Eitalal, Chaltaliu

Malum. SELEO..... Seleo.

AMGEL Angel.

The simple family is the usual and most powerful operational unit, food procurant is it's main ebjective. Extended family and hamlet enterprises join in house building, came ownership. (large camoes) and cocomut holdings. The villages as an operational unit have "working bees" on all cocomuts on certain days, this is a late innovation whereby most of the copre proceeds in the village joint efforts on certain days goes into the village fund, this occures on CUNLEG in conjunction with YAROF and within the hamlets of AII;

"Tunles" language. ALL, SELES, ANGER together with the East Coast villages of PANF and NAKASUS speak the "ALLING" language.

Relations within these language groups are very close, between them it is tense and distractful, this is traditional and does not seem to have a specific reason. ALT, SEREO and ANGEL have good external relations along the East co.st, even outside the language group. The TULLED group are very individualistic and keep to themselves, their external relationships are cordial at best,

LEADERSHIP

See Appendix "B".

The leadership pattern on S.ChEO and ARGEL is still traditional, ALT Island is changing now to the experienced and successful man through he must have some "background", TUBLEO appears to be a follower of the educated and successful man though not to the complete exclusion of the older traditional leaders — the young leaders are energing.

LAND TENURE & USE.

The pattern of land inheritance is the traditional one of father to sons with the eldest being the recognized leader. In all cases land is short and alienation has not helped, of further agreeation is the poor quality of the soil and the large population to be austrined. All islands have small tracts of land on the mainland, TURLEO has split and migrated to their thus forming YAROI and the RAINU villages. ALI, SELEO and ARGEN hold small tracts East of MailENG villages. (see map) which are slowly being planted up with occumits, no migration has taken place yet. ALI is the only island able to work on their own Sago on the mainland however the volume is insignificant compared to what is required.

Cash cropping of the available occumes has been going on for some years however maximum planting is now effective, they cannot expand further on the felands. All the Mission land heldings contain occumes which the villagers use for copra. Gocombs are individually and extended family owned though on ALI and TUKINO on set days everybody works and the copra proceeds go towards their village funds, in the latter case held by Yalioi. ALI intends purchasing a small coastal trading vessel, to date \$1600 is in their account. TUKINO/YAKOI with some \$500 have not yet decided what they should do with the money.

VILLAGE	TOTAL AREA	ALIENATED AREA
Tumleo	125 Acres	50 Acres
Ali	180 Acres	20 Acres
Seleo	165 Acres	145 Acres
Angel	6 Acres	Nil.

LITERACY

Mission schools exist at AMI and SEAEO, the former takes students to standard four whilst the latter takes select pupils from the AFRARS/MUMI area from Std. 5 to Std. 9, their eventual aim is for Form 2.

TUMLED islanders have a number of children residing with relatives at YAKOI and the RAINO village, from there they attend the Aitage Government and Mission schools.

Village	In Sub Dist	Out Sub Dist.	Literate adults	Radios
TUMLEO	7	19	22	2
AbI	97	5	70	1
SELEO	1			
ANGEL	10	-	3	-
TOTAL	L 109	24	95	3

Two TUMBES students at school in LAE are believed to be studying for their standard nine this year, they are;

Katchik/Faiau (M) Lo'ul / Yara (F)

Radio interest is relatively high though there is only the three radios of which one only is on the islands. Items on economy wages and prices are quickly brought to the office if someons feels they are losing out.

STANDARD OF LIVING

Housing and water facilities were checked must firm in all willages visited. Apart from a number of structures to be removated, (which is usual after the morth West season), the houses were excellent, seasons and well ventilated. Water is provided by 44 gallon drums filled off racks of corrugated iron.

The diet consists of Sago, sweet potatoe, fish and cocomut, of this the former is bought from the mainland villages either for each or in exchange for fish.

The average family has the following European type goods purchased from trade stores;

Family & i ohild; 11 cups 10 plates 5 dishes 5 sancyans 2 blankete 5 pillows 3 flehkines 2 sheets 1 scissors 1 mirror	1 shirt 2 shorts 2 dresses 4 laplaps 1 belt 1 pressure lamp 1 kere lamp 2 bushknives 2 axes 4 knives 2 forks 6 spoons	Family with 3 children 7 cups 8 plates 4 diames 2 saucepams 2 blankets 3 pillows 2 findines 2 mosquito nets 1 seissors 2 mirrors	5 ahirts 3 ahorts 6 dresses 10 laplaps 2 belts 1 pres.lamp 1 kere lamp 3 buahknive 4 axes 5 knives 2 forks 1 speon
1 scissors 1 mirror	2 forks	1 soissors	2 forks

MISSIONS

The Catholic Order of the Franciscan Friars Minor operate unopposed in this area. Haumed stations exist on AMI and SMLED islands, both offer schooling, AMI to primary and SMLED to intermediate. The priest on AMI aids considerably in ship building, renovating small launches etc. The Mission is accepted and appreciated by inhabitants of both islands.

MON INDIGENES

Nil resident in the area. Work is offered by W. & R. PARER of AITAPE in such fields as stevedoring and cance renovtions, the ALI people are the only ones to take advantage of this.

COMMUNICATIONS

Within each island a network of tracks exist between the hamlets and into the garden areas. Small ships bound for both Aitage and Venime anchor at YUMIDO ALK or SEEING.

Large engine driven cances on TUMLEO and ALI trade between the islands and the mainland, as of this year two of these have gone to WEWAK to work along the Wewak coast.

An airfield was to have been constructed for the mission on Mission land of URLED. After the initial clearing the project was temporarily dropped as being too expensive.

The Council cance and engine project will further aid in sea transport in this Census Division.

TECHNICAL & CLERICAL SKILLS

	TUMINO	ALI	SELEO	AHGEL
Carpenter	7	8	1	3
B'Crew	3	50	2	6
Plumber	1	1		
Painter	1			
Clerk	3			
Driver				1

Due to the loss of trade through the introduction of cash these people have exchanged pottern making (Tunlea) and some fishing time tall, Selec and Angel) for wage earning thus a substantial proportion of the skilled workers in this Sub-District are from these islands. See "The Economy" for further information.

POLITICAL DEVELOPMENT

Pultical development, they want the Council to extend into their area. The large numbers working in large centres throughout Hew Guinea have led to a fairly good knowledge of Government workings and progress in other areas. Both places have individualistic tendencies and do not wish that the joining of the Council interfere with their lives too much. To All, their ship purchasing project comes first.

change, this was also evident in the House Of Assembly Elections when they "Just wanted the Australian Government and it's system of Luluais and Tultule". The 'lliagers are not particularly interested in how the Administration works nor working as it suggests to increase their scomes.

THE ECONOMY

See Appendix "0".

The methods of gaining the necessary cash to purchase the basic food Sago, varies from Island to Island. The TUMLEG's work mainly in Altape as carpenture, painters and plumbers, this work provides the bulk of the cash required. Fair cocomut holdings supply a secondary income. All islanders work affeld at MADANG, LAE and WEMAK, a portion of their wage is always seat back to the village. Cance building and running for trade purposes supplies some cash. Cocomuta holdings are worked to their fullest. A fair percentage of the required Sago is exchanged for fish with LaMIEMG village. Work as stevedores on cances at itage gives an annual return to the village of about £600. SELECO and AMGEL work a minimum of copys and findax a minimum of fish for subsistence, the few working away and sending measy into the island is insignificant. No powered cances exist nor is there much stevedoring carried out.

(6)

Me cooperatives or market gardening exists. One entropresent, ARTON, runs a large powered cames, this man works mainly in the South Eart season and is now in WEWAK on a trading program slong the coast for the six month period. The Luluai of TUMLES, Alah, was a business man of repute however old age has limited his activities in the past few years.

A society on ALI has a total savings of £1600 towards purchasing a small constal vessel, the ship chosen is not an economical venture and will possibly be unfit for ceastal travel within a few years hewever all efforts to persuade them to another project or at least, another ship, is viewed with suspicion and answered with, "our minds are made up". The £.D.C. has forwarded a letter requesting a marine survey prior to the purchase which, it seems, could come off any time within five years dependant on the whim of the present owner.

No difficulty was experienced at any island to paying the Government tax of 10/-.

TUMLEO's old trade of clay pottory for Sago has been declining over the years as ownership of metal centainers becomes more common, today this trade is almost at a stand still.

POSSIBILITIES OF EXPANDING THE ECONOMY.

Very little opportunity exists in this field. To relinquish their land on these islands, whether this is done or not will not help a great deal as even new the local people with the Miscion's assent, use all the codemute produced. ALL, SELEO and ANGEL could make more use of their fish, 90% is new used in exchange for Sago with coastal villages. I doubt that the potential is adequate to base a sizeable income on however, as the demand for fish in AllAFS is high and the price cifered is nere than substantial, a fair income could be made from the sale of fish in AllAPS alone.

Mr BOTTRILL A.D.C. is negotiating the purchase of some 190 acres of land along the BDS read, (see report 6-64/65); for resettlement purposes. It is anticipated that some enterprising individuals from TUBLED or ALI will apply for some blocks and thus have rubber as a source of cash.

TUBLEO is in the menviable position of having c.ce traded pottery for Sage, this has dwindled with the introduction of metal centainers. The fishing industry for some unknown reason, possibly the predominance of fresh water from the MARNU river, is not nearly as good as that on AMI and SULEO. Their only income is derived from cash labour and copra with virtually no other possibilities.

ATTITUDE TO LOCAL GOVERNMENT

See Appendix "D".

TURNEO and ALI have wanted to join the council for some time, the former has close ties with YAKOI, (in the Council) and the RAIRW village, the residence of the Council Clerk.
ALI, I feel, can see the advantages of a council regardless of the tax fear however they express someom that the Council must not intefere with their project of buying a amip.

SELEO and ANGEL have always been and still are, anti council, na amount of argument or persuasion penetrates, after each explanation the same argument cenes up - "we won't be able to pay the tax". This argument does not held water when one compares their opportunities to these of the back bush villages.

It is strongly recommended that all be included in the council - especially as our intention is to incorporate the whole Sub District, and other less able villages, will be included.

HEALTH & HYGIENE

Health throughout was excellent - due primarily to good housing and the availability of the sea for washing. The Aid Post at ALI axistim was inspected, medicines were in adequate supply and the A.P.O. efficient and capable.

AGRICULTURE

Maximum use is being made of all available soconuts, those not used for food are used for copra. Apart from the small coastal heldings East of LEMINES there is no further land for planting. Use is made of Mission owned cocomuts by the local inhabitants of all islands.

On TUMLEO complaints were made about large colount destroying rats, these were seen to be a fair problem, most trees had 2 to 3 muts eaten out by rats at their bases. A suggestion was made that all people buy 2 or 3 treps however this is not the answer, automatic traps or baits seem to be the only possible solution.

The former market for GIRI GIRI shell has virtually ceased thus eliminating one of their previous sources of cash.

(H.F.Sabben) Patrol Officer

			N	363	5350	3509 5350	TOTAL 10482	TOTAL
TT.	8 x £19	220	T	128	83 110	83	95	TEGRITY
PAPUAP	5 x &12	S		27	106	160	88	ORTHE
HOLEMEN TARES	39 x £1991 1	£34	N	198	3139	2092	578	IXV
TUXION/IVIA	14 x £930 1	£36	1	117	1174 1995	1174	287	TUICLEO
IVETOT	AV. RARM. SAVINGS BOOKS	AV. EARH.	PIGS	BENT POULERY FIGS AV. BARN. SAVINGS BOOM	NEEL	COCONUTS EIN	POPULATION	VIDLAGE POPULATION

APPENDIX "C"

LEADERS

NAME	VILLAGE	REMARKS
AURAI/WALKE	TUMERO	Young man, 4 children, fair crop holdings, war duration as a Police Constable. Father of no particular village significance.
AMIS/RAU'INE	ALI	2 children, good business effort, father of no significant standing. Gadl years ago for stelling. War duration as an A.P.O. and carge carrier. Visited RABAUL only.

APE IX "D"

VOTE RE PETRY INTO THE COUNCIL

VILLAGE	F	OR	A	GAINST
	MALES	FEMALES	FALES	FRIALES
TUMLEO	21	40		-
AUI	57	58	-	_
SELEO	-	-	10	7
ANGEL	Falk		15	20
TOTAL	78	98	25	27

