WADER DEVERSION

in

SAN PASCHAR VALDEY

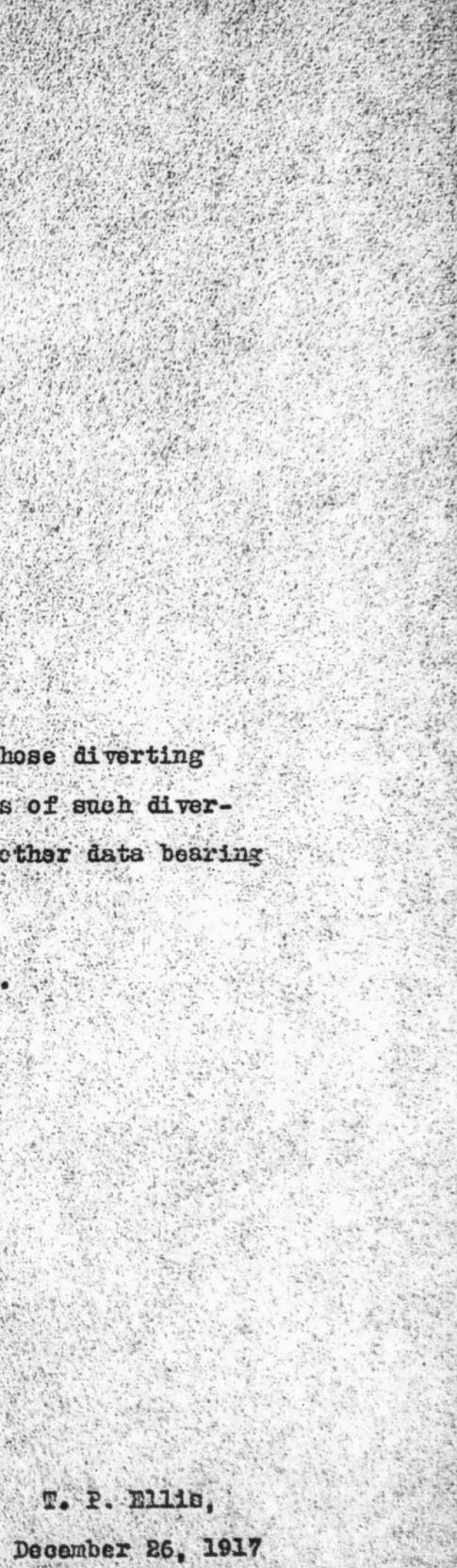
T. P. Ellis

December 26, 1917

WATER DIVERSION in SAN PASQUAL VALLEY

Setting forth the names of those diverting water and approximate amounts of such diversion, together with certain other data bearing on such usage.

CONCLUSIONS on Page 8.



SAN DIEGO, CALIFORNIA, December 26, 1917

Col. Ed Fletcher, Office.

Dear Sir:-

Subject: Water Usage - San Pasqual Valley.

At your request I have reviewed the Court proceedings in the matter of the Water Adjudication for the San Pasqual Valley ditches, and find, with the exception of the Henry Johnson property; no record of individual water apportionment, and find no filed record of the lands upon which this water was to be used. On the contrary, a lack of filed information, devastated ditches due to the 1916 flood, the change of ownership and both legal and personal disputes leave any of the deductions which follow open to question as to their validity.

HISTORY OF WATER RIGHTS

West San Pasqual Ditch

In 1853 the West San Pasqual Ditch was built with capacity of 1200 M.I. and diverted water at the NW1 Section 33, Township 12 South, hange 1 West, S.B.M. carrying it down the north aide of San Pasqual Valley. The ditch decreased in carrying capacity until the flood of 1916 at which time the average draft for the five preceeding years was about 400 Miner's Inches. No draft records have been made since.1916. At that time the head end of the ditch was washed out and has recently been rebuilt.

East San Pasqual Ditch.

On December 25, 1876 W. R. Stewart, A. F. Brown, John Judson, Archibald Clevenger, John Clevenger and Robert French approximated 1440 Miner's Inches of water to be diverted in Section 30, J. 12 S. R. 1 W., S.B.M. for use along the south side of the Valley. (See Ool. Ed Fletcher. Page 2.

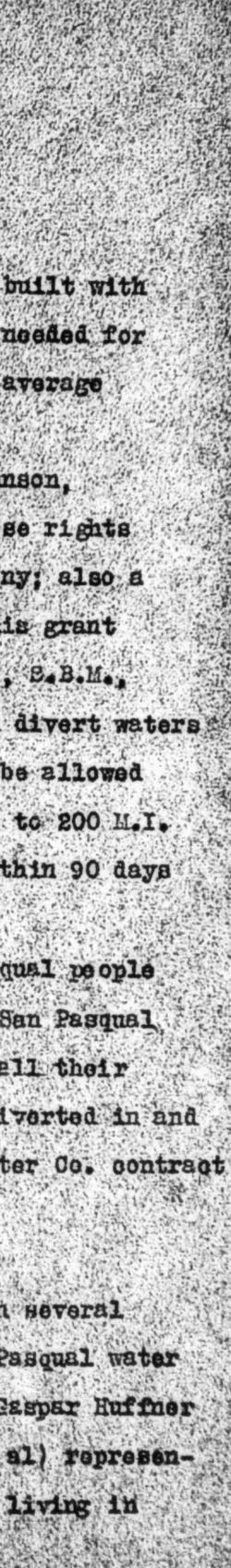
Misc. Records, Book 4, page 276) In 1877 this ditch was built with a capacity of 700 M.I. to utilize the surplus waters not needed for the West San Pasqual Ditch. For the last five years the average diversion has been about 400 M.I.

On September 18, 1882 John B. Judson, Henry Johnson, Jens Ulson, A. M. Striplin and A. D. Trussell to whom these rights had been transfered, granted same to the Pamo Water Company; also a strip of land 50 feet wide for conduit right of way. This grant spplied to lands in Sections 35 and 36, T. 12 S., R. 1 Wa, S.B.M., and carried all riperian rights and rights to impound and divert waters with it. In return a 10 Miner's inch steady flow was to be allowed from the Company's conduit in quantities ranging from one to 200 H.I. All contingent upon ability to begin construction work within 90 days from September 18, 1862 (Deeds Book 155, page 106). On or about September 22, 1896 the East San Pasqual people formed themselves (I .0. Johnson excepted) into the East San Pasqual

Water and Improvement Company (Inc.) wherein they deeded all their right in and to said water of said San Pasqual River as diverted in and through the East San Pasqual Ditches subject to a Pamo Water Co. contract above mentioned.

Adjudication of Ditch Rights

Before and aince April 15th, 1898 there has been several Law suits between the West San Pasqual and the East San Pasqual water users and other parties; the most important one antitled Caspar Huffner et al ve John E. Judson et al. The plaintiff (Huffner et al) representing the West San Pasqual people and the defendant, those living in



Col. Ed Fletcher, Page S.

East San Pasqual. The decision adjudged and decreed on above date (Case No. 10007 Superior Court of San Diego County by Judge E. S. Torrance that the waters of the San Pasqual River should be divided and partitioned as follows:

(a) The East San Pasquel Ditch to receive full flow of Santa Ysabel River August 15th to January 15th of each year.

(b) The East and West Ditches are to alternate in the use of water from January 15th to August 15th of each year.

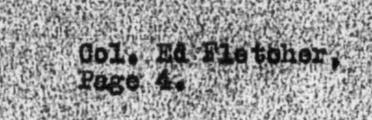
(c) West San Pasqual Ditch to divert the full flow of the River for 20 days starting with the 15th of each month and finishing on the 5th day of the month ensuing.

(d) East San Pasqual ditch to divort the full flow of the River for 10 days commencing on the 5th day and ending the 15th day of each month.

(e) From the East San Pasqual Ditch Henry Johnson shall divert for his own use the full flow of the river one day such 30 days from August 15th to January 15th of the next ensuing year and one day each 10 days between January 15th and August 15th of each year.

When there is plenty of water for both ditches both uses

(f) <u>Plaintiffs</u> <u>West San Fasqual Ditch</u> <u>Gesper A. Huffner</u> Will H. Smith Nathaniel R. Roberts Stephen F. Wood Andrew Montgomery Chino Montiel Defendants East San Pasquel Ditch John B. Judson Fred E. Judson Amos D. Trussell Ray Trussell Abel H. Striphin Peter Jorgensen John Oleson L. O. Johnson Henry Johnson Anthon Marchus A. Olevinger (John Olevinger, Gdm Rast San Pasquel Water Almp.00

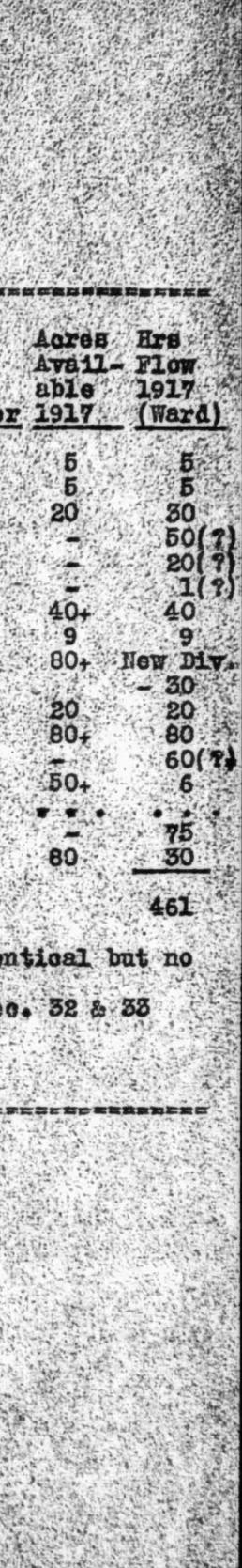


WEST SAN PASQUAL WATER USERS

			Township	12 S.,	Acres Irrig.& Hrs Flow	
	No.	Neme	Portion	Section	(A17) 1911	Present Owner
	1	Dyer, Wm.	5113 ME	38	8	Dyer, W. H.
in in	8	Duer, W.	NAT BRE	33	5 5 30	Dyer, Fred
Sec.	345678	Hall, N.	88	32	20	Hall, N.
	精	Huffner, G.A. Lewis, Mrs JH	SW2 ND2	32 32	50 20	(Huffner ?). (Bowen ?)
	- 6	Little, Mm.	NET NET	32	12	(1140 ?)
	7	Montgomery		30	40	Book. G.J.
和小	8	Montiel, 0.	Bà IN	32	9 2	Montiel. M.
	9	Hyers, I.G.		35 & 34	- 30	lyers-Webb
	10	Pratt, H.	st net	81	20	Pratt, H.B.
	11,	Roberts	Notes States	88	20	Fletcher
1.2.4	同時是	do	Wà	38	60	(Casson?)
1	12	Smith, W.H.	ME	32	6	(Fenton)
11.5	13	Ward, R.	SE	32	1	Fletcher
F.S.	部市主人	do T.135 RLW	NW2	(4 & 5)	75	do
9 10 2	14	Wood, S.F.	THAS	22 32	80	Wood M.J.

4513

(7) Indicates that the amount of water appropriated is identical but no clue is given to the land to which it is attached. Sec. 32 & 38 do not contain any such owners.



Col. Ed Fletcher, Page 5.

With a ditch capacity of 400 M.I. and 140 days run of water, the 4512 acres of land would receive in that time the following amount of water:

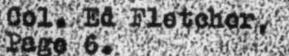
1 Miner's Inches for one day ----- 1,788 cu.ft. 1 " " 140 days ----- 241,980 " 400 " " 140 days ----- 96,758,000 " 451 acres = 19,667,340 sq. ft.

The 96,768,000 + 19,667,340 = 4,92 ft. in depth that the water would cover the land during the period from January 15th to August 15th of each year. There is of course a material loss by seepage from the earth ditches. This may amount to one-half of this emount and still there would be an ample supply for intense cultivation. These figures, together with the uncertainty of the individ-

uals right to use water as mentioned in the first paragraph of this letter, will tend to show that a correct and definite usage is not now established on the West San Pasqual Ditch and that this applies to some extent anywhere in the Valley.

Actual Amount Diverted

Attached is an estimate of the amount of water diverted by each ditch during the years 1912 to 1915 inclusive. It must not be presumed that the 400 M.I. ditch capacity represented herewith implies that a constant flow of this character is available from Jan. 15th to Aug. 15th of each year. This period is set forth in the adjudication but by consulting the records of diversion attached, no such continuous use has ordinarily been possible. The stream usually is capable of delivering this amount between Earch and three



EAST SAN PASQUAL WATER USERS

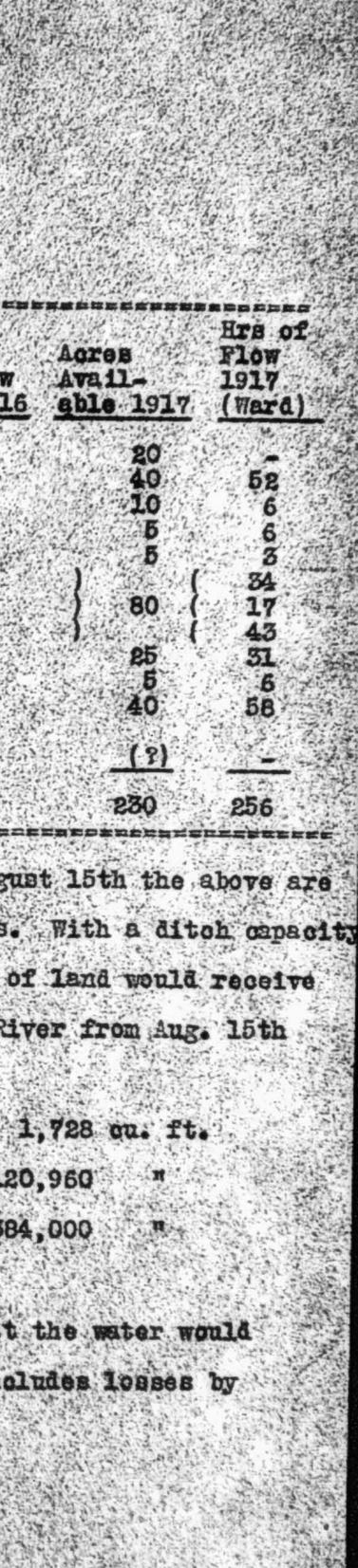
No.	Owner	Township 12 South Range 1 West Portion Section	Acres Irrig.& Hrs Flow (Alv)1916	Acz Ave gbl
1	Sarlook.A.M.	B& NW2 36		
1 8 8	Georgeson, P. Harris, E. R.	982 NE2 35 N2 SE2 36	52	
45	Jakeway, E.Z.	Ng Så 81, R 1 H	6.6	
6	Johnson, H. Judson, A.	St SE2 26 Part 35 Part 35	8 85	
187	Judson, F.E.	Part 35	16	1
8	Judson, H. Marchus, C.G.	Part 85 NE: ME: 35	- 31	(A)
10	Trimm, L.J.	SET NET 36	6	
11	East S P W & In	We NE: 35	. 58	
		above pts.	(9)	

213

During the period between January 15th and August 15th the above are entitled to 10 days diversion each month or 70 days. With a ditch capacity of 400 M.I. and 70 days run of water the 250 acres of land would receive in that time (in addition to the full flow of the River from Aug. 15th to January 15th) the following amount of water:

1 Miner's Inches for one day ----- 1,728 1 " " 70 days ----- 120,960 400 " " 70 days ----- 48,384,000 830 acres = 10,018,800 sd. ft.

The 48,384,000 + 10,018,800 = 4.83 ft. in depth that the water would cover the land during period stated above. This includes losses by Beepage, etc.



Col. Ed Fletcher, Page 7.

SAN PASQUAL VALLEY

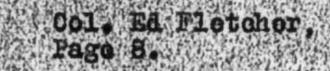
Miscellaneous Users Other than the above

		Nature of U.I.
10.	Owner	Location Diversion Capacity Remarks
T	Janet E.& Helen	
R STOL	S. Prentice	Bernardo Rho Pump 125 Not in use
15		n n 150 See #1 below
4	S.P.Ro. Co.	TOO DOG IT OPTON
3	Everat Peet	Sec. 26, 35,+
	L.D.Rockwood	12-1W Ditah 75 Now in use
	H.G.Fenton	SW2 34-12-1W Pump 175 See 7 below
A 220	dener ourout	

The following list was compiled from letter of Ray Ward dated October 28, 1917 and contains names from the above lists who are also operating pumps in connection with any ditch right they may be shown to have.

Bump	Owner	Location	stalled	<u>Capaoity</u>	Remarks	
1	San P.Ro.Co.	E.Line Bernard	lo 1911	150		
2	Worthington.	SE Cor. Sec.3	LAND AND AND AND AND AND AND AND AND AND	50		
3	E H Webb H.Johnson	IW1 Sec. 34-12 SW Cor. Sec. 25	-1W 1917	150		
Б	E G Marchus	12-1W NE2 Sec.35-12	1910	30 75	Not in use.	
6	P.Georgeson H.G.Fenton	SW1 Sec. 36-12 SW1 Sec. 34-12	-1W 1913	LECT PARCE STATE SHOULD BE	Not in use.	64.981.982
8	A. Boyle	SE2 Sec. 34-12	Construction of the second	75	Myar's rent 16 Sec. It.	er
梁 海				SALES AND	Tats1 Dr 32 Ag.ft.pe	Standard State
Mar Lett	为于30日方314章 超导力的基		and the second second	ALL ALL ALL ALL	and the second second second	-37-5-X



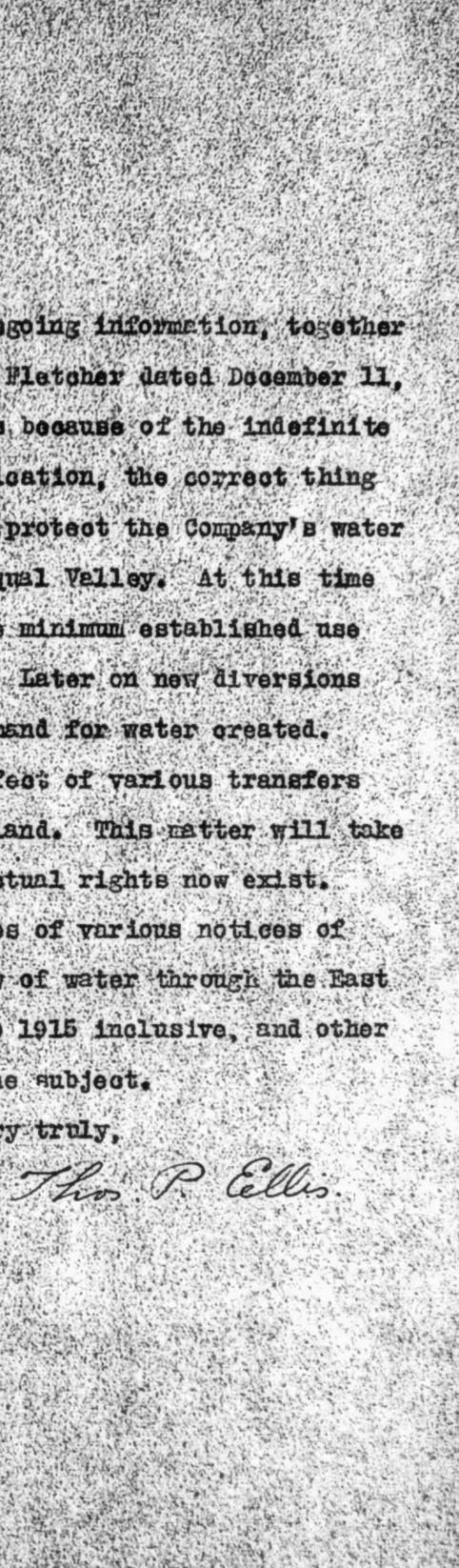


From the nature of the foregoing information, together with that embodied in letter to Col. Fletcher dated December 11. 1917, and the uncertainty that exists because of the indefinite nature of the 1898 ditch water adjudication, the correct thing to do is to take immediate steps to protect the Company's water rights throughout the entire San Pasqual Valley. At this time it can be shown by testimony what the minimum established use has been over a period of low years. Later on new diversions will be established and a greater demand for water oreated. Much uncertainty exists as to the effect of various transfers upon the riparian status of certain land. This matter will take a careful examination to find what actual rights now exist. Herewith are included copies of various notices of appropriation; also estimates of flow of water through the East and West San Pasqual Ditches, 1912 to 1915 inclusive, and other data; all of which have bearing on the subject.

Yours very truly,

TPE BK

dav



Col. Ed Fletcher, Page 9.

ESTIMATE OF FLOW OF WATER IN EAST SAN PASQUAL DITCH

1918

eptember

January	DES	の方言でため、他には使用	N. Carlo Saveras	(1)。(1)(1)(1)(1)(1)(1)(1)(1)(1)(1)(1)(1)(1)(1	
February	Dry	A Starter Barris	and the second second	Sector Andreas and	
March	285 Ac.Ft.	(12 Sec.ft	. or 600 M	als for a	
April	238 Ac.Ft.	(12 Sec. It	, or 600 M	T. LOL T	U GBYBI
May	155 Ag.Ft.	(11.2 Sec.	TTO OF DOU	W.T. IOL	
June	118 Ac.Ft.	16 Secalt.	or suc M.	TOL TOL TO	dayet
July	30 Ac. It.	(Dry after	JULY BILS	DD DEC.I	GA VE
	10月1日初秋期的代		(1	28 M.I. 1	or 6 days
anonat	Dry	S Start California	A State State	Constant was to	
Angust	Date	A Start Barrier	The state of the	Aviar Avia	ter (the first second s

There is a set of the	A CONTRACTOR OF THE CONTRACTOR OF THE	CALL REPAIR OF THE REAL SECTION OF THE REAL PROPERTY OF THE REAL PROPERT
October Dry	A STATISTICS CONTRACTOR STATISTICS	
the second se	「「「「「「「」」、「「「」」の「「「」」、「」」、「」」、「」、「」、「」、「」、「」、「」、「」、「」、「」	
November Dry		
NO YOULNOA		21st) 2 M.I. for 11 days)
De a se a	Stanzad Tlow Dag	ALL S U BOURS STREET,
December 71 AC. Pt.		and the second
and the second of the second o	a of and Pt At 16	
The second s	DACD GOULLAS OF HO	A PARTICIPAL PROPERTY AND

1913		(Includes 56 ac.ft. carried for west side)
January	STELLO SAL SALAS	ditch Average total ILOW 189 Luches.
February	573 Ac.Ft.	Includes 371 ac.ft. carried for west 8100
平 县省县34		ditch.) Average total flow 512 M.I. (Average total flow 579 M.I.)
Karch	710 ac.ft.	Includes 265 ag.ft. carried for west side
April	C. March 197 An Art 1 A Martin Day	ditch Average total ILUW 000 Miles
May	296 ac.ft.	(Includes 9 ac. It. carried for west side
		ditch. Average total flow 241 M.I.) (All carried for west side ditch. Average
June	III ac.It.	total flow 208 M.I. for 14 days.

July August September Cotober November December

Dry At least 10 ac.ft. flow for about 6 days. - (Water flowed 2 days)

1914	
January February	Dry Dry
March	TO to 15 sec. ft. (Average flow about 600 4+1+1
April	10 to 15 sec.ft. (Dry 1st few days of month.) Average total flow about 600 M.I.
Vay	17 A sea ft. on May 8. (Probably flowed 5 to 12 sec.
	ft. sll month) Average total flow- about 400 M.L.
June	Z.O sec.ft. on June 12th. Average flow probably
The measured	about 100 M.I. for rest of 1914. Probably dry.
NO LOGOLO	TOT TODO OF TOTAL
1015	

1910			Set Start	行的法律
J.Sult #	[loth	400) M.I.	2.9.2.25
Lay		Dry		和加热
June	Mary Property	1. Jack		
S SALLE	127-121	1.1.1.1	C. Al	-

Dry Dry Dry

July Ho further records.

Col. Ed Fletcher, Page 10.

的理论的合作	ESTIMATE OF FI	OW OF WAT	ER IN WEST SAN PASQ
1918			
Mammany	Dry		
February	Dry	公式 集赛和4000000000000000000000000000000000000	
March		(15 ac.ft	or 750 H.I. for 1
April			for 20 days)
LAY SAL	448 ag. It.		
une	91 ao.ft.		for 20 days)
uly	8 ac.ft.	(21 H.I.	for 10 days)
uguet	Dry		and the second second
eptember	Dry		
otober	Dry	a the survey	
lovember	Dry		
agender :	Dry		
1913			
anuary	95 ac.ft.	(141 M.I.	for last 17 days)
ebruary			for 16 days)
arch			average for month)
pril	234 ac.ft.	(294 M.I.	for 80 days)
а ў			for part 1 day)
me	Dry		
uly	Dry		Service Decourses of a
usuut	Dry		
septomber	Dry		
lotover	Dry		
ovember		(380 M.L.	for 8 days)
)ecember			for 2 days)
1914			
annery	138 an ft.	(SIA N.T.	for 11 days)
ebruary			for 20 days)
ier en			average for month)
pril	225 ac.ft.		
DT .			for 17 days)
une		and the second	average for 5 days
1.1.1	Dry	WALLEN AND	
August	Dry		ALL ALL AND ALL
September	DEY		
and ampar			LANDER LE LANDER LANDER

No record for rest of 1914. Probably dry.

1915 January About 250 M.I. for 4 days. About 300 M.I. for 11 days. Dry on March 3rd. 360 M.I. on March 27. About 300 M.I. for 21 days. About 250 M.I. for month. Probably 250 M.I. for month. Probably 250 M.I. for month. Very little water, if any. None after August 8th. Dry February Mayon April May June July August September

No further records.



The following water appropriation made by H. Taylor at Carroll Damsite was filed in the Recorder's Office of San Diego County at the request of Ed Fletcher Co. (Makin) February 24, 1914. at 25 minutes past 10 o'clock A. M. and is recorded in Water Claims Book 4, page 203, a copy of which is given herewith.

II

Mr. Taylor assigned this appropriation to Ed Fletcher, same being filed October 22, 1914 at 5 minutes past 9 of clock A.M. and recorded in Water Claims Book 4, page 248. Mr. Fletcher has not to this date transferred these

rights,

Vicinity Cressent Valley - Water Claims Book 4, page 203.

MODICE OF APPROPRIATION

NOTION IS HEREBY GIVEN, that the undersigned H. Taylor, claims and appropriates all the water flowing or hereafter to flow in the channel of the Bernardo River, otherwise known as the San Dieguito River or Santa Ysabel River in the County of San Diego. State of California, at the point where this notice is posted, being in the southwest quarter of the northeast quarter of Section 18, Township 13 South, Range 2 West, San Bernardino Meridian, together with the water from all creaks or affluents of said river, to the extent of Ten Thousand Inches measured under a four inch pressure of the continuous flow of said stream.

The purposes for which said H. Taylor appropriates and elaims said water are for the irrigation of land in the said County of San Diego, State of California, and for horticultural and agricultural purposes and said lands and for domestic purposes.

The places of intended use of said water are on the following described lands situated in the County of San Diego, State of California, to-wit:

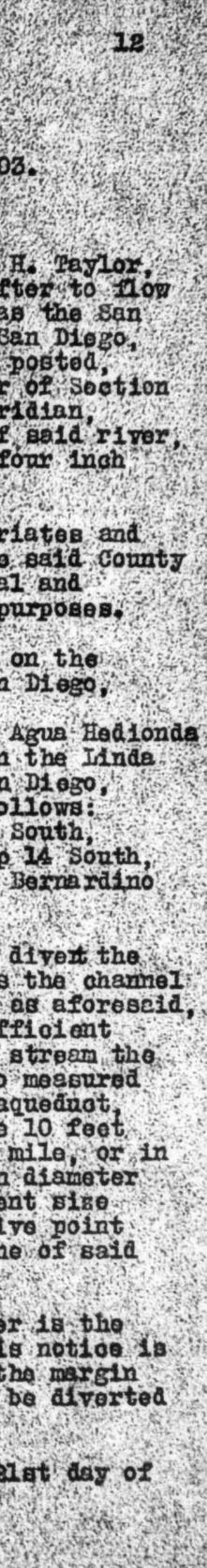
On the Bernardo Rancho, San Dieguito Rancho, Agua Hedionda Rancho and Los Penasquitos Rancho, on lands included in the Linda Vista Irrigation District: on lands in the City of San Diego, California, and on lands in fractional townships as follows: Township 12 South, Range 4 West: Township 13 South, Bange 4 West: Township 14 South, Range 4 West: Township 14 South, Range 5 West: and Township 14 South, Range 2 West, San Bernardino Meridian.

The means by which said H. Taylor intends to diver the said water is by the construction of a solid dam across the channel of said river at the point where this notice is posted as aforesaid, 150 feet in height more or less, in order to divert sufficient waters of said stream to make up with the flow of said stream the said continuous flow of Ten Thousand Inches of water so measured as aforesaid, also by means of a flume, ditch, cement aqueduot, tunnels and pipes leading from said dam, the same to be 10 feet in width and 4 feet in height on a grade of 5 feet per mile, or in the case of a circular conduit the same to be 5 feet in diameter on a grade of 25 feet per mile, the same to be sufficient size to carry the requisite amount of water at each respective point and diminishing as the supply is utilized along the line of said conduit.

The place of intended diversion of said water is the place where said dam is to be constructed and where this notice is posted as heretsfore stated, and also at points along the margin of the Reservoir, created by said dam where water will be diverted by pumps.

IN WITNESS WHEREOF, I have put my hand this 21st day of February, 1914.

Appropriator.



State of California, SS. County of San Diego,]

On this 23rd day of February, A. D. 1914, before me, Minnie Schaffnet, a Notary Public in and for the said County, residing therein, duly commissioned and sworn, personally appeared H. Taylor, known to me to be the person whose name is subscribed to the within instrument, and he duly acknowledged to me that he exeouted the same.

IN WITHESS WHEREOF. I have herewite set my hand and affixed my official seal, at my office in the County of San Diego, the day and year in this certificate first above written. Minnie Schaffnet

Notary Public in and for said County and State. (SEAL)

Recorded at request of Ed Fletcher Co. (Makin) February 24, 1914, at 25 minutes past 10 o'clock A. M.

> John H. Ferry, County Recorder, By W. Howard Ferry, Deputy Recorder.

15

Assignment of H. Taylor, Water Claims Book 4, page 248.

I. H. Taylor; in consideration of Ten Dollars (\$10.00) do hereby grant, bargain, sell, assign and transfer to Ed Fletcher, all water and water rights, privileges and all claims and right to appropriate water referred to in the notice of appropriation dated this 21st day of February, 1914, subscribed by me and a copy of which is hereto attached and made a part of this instru-ment and I further hereby grant, bargain, sell, assign and transfer to said Ed Fletcher, all my right, title, interest and claim in or to the water referred to in the said Notice of Appropriation and all my right to appropriate, take, use or impound said water and all my rights to the water of the Bernardo River, otherwise known as the San Diegoito River or Santa Ysabel River, or any of its affluents or tributaries.

IN WITNESS WHEREOF, I have hereunto set my hand this 25th day of February, 1914.

(Signed) H. Taylor.

State of California, County of San Diego.

On this 25th day of February, A. D. One Thousand Hine Hundred and Fourteen, before me, Lou B. Mathews, a Notary Public in and for the said County and State, residing therein, duly commissioned and sworn, personally appeared H. Taylor, known to me to be the person whose name is subscribed to the within instrument, and he duly acknowledged to me that he executed the same

IN WITNESS WHEREOF, I have hereunto set my hand and affixed my Official Seal, at my office in the County of San Diego the day and year in this certificate first above written

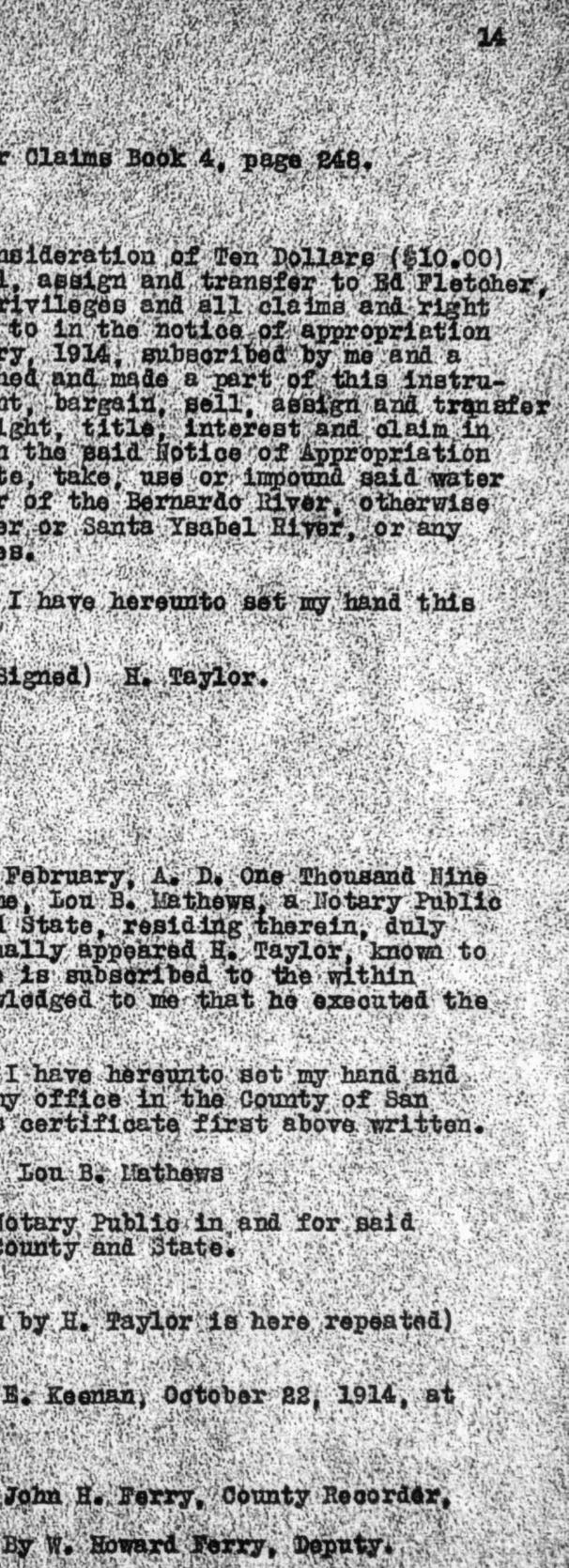
Lou B. Lathews

Notary Public in and for said (SEAL) County and State.

(Above Notice of Appropriation by H. Taylor is here repeated)

Recorded at the request of W. E. Keenan, October 22, 1914, at 5 minutes past 9 o'clock A. M.

John H. Ferry, County Recorder,



(San Pasqual Valley Ditches)

NOTICE OF APPROPRIATION

Miscellaneous Records No. 4. page 276. San Pasqual, Dec. 25, 1876. Notice is hereby given that we, the undersigned, fourteen hundred and forty inches of water (1440 in.) here flowing in the San Bernardo River in Section 36, Township 12 1 W., San Bernardino Meridian, San Diego No., California, measured under four inch pressure, for the purpose off irrigation.

We intend to divert the said water by means of a ditch and flume carried along the south side of the Valley (San Pasqual) and the surplus water we propose to empty into the Santa Maria Creek and so back to the San Bernardo River. And we further give notice that we propose to incorporate ourselves into a company, for the purpose of carrying

out the above scheme.

W. R. Stewart A. F. Brown John Judson A. Olevinger John Clevinger Robert French

Recorded December 28th, 1876 at 10 o'clock A.M. at request of J. Judson.

> A. G. Grant, County Recorder By E. G. Haight, Deputy.

Rockwood's Quejito Greek Appropriation - Water Claims Book 2. p. 464.

NOTICE

Is hereby given that the undersigned claims and has apropriated the water in this Canon a Branch of the San Pasqual River here flowing on Section Twenty-six (26) Township Twelve South (12) Range (1) West, San Berdino Meridian, San Diego Co. California to the extent of One Hundred Miners Inches. That the said water is claimed and apropriated for irrigation and domestic purposes, and the place of intended use is upon my ranch in Section 26 and 35 of said Township, and that the undersigned intends to divert said water by means of a ditch of sufficient capacity to carry the same.

San Pasqual, Dac. 11th. A. D. 1894.

B. B. Rockwood

State of California; SS. County of Ban Diego,

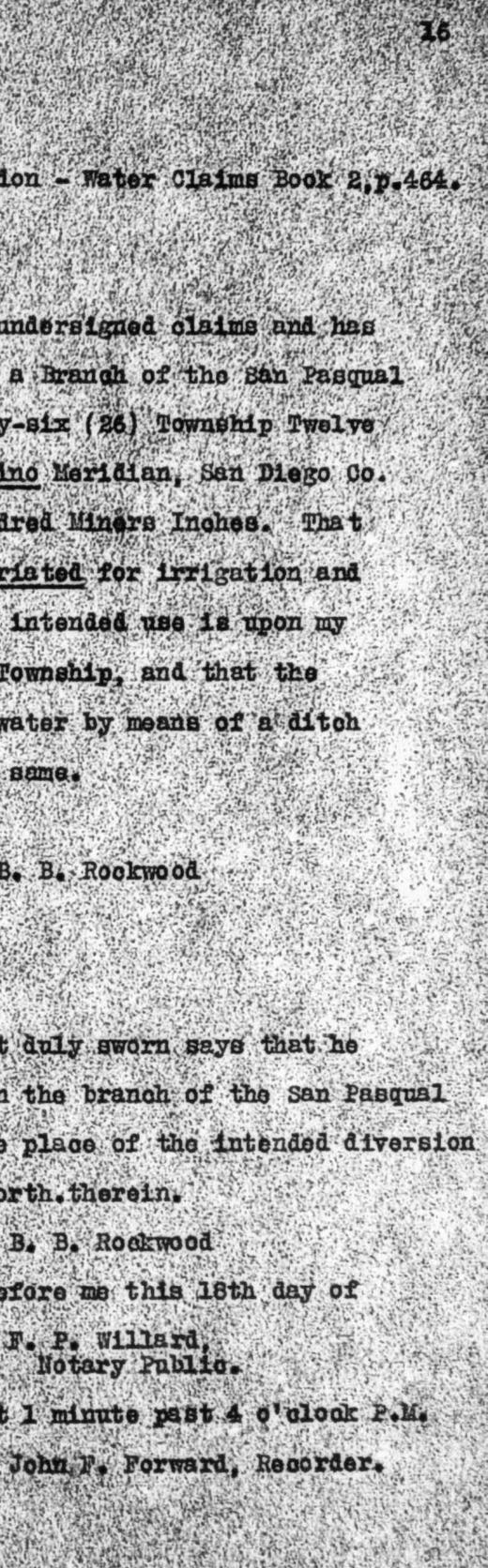
B. B. Rockwood being first duly sworn says that he posted a copy of the above notice on the branch of the San Pasqual described in the above notice at the place of the intended diversion and for the time and purposes set forth. therein.

B. B. Rockwood

Subscribed and sworn to before me this 18th day of December, 1894.

F. P. Willard Notary Public.

Received for record Dec. 19, 1894 at 1 minute past 4 o'clock P.M. at request of F. P. Willard.



TRUSSELL'S - SAN FASQUAL DIVERSION

Water Claims Book 4, page 40.

Notice of Water Appropriation

Notice is haraby given that we, the undersigned, hereby appropriate Twenty Thousand (20,000) inches of the water flowing in the Bernardo (or San Pasqual) River, the point of diversion of said water being at the place of posting this notice on Section 51, Township 12 South of Range 1 Bast of S. B. M., said water to be conveyed from point of diversion in an open ditch, flume or pipe line to lands of undersigned or our associates, and to be used for the irrigation of said lands, the same being located in the San Pasqual Valley, San Diego County, California.

Ray Trussell

S. F. Wood

Bitness, G. F. Potts, Feb. 9, 1910, 3:30 P.M.

Recorded at Request of claimant Feb. 14, 1910 at 45 minutes past 10 o'clock A. M.

John H. Ferry, County Recorder, Fee \$0.80. By Walter Forward, Deputy Recorder.

Various appropriations of water have been made on

the Santa Maria Greek. With the probable exception of the Molybdenite Mining Co. and the Volcan Land & Water Co's right, no effective rights occur.

For copies of these see Index to Water Claims Book 4, since year 1910.



County Clerk Office - File /925

Articles of Incorporation of East San Pasqual Water and Improvement Company, Dated May 4th, 1896 - Filed May 25, 1896.

Amount of Capital Stock actually subscribed \$7,738.

19

	Amount
	T CTH
John B. Judson 135 Fred D. Judson 27	3, 375
A. Harchus	1,437.5
A. H. Striplin A. D. Trussell 32	450 800
Ray Trussell. 40	1,000

The purposes for which it is formed are:

To buy, acquire, construct, hold, maintain, improve, use, hypothecate lesse and sell water, water rights, reservoirs, water works, conduits, and squeducts of all kinds to divert, store develop, convey and distribute water for domestic, irrigating, mechanical power and all other beneficial uses in the said County of San Diego, State of California and to acquire, buy, hold, maintain, use, develop, hypothecate, lesse and sell such water and water rights for any and all of such uses in the said County. Also in said county to sequire, buy, hold, improve, use, hypothecate,

loase and sell roal estate of overy kind and character.



Ed Fletcher Papers

1870-1955

MSS.81

Box: 36 Folder: 12

Business Records - Reports - Ellis, Thomas P - "Water diversion in San Pasqual Valley"



Copyright: UC Regents

Use: This work is available from the UC San Diego Libraries. This digital copy of the work is intended to support research, teaching, and private study.

Constraints: This work is protected by the U.S. Copyright Law (Title 17, U.S.C.). Use of this work beyond that allowed by "fair use" requires written permission of the UC Regents. Permission may be obtained from the UC SanDiego Libraries department having custody of the work (http://libraries.ucsd.edu/collections/mscl/). Responsibility for obtaining permissions and any use and distribution of this work rests exclusively with the user and not the UC San Diego Libraries.