NATIONAL ARCHIVES & PUBLIC RECORDS SERVICES OF PAPUA NEW GUINEA

# PATROL REPORTS

DISTRICT: WEST SEPIK STATION: AITAPE VOLUME No: 17 ISBN: 9980-911-09-3 ACCESSION No: 496.

## PERIOD: 1966 - 1967

Filmed by/for the National Archives of Papua New Guinea, PORT MORESBY - 1945

Sole Custodian: National Archives of Papua New Guinea.

# **Papua New Guinea Patrol Reports**

Digitized version made available by



**Copyright:** Government of Papua New Guinea. This digital version made under a license granted by the National Archives and Public Records Services of Papua New Guinea.

**Use:** This digital copy of the work is intended to support research, teaching, and private study.

**Constraints:** This work is protected by the U.S. Copyright Law (Title 17, U.S.C.) and the laws of Papua New Guinea. Use of this work beyond that allowed by "fair use" requires written permission of the National Archives of Papua New Guinea. Responsibility for obtaining permissions and any use and distribution of this work rests exclusively with the user and not the UC San Diego Library.

**Note on digitized version:** A microfiche copy of these reports is held at the University of California, San Diego (Mandeville Special Collections Library, MSS 0215). The digitized version presented here reflects the quality and contents of the microfiche. Problems which have been identified include misfiled reports, out-of-order pages, illegible text; these problems have been rectified whenever possible. The original reports are in the National Archives of Papua New Guinea (Accession no. 496).

MINIONAL ARCHIVES OF P.N.G. - WA CANI.

[Contents for Vol.	17]	PATROL REPOR				496.	
PERORT No:	FOLIO	OFFICER CONDUCTING PATROL	3	AREA PATROLLED	MAPS/		FICH#1 No:
[]] 2 OE 1967/67	1=15	J.KABISCH (	20	ATTARE WEST COAST AND INLAND	MAP_	30-11-66 13.12.66	
ATTARE							
[] ] OF 1966/67	1-M	A. A. BRODIE	0.4	ATTAPE EAST COAST CENSUS DIVISION	MAR	5-9.66 - 21.6.66	
[2] 2 OF 1966/67	1-11	J. KABISCH	CPO	ATTADE EAST COAST		26.9.66 - 7.10.66	
[3] 3 OF 1966/67	1-8	J. KABISCH	CPO	ATTAPE EAST COAST		3.11.66 - 17.11.66	
[""] OF 1966/67	1-12	J. KABISCH C	.p.o	ATTADE WEIT CONSTAND TRUCAND		31.1.67 - 4.3.67	
5 5 OF 1966/67	1-14	A · A · BRODIE	P. 0	ATTARE INLAND LOCAL & ISLANDS GD		26.5.67 - 9.6.67.	
		3		1			
A		1 25	READER		1		1

.

## PATROL REPORTS WEST SEPIK DISTRICT 1966-67

## SISSANO

268-57/68.

0

0

Patrol No.	Officer Conducting Patrol	Area Patrolled
2-66-67	J. Kabisch	Aitape West Coast and Inland
	AITAPE	

1-66-67	A.A. Brodie	Aitape east coast Census Div.
2(special)-66-67	J. Kabisch	Aitape east coast (part)
5-66-67	A.A. Brodie	Aitape inland/Local & Islands Census Division
3-66-67	J. Kabisch	Altape East coast (part)



(IS

TERRITORY OF PAPUA AND NEW GUINEA

PATROL REPORT

District of
Patrol Conducted by. A.A. Brodie, Patrol Officer
Area Patrolled
Patrol Accompanied by Europeans J. Reiniach, Calest Patrol Officer.
Natives No. Posters B.P.M.G.C.
Duration—From. 5/9/1966to21/.9/19.66.
Number of DaysBoyesteese
Did Medical Assistant Accompany ?
Last Patrol to Area by-District Services/19.66
Medical Horgeber/19 65
Map Reference
Objects of Patrol. Canasa Revision, H.G.L.T.R.O. sattors, Routine Administratio
Director of Native Affairs, PORT MORESBY.
Forwarded, please.
1, Ater
1 11/1966. District Commissioner
Amount Paid for War Damage Compensation £
Amount Paid from D.N.E. Trust Fund £

Amount paid from P.E.D.P. Trust Fund ....



TERRITORY OF PAPUA AND NEW GUINEA

STRIGT

HEADQUARTERS

1966

a

GRAT

0

Department of District Administration.

67-16-3

District Office, <u>VANIMO</u>, West Sepik District.

3rd December, 1966.

The Director, Department of District Administration, (15 KONEDOBU.

AITAPE PATROL REPORT No. 1 of 1966/67

Your 67-16-3 of 23rd November 1966 refers.

The Assistant District Commissioner did forward his comments on this Patrol Report but it was not sent through with my covering letter. For this I apologize.

The sum of \$1500.00 is being allocated from M.N.W.(E) for Aitape roads for this year and it should assist to encourage the people with their self help programme which appears to be the best chance these people will have for some time of getting their road. I did a survey of the coastal road in 1960 and reams have been written since but funding seems to be as far away as ever.

Mr. Roach seems to miss the point when he says that "the Administration will do no more on the road until there is more economic development". The truth is that until it can be proven that economically, politically and socially the Aitape-Wawak Road is more important than many other important roads in the Territory we will have to take our chances, such as they are. Obviously we have not yet been able to achieve a high enough priority, although Willings & Partners have been retained to survey and design roads in Aitape.

J Clancy,

c.c. A.D.C., AITAPE



Telegrams DISADM Our Reference 67-1-2.

Tel phone

Mr

If calling ask for

at

RATIC

G

OCT 1966 UISTRIC

Department of District Administration

Sub-District Office, Aitape, West Sepik District. 13th October, 1966.

The District Commissioner. District Office, Vanimo.

#### Aitape Patrol Report No. 1 of 1966/67

Attached please find two copies of the abovereferenced report.

#### Introduction.

Most of the Chinapelli, Afua and Charok people live on the coast however Mr. Kabisch will visit the village sites in the near future. I am glad that outstanding land matters have been finalised.

Mr. Kabisch has since the end of the patrol, spent some time directing voluntary village efforts along the proposed Ulau/Suain road, which is now open as far as Deia village.

#### Native Affairs.

It is pleasing to note that Local Government matters are taking up more time in village affairs, albeit more space in patrol reports. Of prime importance now is the cementing of relations between the people and the Council and any suggestions to the Council executive on how revenue can be properly expended is always welcome. You are awarew that since the visit by Mr. Page, machinery for Land Demarcation and Adjudication has been set up.

#### Health and Hygiene.

Aid Posts are regularly by staff from Aitape. The provision of adequate and safe water supplies has always been a problem along the coast. No doubt the Council will make much of, a report on water supplies now being prepared by the Water Resources Survey team in the area.

#### Village Housing.

Given time I hope housing in all Aitape villages will improve. I intend to introduce the sago blind looms to this coastal area and there is no reason why building should not improve ...

#### Roads and Bridges.

Muchhas been said and written on the coast road. It remains a limiting factor in all development (at least in the eyes of the Aitape people) of many promises made by the Administration since the end of the war.

At the moment an engineering Consultant team, Willing and Partners, is in the area and their report is awaited with interest. In themeantime local volunt=ry work by the people will push sections of the road through. A lot of work has been done on the Ulau/Suain read under Mr. Kabisch's supervision. The completed bridges etc. have already opened the road to Deia.

#### Agriculture.

Coconuts remain the basci potential of the coast. The Agricultural Officer is to patrol the area soon to establish driers in all villages, and inspect coffee gardens.

It remains a stalemate-the Administration will do no more on the road until there is more Economic Development and there will be a slowing down of such development until the road is through.

Agriculture Cont'd.

At the moment all we can do is carry on with a self help programme of clearing and construction, but it will be necessary for the Administration to assist with materials and some funds.

#### Bomb Disposal.

1ª leaffer

A

63

b

Could it be arranged for an Army disposal expert to visit Suein in the near future?

The patrol was well conducted and the report thorough. Mr. Brodie needs to visit all villages and learn the particular problems of the people before he can successfully work as a Council Advisor.

Claims for allowances and F.O.J.'s are attached.

J. H. Roach

Assistant District Commissioner.

(B

67-16-3

a

0

-

10

0

23rd Hovember, 1966.

District Commissioner, West Sepik District, VANING.

#### AITAPE PATROL REPORT NO. 1 OF 1966/67:

The abovementioned patrol report written by Mr. Brodie is acknowledged. It is noted that though adequate patrol instructions were issued by the Ageistant Bistrict Commissioner, he failed to comment on the results of the patrol. His comments would have been of value.

2. It is unfortunate that a time limit was set for this patrol. Another week could have been well spent and would have helped generally in improving the image of the Administration.

3. The report sets out clearly the native situation and your letter to the A.D.C. sets out clearly action arising out of the report.

4. The patrol was well conducted and well documented and certainly carried out in a manner which fully met the patrol instructions issued.

(J.K. McCarthy)

c.c. The Director, Department of Bistrict Administration, KONEDOBU, Papua.

1 5 NOV

W67-1-3

0

District Office, VANIMO, West Sepik District. 7th November, 1966.

67. 16. 30

were por acc

Clancy, Stoner,

The Assistant District Commissioner, AITAPE.

#### AITAPE PATROL REPORT No. 1. 1966-67

Please thank Mr. A. Brodie for a well written and well presented Patrol Report.

I realise that a set time was given for the patrol to return, however, I am not in favour of lining willages away from their home ground. It tends to give the people the feeling that the Administration is not terribly interested in them. It is also hard, if the rest house is in disrepair to get them to put it in good order, when it is not used frequently.

You may care to have the question of radies brought before the Council, and that some be purchased.

Adjudication Committees have I understand been already formed in the Sub-District. I suggest that you put some of them to work on land matters.

Headquarters will be notified about the land.

Seventy child en is a lot for one teacher to have to handle. The matter will be brought to the attention of the District Inspector, and an endeavour made to have another teacher posted to the Yakawal school.

Mr. Kabisch has done some excellent work on road construction. I have now been informed that the road to Seia has been completed.

I suggest you ask the Agricultural Office to have a look at the coffice and give these people the technical advice Mr. Brodie suggests.

A good patrol and a good report.

Sub District Office, Aitape, West Sepik.

3rd September, 1966.

Mr. A.A.Brodie, Patrol Officer, Aitape.

6

6

60

0

0

#### PATROL No. 1 1966/67. EAST COAST.

Please make arrangements to patrol the "ast Coast Census Division. Hr. J. Kabisch, Gadet Patrol Officer, will accompany you and you should have his assist in presenting your report which should follow the form outlined in Departmental Field Instructions.

2. Complete a full census check of the villages in the Division. The District Commissioner has asked that figures be kept up to date.

3. Complete the purchase of the Raihu Diversion Land and pay over outstanding compensation. There are a number of outstanding investigations under the N.G.L.T.R.Ordinance at Takasul and Matapan that require finalising.

4. The Siau Council Tax Patrol should be moving into the villages in the Fast coast soon. Propaganda talks on the need for anatim and the general development of Loal Covernment is always valuable.

5. It is evident that no funds will be allocated this financial year for any "ast Coast road so to avoid frustration and disappointment I want the village people to start work on the road themaslyss. Already the kink has been cut between Ulau and Suion. Walk along this cection with village leaders giving advice and assistance where necessary. It would be valuable experience for "r. Kabisch to be left to supervise part of the road works for a period so do this if the opportunity arises. There is some Armoo culverting at Aitape that be of assistance to the people working on the road.

6. Check with the Agricultival Officer on the extension plan for the <sup>5</sup>mat Const area. Encourage planters to increase eccount groves on an individual basis and explain to then the importance of proper maintenance of existing plantations. You are aware of the problem of marketing cours in the areas the master of the Sevengana has promised to call at Suien if a pickup of 100 bags can be guaranteed; is this possible ?

7. As you have conducted a number of such routine patrols further instruction is unnecessary. I want you to be back for the speamber 22nd meeting of the Size Council.

J.H.ROACH. Assistant District Commissioner.

67-1-2

Sub-District Office, Altape, West Sepik District. October 12th, 1966. -

Assistant District Commissioner, Sub-District Office, <u>Aitape</u>.

#### Altape Patrol No. 1 of 1966/67.

Patrol Conducted By:

A.A.Brodie, Patrol Officer.

Aitape East Coast Census Division.

Area Patrolled:

6

6

6

10

.

0

D

Personell Accompanying:

Mr. J. Kabisch, Gadet Patrol Officer. Two members, R.P.N.G.G.

Laration of Patrol:

Last Patrol to Areat

Objects of the Patrol:

Map Reference.

September 5th, 1966 to September 21st, 1966.

D.D.A., - May, 1966. P.H.D. - November, 1965.

Census Revision.
N.G.L.T.R.O. matters.
Rountime Administration.

Patrol Map attached.

#### Introduction.

6

6

65

4

4

The primary aim of this patrol was Census Revision of the villages in the Aitape East Const Census Division. All villages but three, vis. Chinapelli, Afua and Charok were visited by the patrol. Time available made it impossible to visit these villages and they users assembled on the coast, where they were censused and serviced.

The patrol also enabled symplif to make my initial contact with the people of this division and presented the opportunity to gain an idea of the environmental, economic, geographic, personal and group factors which could influence and dictate the conduct and attitudes of the people.

Affairs requiring sottlement under the N.G.L.T.R. Ordinance were attended to at Takamul and intapau and are submitted under separate cover, as are the decuments pertaining to the completion of the Raihu Diversion Land Componantion matter.

Other routine administrative duties were carried out by the patrol and the dissemination of news and information was executed by means of verbal communication.

The patrol was accompanied by Mr. Kabisch, Gadet Batrol Officer. Mr. Kabisch has a reasonable commund of the Pidgin English language and it is folt that he is capable of undertaking Cield duties without direct supervision.

Patrol Deary.

Nonday 5/9/1966

Departed Aitape 0530 hours. Arrived Raihn River 0530 hrs. Completed creasing by cance at 0915 hrs. Proceeded per tractor to Vokan, arriving 0940 hrs. Gensus Revision completed 1915 hrs. Lanch. Completed inspection of villars and environs 1920 hrs. 1700 hrs. Vokan and Pro vil ages en masse for 'alks on Council, ourrent matters of interest etc. and dispute heard. Discussions with councillor and other individuals until 2030 hrs.

Beparted Vokau 0730 hrs. preceding patrol and in company of councillor and committee member. Inspected Pro village. Doparted for issign of 0820 hrs. Arrived Lemiang at 0840 hrs. Courtesy visit to Mission. Note arrived from A.D.G., Aitape re a land dispute between the Schod/Angel and Lemiang people. 0940 hrs. proceeded in Mission Launch to Migda River, in company with representatives of both groups. Interim setlement Fonched. Returned to Lemiang 1250 hrs. Inspected village. Consus completed 450 hrs. inspected 1955 hrs. Froblems discussed and general talks until 2300 hrs.

Wednesday 7/9/1966

Beparted Lemieng 0815 hrs. for Paup, arriving 1100 hrs. Consum of Paup and Afum completed 1450 hrs. Inspected village. 4800 hrs. talks re council and other matters. Dissourcions followed. Geopleted 2200 hrs.

Tuesday 6/9/1966

1.

8/9/1966

0730 hrs. to Paup 7 to hear a minor land dispute. Main body of patrol proceeded to Yakamul 1. 0630 bra. doparted for Yakamul. Road fair. Walked with Paup parties who are disputing land with the Yakamuls. parties and are algoring that the rap's. Arrived Noted boundaries as related by the Panp's. Arrived Yakamul 1 1020 hrs. Census complete Dor. Talke re Council ste. to 1850 hrs. Recorded Faup - Yakamul land dispute. General talks with councillor, committee and other villagree until 2300 hrs. 11/9/1966

OBCO hree to Yalaami 2. Inspected achool. Cens s of '2' and Charok completed 1350 hra. Village inspect ed. Fair, some rebuilding required. For rost house to be aited between both Villages. Talks with Councillor re general matters and copra production. 1730 hra. began talks on Council sto.Finished 1950 hrs. Final order made. Disputes and complaints, many involving somen, heard until 2730 hrs. General talks with visitors to rest house, and priest from Ulau. Departed Takasul 2 for Ulau at 0750 hrs. A

-ied by a group of Yakamuls engaged in a land dispute with the Ulau people. Net by the Ulau disputants at Drisboi plantation. Instant arguing began over the Clau/Takamul land boundary. Peace was restored after fifteen minutes discussions and patrol errived at Ulau at 1050 hrs. Actual walking time 1 hr. 50 mins. Census revision carried out and village inspected. Talks with Councillor and gommittee re council economic crops etc. 1600 hrs. villagers on masse for talke re Council etc. Completed 1750 hrs. Courtesy wisit to Mission.

To Usu 2 , departing '1' at 0800 and arriving at 1000 hrss, wis mission. Willings lined and consussi, talks given. During evening to 1900 hrs. general talks, minor land dispute cettled and several minor complaints heard and settled.

0730 hrs. demarted for Hihet. 4230 hrs. heavy rain, steep mountain track extremely difficult for empriors to negotiate. Arrived Minet 1430 hrs., las of carriers arrived with police escort at 1630 hrs. 1002 Raining decided to overnight at Mihet. Vil age small. no more than one dozen houses, Paid and rendered first aid carriers. Aid was mainly for leach bites and sore shouldors.

Departed Mihet 0800 hrs. , arriving Labuain at 0900 hrs. 1000 hrs. lined and consused villages of Labuain and Mihet. Inspected village, talk given. At night talks with Councillor and people. Several complaints made. Action to be taken in Atape.

0720 hrs. departed Labuain for Womais. Track fair. Passed through Aruk 0630 hrs. Still some people here. Instruction given bhat all but absolutely necess -ary inhabitants to live in Labuain. Hain occupation h we is the care of Labuain and Hihet pige. Womeis moction of track wide and well out. Arrived Wosmie 1445 hrs. Paid carriers. Consused the Womsis, Walihiga and Asapas people here. Housing fair. Talks to peolpe at night. People seem heen to improve their lot.

Departed Wonnis for Walihigs and Asapas at0730 hrs. Arrived 0820 hrs. Inspected village. Clean, housing - fair. Departed Amapas at 5930 hrs. for Malin, proceed -ing via a native track over the mountain range month of Asapas to the Sirita Creek and thence following the Danmap River to Malin, arriving there at 1430 hrs. Net C.P.O.Kabisch and main body of patrol which had proceeded to Malin via the Danmap R. without visiting Walihiga/Acapas. Census revision completed, village inspected and departed for Balup at 1515 bra. Arrived

10/9/1966 Saturday

11/9/1966 Sunday

12,9,1966 Monday

18/9/1966 Tuesday

14/9/1966 学会政策基本分 Undna doy

Thursday 15/9/1966

Thursday

6

6

Friday

2.

Thursday con t. 15/9/1966. Census revised. Talks given, to both Malin and Balup people. Ealup village clean, housing good. Goffee gardens in both Malin and Bolup obviously taken serious -ly.

9

18

Friday

6

6

8

16/9/1966

0800 hrs. departed Balup for Suain. Inspected gardens, both comcercial and subsistence which are established about 50 minutes malk south of Suain. Arrived at Suainfat 1050 hrs. Inspected village - very good, proceeded to Suain 1, arriving 1140 hrs. Courtean visit to Niscion, after talks with Councillor and consistee and village inspection. 1400 hrs. consus revision of Suain 2 begun. Intervyted by heavy rein and revision continued in rest house. 7740 hrs. prodeced mer Catholic Hission afteraft to Attape. Hr. Kablech and parter leater of this Attapes.

Office duties Aitape. Further talks on Lemieng Soleo/Angel land dispute. Arranged for small boat to pick up patrol at Sumin on 24/9. Arranged forward carge load of culverting maredon matting and other materials for use in construction and bridging of the Sumin/Ulau read.

Observed - Aitape. Afternoon assisted Public Servi -ce Paychologist Gooff Ord in execution of his duties. Arranged Mr. Ord's passage to Lumi, A.D.G. returned

Arranged M2 Ord spherose spin size Departure to Some office duties, pollee pays size. Departure to Jusin delayed by bad weather, finally executed at 130 hrs. Arrived Sunda at 1200 hrs. 425 hrs. depart -ed for Natapau, accompanied by a field assistant with Amstralin Aquitame Petrolaum Company and Sgt. Hemoi, R.P.F.G.C. 1315 hrs. met Nr. Kabisch who was returning to Sunin from Natapau, whore he had conducted a consus provinton. Arrived Ratapau 160 hrs. Carried out a Land investigation. 1900 hrs. gave talks re copre. coucil and other matters of Local interest. 2100 talks cosmod. Elaytte soitled.

Departed Matapau 0700 hrs. for Sugin accompanied by Sgt. Ramoi and Councillor Harai. Arrived Sumin 0915. Gave instructions for marking and closing off of an area where the Minsion pricet and myself had discovered a bomb. of approximately the 100 lb. variety.

Ship arrived 1130 hrs. with read construction materials. Gave instructions for ship to unload cargo, submrk Nr. Kabigoh and patrol and proceed to Ulau. 1310 departed Sumin for Ulau, walking with the Ulau councilior, committee and some villagers, along the recently cleared route of the old German read. Gave advice however desided it would be advantageous for Nr. Kabigoh to return and assist in construction of the read and necessary bridges.

1420 hrs. arrived Data village. Inspection - hous -Ing good. Arranged to take coffee produced here to Aitapo, per the small vessel maining at Tham. 1540 found a rusted dmerican hand greasde on road. Made a leaf oraddle for it and carriedit to Tham. from whence it was disposed of at sea. Arrived Unu at 1630 hrs. Bearded the hired small beat 'Santa Heria' and departed for Aitape at 1715 hrs. after Leading Data coffee.

Arrived Altape 2250 hrs.

Ratrol Stood Down.

3.

Sunday 18/9/1966 Honday 19/9/1966 Tuesday 20/9/1966

Saturday 17/9/1966

Wednesday 21/9/1966

#### Native Affairs.

6

6

13

Generally the peole in this Gensus Division appear to be reasonably contented and seem to be a fairly active and progressive type, with the Susin villages commanding the most favourable attention in this regard. The majority of people in this division neem aware that successful economic activity will lead, amongst other things, to the attainment of a better standard of living and seem eager to invest their own labours as well as making unid a divise the and.

5.

well as socking outside advice, to advive this and. It is fortunate and pleasing to note that the indisoration consitted b. a former member of this Administration in Suain earlier this year is to all intents and purposes forgotten, the matter being regarded by the people as the fault of an individual and not of the Administration as a body.

This Census Division has been under the influence of the Siau Local Government Council for some eight months now. The councillers seem to be fair representatives of their constituents and they are on the whole i fairly well endowed with initiative and drive.

However the people have only a vague idea, or understanding of the Council, its present work, aims and its future role in the machinery of government. We a leaser degree this is true of the Councillors themsel--ves, however their regular contact and involvement with the work of the Council, by virtue of attendance at Council meetings, reflects a better understanding of this matter amongst them.

Considerable time was spont on talks in each village, explaining the reasons for the establishment of the Council, its present role and its future role in the peoples lives and the development of the district and country. It was stressed that the Council belonged to the people and that i its development and ability to aid them was directly propertionate to their interest in it and its activities.

I feel that there is an eagerness amongst these people to understand the Goundi system and that this was shown by the number of questions and discussions which followed group talks. Further and more frequent patrolling with the emphasis on council education, together with tangible evidence of the benefits of the council - such as council participation in the Stain - Ulau road - will immensely aid these people to adopt the coucil system as an intergral part of their lives and prevent any tegnation or retrograde steps in the people understanding and attitude towards the council. As a step i: further understanding, the patrol encouraged amall groups of people to come to Aitaps to observe Council meetings and material accomplianents.

The patrol noted that there were few radies in this Division and that a set carried by one of its members attracted great interest. The radie as an educational and propagands mode should be utilized in this aree, sepecially inland and it is submitted that the Goudi could purchase radio receivers at a bulk rate and dispose of them to villages in this Division at a reasonable price.

In all villages the patrol advised of the current Facific Islands Regiment recruiting campaign and an eagor response was recorded in most villages.

Several land disputes were brought to the attention of the patrol Some of these involved small parels of land within the general village environs and these were settled and recorded in the respective village B books. Disputes involving larger areas of land, between the Lemiong -Seleo/Angel pools, the Paup - Takamul people and the Takamul - ULau people were recorded. It is felt that these disputes could be settled by a Lands Demarkation and Adjudication Committee.

Many other types of disputes of a minor nature were brought to the patrol for adjudication and all were settled amicably. Bomba.

A war time bomb of approximately 1001bs, was discovered at Sudin and the general area where the bomb lies has been closed off and the local population warned not to go near the general vicinity.

#### Health and Hygiene.

The health of the East Coast people is generally good. Several cases of minor cut: and scratches were treated in the inland villages by the patrol, however it would appear that the Aid Posts established at Lemieng, Faup. Ulau and Suain are utilized by most of the coastal people, and no cases of scrious sickness were noticed by the patrol or brought to its attention. The villages of Labuain and Wihet share an Aid Posts with several Demikikir villages and the post is supplied and supervised from Dreikikir. The Womain, Walining and Asapas people can attend either the Suain or the Maprik Aid Post for tmants, however in most cases sees to prefer the walk to Maprik. A request was made by the Womais/Walihiga, Labuain/Wihet people to have the Wihet A.P.O., who services the Dreikikir Such a move would give these inland villages a central Aid Fost and it could be serviced eachly enough from Aitape.

A new Aid Fost was nearing completion at Ulau No. 7 at the time of the patrolb visit.

In all villages there was a definite laxness in the use and care of village latrines. Accordingly talks were given on the health factor involved and where necessary instructions were given for the construction or alteration of latrines.

Water supplies in most villages were sufficient and of a reasonab -le standard, however these were observed while the good season provaided and it is felt that many would deteriorate and become polyhigh during times of heavy rain. The villages of Yakamul 1 and Paup were not well placed for water supplies. In several villages interim measures such as wells built of 44 gallon drums were recommended.

#### Education.

3

64

Schools are provided by the Franciscan Mission at Lemieng, Ulau and Suain, while the Administration has established a school at Yakamul.

Of the distion schools, the Suain organization is the only one without teachers possessing some kind of recognized qualifications. Classes to standard three are conducted at Suain and three are approximately onshundred pupils attending the school. These children come mainly from the Suain villages, however a small percentage of children HEE from the Matapau, Balup, Malin and Womsis villages also attend. In 1967 it is hpjed to have the school recognized by the Matuation Department, as a result of restrifting with a group of teaching nums.

At Ulau and Lemieng the Mission schools conduct classes up to standard HHHH two. There are two certificated teachers at Ulau and two at Lemieng, which also has a Permit teacher. Noth these schools have an attendance of some eighty pupils. The Ulau school except for one or two pupils from inland villages,

The Ulau school except for one or two pupils from inland villages, services the Ulau group of villages only, while the Lemieng school draws its pupils from Lemieng, Vokau, Fro and to a lesser degree, Paup. The Mission also conducts Catechist type schools, where purely

The Alexand also conducts caternist type scanools, where purely academic schools are not found. These sees to concerntrate on the teaching of religious dogma, although the teachers are reputed to show sporadic interest in the more academic forms of schooling. None of these teachers are qualified to do this and from past experience and from listening to the opinions of the affected villagers, it would probably be as well if caterhists kept ty religion.

The Yakamul Administration school takes children to standard one. The school is staffed by one native teacherand it would appear that his efforts are equal to those of the Yakamul people, who built the school in an amasingly short period of time, earlier this year. The teacher takes both pemp class and standard one, the former in the morning and the latter in the afternoon. In all some seventy children attend this school.

This schol commands great interest smongst the inland village prophe and many arg keen to see some of their children attend this schol in 1967. It is to hoped that staff and facilities will be available to accept these new pupils, in addition to Yakamul children who will be ready to attend schol nert year.

#### Village Housing.

With regard to the state of repair, housing in this area was fairly good. In the Yakamul group of villages it was necessary to give instructions for several new structures to be constructed. Similar action was necessary at Lemieng, Ulua, Labuain and Matapau.

In Yakamul,it was found necessary to forward to Aitaps for court action an individual who had obviously made no effort to obey a previous instruction to rebuild his house. The instruction had been issued in January, 1966, and no remedial action had been taken up to the time of the patrol's arrival. This was the only once requiring such action.

In most villages there was evidence of a genuine effort by the people to keep housing in a good state of repair and to replace eld and dilapidated structures. This was taken into account before any direct instructions were issued. Houses in this Division tend to lack vertilation and in some

Houses in this Division tend to lack vertilation and in some respects are rather small. Discussions on the alteration of present construction tendencies in order to improve ventilation and possibly lead to enlarged structures were carried out where necessary.

Host of the villages visited were clean and tidy. One or two instances requiring attention were brought to the notice of the Council ors concerned and rectifying action taken during the patrol's stay.

Rest honses were generally in good condition and served their purpose quite well. Just prior to the patrol's arrival at Lemieng, therest house suffered server Bi storm damage and consequently was demolished. At present it is replaced by a very small temporary structure. A new rest house is to be built within the next few months, During discussions at Takamul, it was decided to remove the rest

During discussions at Takamul, it was decided to remove the rest houses from the No.1 and No. 2 villages and resite one rest house between the two villages. It is felt that this will be a better arrangement from the Administrative as well as the village point of view. At present the rest house in Yakamul 2 is riddled with borors, while the No. 1 village rest house vill soon be in need of repairs.

#### Roads and Bridges.

0

Boads in this Consus Division consist mainly of bridal tracks. There is one section of road suitable to most vohicular traffic, which runs from the Rahu River to Lemieng. From Lemieng to Ulau the roate of the tracks alternate between following the beach and sections of an old army road which is located at warying distances up to several hundred Eest from the beach front. All tracks were cut and in fairly good condition, except for the track from Ulau to Mihet, over the coastal ranges, which was stream with fallen trees as a result of high winds prior to the patrol's entry into the area.

It would appear that the main problem in developing a coastal read in this division is the high cost of bridging the many streams and rivers which flow into the sea along this cost line. The idea of building bridges with lacal materials and labour would as doubt be thwarted in the wet season, when these streams assume the proper ions of large rivers.

From this point of view, it would appear that unless money is allocated to complete the Aitape - Ulau section of EMES/EMEME the Aitape -Weeak road, the only hope of building a road to service the Bast coast would be to build a road inland, where bridging would not be such a serious problem. From talks with the local people, it would appear that this could be done with local labour and resources. Such a road could possibly follow the general route of the old Gersan road, which would mean going as far inland as Chinapelli, firm and Charok and returning to the coastal area near Ulau. Genstal villages in between would be linked to the main route by service roads running between the rivers.

The section of road from Sunin to Ulau has been cut, however from Dein to Ulau, which represents about two thirds of thelength of the road there is much work to be done in the form of culverting , bridging, removing of tree stumps and in some sections immediate surfacing with beach or river gravel. The Sumin people have done an excellent job on their sectio -n of the road and the placement of three small bridges will see the road open to tractor traffic, as far as Dein. It is recommended that Wr. Kabisch return to Sumin and aid the people in completing this road section. Already I have shipped culverting and other necessary materials to Sumi and estima -te that up gore than ton days work will see the road point to Dein.

### Roads and Bridges Cont'd.

The people of Ulau and Deia have been organized, with their consent and through their Councillor into work teams, which will be rotated so that a maximum of no more than seven days per month will be spent on road work. Once again, in the next few months it would be advantageous if a D.D.A. officer could work with the people on the Deia -Ulau section once tree stupps have been removed, so that advice and every p possible assistance can be given. All going well, it is possible that this section of road could be open by late December this year. In final reference to this project, it is noted that the

In final reference to this project, it is noted that the Catholic Nission at Susin has given valuable fid to the people and that as the road opens, the Mission tractor and trailer will work with the people.

### Native Agriculture and Livestock.

The predominant Agricultural activity in this area is mainly of a subsistence type, although there is an increasing interest and participation in the field of each cropping.

The subsistence agriculture produces native legumes and fruits of most varieties while process and as fish (during the good sesson) pigs, cassowaries, sikaus and various types of tuch pidgeons are fairly readily available, NEWSERETATESTATEST Domesticated livestock consist many of dee, noultry, once sattle and dogs.

neinly of pigs, poultry, some cattle and dogs. In some vil ages, noterbly Lemieng and Yokamul, pigs are not kept in enclosures and are allowed to roam village entirons, causing animosity, damage to gardens and creating a health mennee. Particular attention was paid to this matter and the Council rule governing the possession and care of pigs was reiterated when necessary. Gattle are to be found at Suain and Ulau. In the latter village

Gattle are to be found at Suain and Olau. It has the secondly a these are owned by the pople and seem to be doing well. Recently a Stock Inspector visited the area and apparently was pleased with the condition of the animals.

Copra is produced by all constal villages and is the mainstay of economic agricultural production on the coast. The hot air type production unit is gaining popularity and is in use in the villages of Vokau, Pro. Lemieng (7), while a similar unit is mearing § completion at Suain. Elsewhere copra is produced by the moke house and sun drying mothods. At present the Paup people have no production unit of their own and prefer to use the facilities of the Ali Islanders. The salient problem involved in encouraging these activities

The soliest problem involved in encouraging these solivites on this constline, is not so much that of increasing production, as of emsuring reliable transport or markets for the finished product. This constline is classically inhespitable, it does not even offer one good cance anchorage, and during the Monscon season it is virtually impossible to utilize as transport. This matter is discussed furtherin BCONNEC DEVELOPMENT.

New coconst plantings were in evidence in most willage, the more outstanding example being at Sanin where a large plantation has been laid out near the present Hission airstrip. In other willages plantings tend to be haphensard and HMM often traces are not planted for enough apart. Plantation mintenance was generally of a poor standard. The patrol proffored advice on these matters, nevertheless it is folt that more technical advice on these matters and field assistance would be of more value.

Much interest is being shown in this Division in coffee as a cash erop, with the villages of Takamul. Ulau, Susin, Balup, Hilin, Labuain and Mihet the most active. Heall quantities are now being produced by most of these villages, but once again itis felt that more technical advice in the care and maintenance of these grops is necessary. Rice is being produced in small quantities by the Labuain and

Rice is being produced in small quantities by the inducial and Mihet people. Nome of the initial production has been taken to Maprik for processing and sale and technical advise and field service is rendered from the aforesaid centre.

#### Economic Development.

This area has many basically obvious economic prospects, mainly agriculturel, which when blended with the ingredients of hard work, tochnical assistance and a guarantse of being able to market products, should satisfyingly reward the people and constitute a definite step forward towards a viable sconomy. The patrol's experience of the people indicates that as a

The patrol's experience of the people indicates that as a group they are eager to better themselves and their way of life, and that they are prepared to help themselves, instead of waiting for an outside force to motivate them. In all villages of the Division there is economic activity, varying from copra production to gold mining. As stated earlier agricultural production is the mainstay of

As stated earlier agricultural production is the main erops. Rice growing is restricted to the south east inland villages and as yet is not of any importance.

Coffee production is of growing importance in the area and is assuming a noticeable percentage of the economic crops planted. Seven bags of coffee were transported by the patrol to Aiktpe on behalf of the Malin and Dela villages.

Copra production is the staple of the economy, such as it is in this area at the present time. Without doubt, a reliable means of transport to facilitate the marketing of these products would cause an uBourge in economic activity. However to date, the lack of transport has tended to emacinte the people efforts and consequently at times their will to advance.

Of course sen transport, if avaiable, can be utilized from the month of May until September, but in the remaining months sea transport cannot be used.

Perhaps this problem could be overcome by establishing copra storage sheds at stategic points on the coast. At present Nr. R.Parer of Aitape is considering establishing such a system at Sucia. The main idea is that a storage shed would be built and REFINITERS local copra production would be bought and kept in good condition unsil a pick by eas transport was possible. Such a system would be a boost to the least people and I am sure would lead to greatly increased economic activity. However to make the idea a commercial proposition, it would be necessary to include, at least initially. Ulau copra production, and the completion of the Suain - Ulau road should make this possible. Nevertheless, I feel that a solf-help inland road is a more suitable answer to the transport problems. It should also be remombered

Nevertheless, I feel that a celf-help inland road is a more suitable answer to the transport problem. It should also be remembered that such a road would open up large tracts of land, which in the opinion of the C.S.I.R.C. Soll Survey. Thich recently worked in this area, is quite capable of producing economic crops. A road through this area would probably do much to foster interest and increase economic activity in this Division.

Cold is produced in the areas around the South East island villages and at fius, Charok and Chinapelli. However production is not great and usually only a few individuals are engaged in this activity.

#### Census.

6


A revision of the consus was carried out in all villages. There has been an increase in population minee the last concus and details are shown on the Village Population Register attached to this report. Attendance was excellent, in keeping with the co-operative attitude shown throughout this patrol.


#### Conclusion.

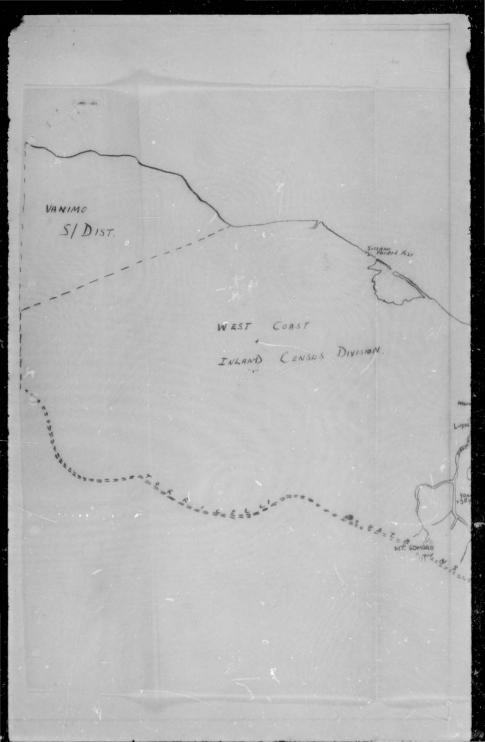
This was a routine patrol which posed no special difficulties. The objects of the patrol were acheived and all patrol personnel reveived a good reception in the villages visited.

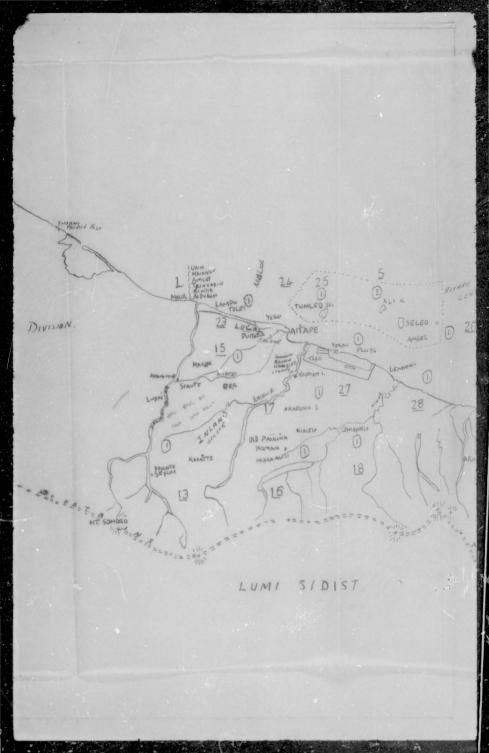
A.A. Brodie, Patrol Officer.

8.

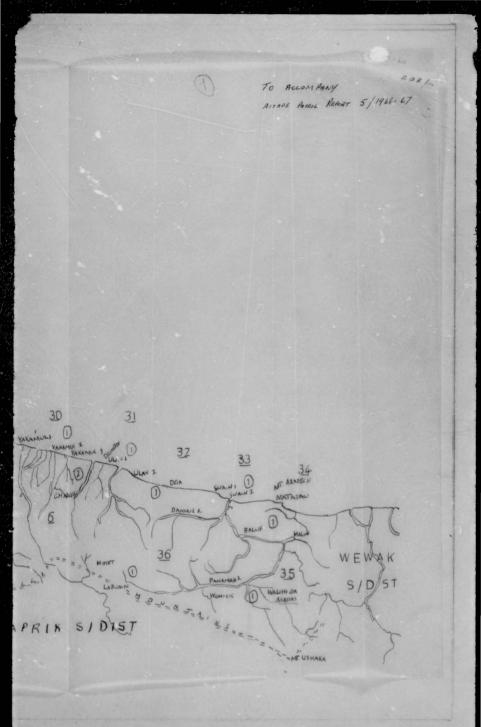












-----



TERRITORY OF PAPUA AND NEW GUINEA

# PATROL REPORT

Objects of Patrol.....Bridge Construction

Director of Native Affairs, PORT MORESBY.

Forwarded, please.

14 111.1966

48

Stee. District Commissioner

(9)

67-16-5

ula

MIGRA

鹿

7th December, 1966.

5

(2)

District Commissioner, West Sepik District, VANIMO.

#### AITAPE PATROL REFORT NO. 2 OF 1966/67:

Receipt is acknowledged of Mr. Kabisch's Patrol Report of his patrol to the Aitape East Coast and of covering memoranda from the Assistant District Commissioner Aitape and yourself.

No further action can be taken until a submission has been made to the District Co-ordinating Committee on the self-help activities by the people on the AITATE-YAKANDI-SUWAR road link. Any action that Cose result will depend largely on the Committee's recommendations.

Any new road construction of this nature should have the approval of the District Co-ordinating Committee at least before being proceeded with. Once funds are required then higher approval would be required.

The report adequately covered the activities of Mr. Kabisch, who appears to be showing energy and initiative in the field.

(J.K. McCarthy) DIRECTOR.

67. 12. 5



67-3-13

a

IGI.

District Office, VANDAO, West Sepik District.

14th November, 1966.

The Assistant District Commissioner,

## SPRCIAL PATROL ALTAPE No. 2 1966-67

Please thank Mr. Kabisch for his patrol report, and I congratulate him on the work he is going.

I fully agree that the District Coordin ting Committee should be made aware of the self help programs, and I would point out to you, that it is your job to make them sware, but yen are cortainly not going to do it by generalisation and sarcasm.

I put it to you that if it was your \$4,000.00 you would require many more particulars than those you have given in your letter.

Imagine this it is your money and put up the case you would require from the borrower, and I would say you would stand a good chance to get it.

COMMISSIONER.

c.c. The Director, Department of District Administration, KONSPORT.

67.16.5V 3



District Office, <u>VANIMO</u>, West Sepik District.

14th November, 1966.

The Assistant District Commissioner, AITAPE.

a

## SPECIAL PATROL AITAPE No. 2 1966-67

Please thank Mr. Kabisch for his patrol report, and I congratulate him on the work he is going.

I fully agree that the District Coordinating Committee should be made aware of the self help programme, and I would point out to you, that it is your jeb to make them aware, but you are cartainly not going to do it by generalisation and sarcasm.

I put it to you that if it was your \$4,000.00 you would require many more particulars than those you have given in your letter.

Imagine this it is your money and put up the case you would require from the borrower, and I would say you would stand a good chance to get it.

e.c. Clancy, > ICT COMMISSIONER.

c.c. The Director, Department of District Administration, <u>KONEDOBU</u>.

Sub District Offices, hitage, Vest Sepik District. D

4th November, 1966.

The District Commissioner. Vanime, SEPT SEPTE DISTRICT.

Gillathan 7

#### SPECIAL PATHOL AIDAFE 2. 1966-67.

(i) Arriang from instructions issued to Hr. Brodie (Atape Fatrol 1/66-67) Hr. GPO Unbiash spart a parted of 12 days on read surveringry duties along the Bast Coast.

(ii) At the moment Copra is being produced only apasmodically along this coast although there is a potential production of some 20 tons per month. The NV dorengama (in the enlary S.S.seemson) is willing to call at SUBM if a minimum of too bag of copre is available. Tractor/trailor transport is available at Sales as a road link between the two villages is important to both.

(155) All work is curried out cloug the alignment of the proposed AITAPS - TAKANG. - ONEAF read link, it is intended that voluntary affort on the part of SUIGN - ULAU - TAKANGL - PAUP - ABDIEND and CHIMAPHILM be channelled into clearing the routs - erocting small bridges and generally making the way pessable in fair weather for invotes/trailer units. All in all this makes any proposed development in the major read Lick consist.

To my mind the District Development Committee abould be made aware of the self help programme of the coustal people. At times work on the read is neglected while men go away to abtain easual amployment to find tax monics. Inferior building meterials are used as funds are not available to buy maradem matting, timber planking, coal tar, deck spikes and the like. Work is restricted because we have not enough area, knives, show the and sharpening instruments. An allocation of funds at this time both local cash payments and certain materials to be used only as a basis of incentive to voluntary effort, is required.

Let us get the road from the Nigia Siver to YAKANUL thence SULEN cleared and in use in this manner.

-

0

8

a la

An allocation of \$4000 for clearing and minor bridge work will assist this voluntary effort.

.. 2 ..

la DORA

work for some time.

I attact his recent report for your information = Contingency claims for Camping Allowance are attached.

J.H. ROACH issioner,

6

Sub-District Office, <u>AITAPE</u>, West Sepik District. October 31st 1966 3

Assistant District Commissioner, Sub-District Office, <u>AITAPE.</u>

### Aitape Patrol (Special) No. 2 of 1966/67

Patrol Conducted By Area Patrolled: Personell Accompanying: Duration of Patrol: Last Patrol to Area:

a

J.Kabisch,Gadet Patrol Officer Suain, Doia, Ulau. One Member, P.P.N.G.C. September 26th1966 to October 7th, 1966 D.D.A., -September 1966. P.H.D., -November 1966.

Construction of Bridges.

Objects of the Patrol:

RAT

0

This patrol visited Suain, Deia, and Ulau villages in the area known as the Aitape Weat Coast Area for the purpose of construct-ion of three bridges over rivers which cut the road constructed between Suain 1 and Beia.

1.

4

31

Patrol Dia	26/9/66 Departed Aitape 1200 hours on board the "Santa Maria".
MONday	Arrived Ali Island 1330 hours and over-nighted due to
Tuesday	27/9/66 Departed Ali Island 0730 hours. Arrived Suain 1 1400hours. Unloaded Patrol gear and perhonell by cance and Marsden Hatting by raft, 1500 hours arrived rest house
Wednesday	28/9/66 Work line reported for duties at 0000 hours. mixing and pouring cement commenced 0900hours with one group, while the other departed to cut logs. 1700 hours cement- ics completed.
Thursday	29/9/66 Construction of bridge commenced at 0815 hours. Lunch 1215 hours to 1330hours. 1700 hrs returned rest house. 30/9/66 0800 hrs work recommenced on construction. Lunch
Friday	Acco has to 1700 has 1600 has bridge completed.
Saturday	1/10/66 0330 hrs departed Suain 1. 1000hrs arrived Deia 1/10/66 0330 hrs departed Suain 1. 1000hrs arrived Deia rest house. 1300 hrs measured spans of pridges and instruct- ions given for callection of timber. 1500hrs returned rest house.
Sunday	2/10/66 Observed. 3/10/66 0830 hrs piles for Suain bridge arrived. Work com-
Monday	mencedon planting posts. Lunch 1200 to 1315 nrs. 1220 nrs work commenced on planting posts over Deia'g river. 1530 hrs returned Suain bridge. Posts planted and secured. 1600 hrs returned Deia where ports had arrived.
Tuesday	departed for Suain bridge.0840 to 1200 hrs two bearers prepared and secured . 1200hrs to 1300 hrs lunch.1300hrs to 1630 hrs pillows prepared and fastened. Retu med to
Wednesday	of bearers. 1000 hrs 1230 hrs - preparation and laying of bearers at Deia'S bridge.1230 hrs to 1315 hrs lunch 1315 hrs to 1590 hrs work on securing bearers 1600 hrs returned to Suain's bridge. Bridge complete with Marsden
Thursday	atting. 6/10/66 0830 hrs patrol departed Deia. Arrived Ulau 1 via the route of the read which the Ulau 1 people are in the process of preparing, at 1145. Departed Ulau 1 1215 hrs. Arrived Yakamul 11 1415 hrs. Over-nighted.
Friday	(Arroyed fatamut 11 11 11 Arroyed Arroyed 10, 100 (11) 11 11 11 11 11 11 11 11 11 11 11 11

Patrol stood Bown

Native Affairs. Co-operation received through-out this project was excellent. The people are willing to work hard to see the completionof this road which will benifit the people of Suain, Deia and Ulau. The present idea behind the real road is thatsufficient quantities of Copra will be able to be assembledat Suain to make a minimum loading specified by the captain of the ESorenga". If this MIFminimum loading is met the "Sorengana" will call at Suain to collect Copra.

3

#### Health

a RAT

> Several minor cuts and sores were treated at Deia, but health at Suain was very good as there is an aid-post well established there.

Roads and Bridges. Of a road which is being builtto link  $U_1au$  11 to Suain 1, for the purpose of carting Coprato Suain 1 for shipping, a section of the road from Deia to Suain 1 has now been completed. It is open to and has been used by the mission tractor.

On my arrival at Suain 1, alarge section of the adult male populationreportel for work. One groupe was sent to cut and pull Kwila logs while the other group under my supervision prepared and poured cement into fourty four gallon drums set in the creek on deep rock and stone foundations. Kwila logs were then attached to iron bolts set inthe cement and marsden matting secured to the logs.

ON completion of this bridge the patrol moved to Deia where two more bridges were to be constructed, one by Suain people and one by Deta people with the help of some Ulau'1 people. So he bridges were set o on wooden stumps driven into the ground. Four stumps were used at the enon of each bridge and these were stabilized by laying a pole across them and fastening them with bridge spikes. Four bearers werm then fastened to the poles with bridge spikes.

The Suain bridge was then covered with marsden matting which had oeen brought from Suain in the mission tractor. The bridge at Deia was completed except for marsden mattingsurfacing which is still being sought at Aitape.

The councillor from Ulau requested that I walk the Deia -Ulau part of the roadto inspect it and advise on types of bridges to be constructed. the road was completely cut, but a large section of it required the stumps of trees to be removed. There are many small bridges tobe built and two or three larger ones. Iwas accompanied on this inspection by the committee wember from Ulau 11.

#### Conclusion

I feel that with the work being carried out and the enthusiantic way it is being done some assistande would help greatly in keeping this feeling alive. I would suggest that help be granted by supplying materials which are needed to build the bridges and construct the road, such as cement , tools and marsden matting.

J.Kabisch. Cadet Patrol Officer NEXNEXE RECEIVENENCE RECEIVENENCE MELICIER RECEIVENENCE The Commissioner of Police Rene Dobu Facua

26/9/66

12 days

ę

RAT

0

1

0

D

0

6630

Somoigira

Sub-District Office Aitaps

31st October

Geod Patrol Conste

fatusch

Aitape Aitape enstconst good

66



TERRITORY OF PAPUA AND NEW GUINEA

# PATROL REPORT

Patrol Conducted by J.Kabiach Gadet Patrol Officer

Area Patrolled Aitape East Coast (Part)

Patrol Accompanied by Europeans ..... Nil ......

Natives. One Member R.P.N.G.C.

Duration-From. 3 / 11 /19 66 to 17 / 11 /19 66

Number of Days. Fifteen

Last Patrol to Area by-District Services. September 66

Medical November / 19 66

Map Reference ...

Objects of Patrol. Maintenance work Tadji Airstrip, Inspect flood damage

ofawarklohr Artape "Fakanni road supervisory work Sulan-Ulau road, Encouragement

Director of Native Affairs, PORT MORESBY.

Forwarded, please.

4 /1 /1067

Reb lancy District Commissioner

67-16-7

lat

1st February, 1967.

16

(8)

7

17

District Commissioner, West Sepik District, VANIMO.

# PATROL REPORT NO. 3-1966/67 - AITAPE:

Receipt of the above report and your 67-1-3 of 5th January 1967, is acknowledged with thanks.

A routine report by Mr. Kabisch of road works, which indicates good progress which, if continued, should benefit all concerned in the area.

> (J. K. McCarthy) DIRECTOR.

67.16.7 TERRITORY OF PAPUA AND NEW GUINEA Department of District Administration, Our Reference. If calling ask for JAN 1967 Mr. District Office. VANIMO, West Sepik District. READQUARTERS KONEDOBU AND NEW 5th January, 1967.

The Director, Department of District Administration,

at

# PATROL REPORT AITAPE No. 3 of 1966/67

Please find attached a report of a patrol to the East Coast Aitape as far as Ulau conducted by Mr. J. Kabisch, Cadet Patrol Officer.

The purpose of this patrol was to inspect work already carried out on the East Coast coad and to supervise and encourage the Ulau and Yakamul to greater efforts. This part of the patrol was obviously well done.

The second object of the patrol was to inspect and assess flood damage done to the Yakamul Primary T School. As you well know the Yakamul have for years refused to join in with the rest of the world although since the Second World War they more or less agreed to tolerate us. In 1966 they decided to join us and to mark the occasion they built a school; a very good one and a magnificent house for the teacher. I was present with a large official parky which included the District Inspector at the official opening, marked by numerous speeches and the blessing of the buildings. Probably in a few years even that dire threat "mi yakamul yu" will have passed into the limbo of the forgotten: see transit cloria.

J. Clancy ISTRICT COMMISSIONER.

ATTAPE. c.c. Assistant District Commissioner,

### TERRITORY OF PAPUA AND NEW GUINEA

67-1-3

∲ . File 67-1-2

Sub District Office, Aitape, West Sepik.

26th November, 1966.

The District Commissioner, West Sepik District, VANIMO.

la

AIGRA

)

# AITAPE PATROL REPORT No. 3/66-67

Mr. J.Kabisch has just returned from another fifteen days spent supervising work along the Suein/Ulau road link.

His report, camping allowance claims and Field  $^{\rm O} fficers$  Journals are included.

Upon his return from the last Vanimo District Advisory Committee meeting Council President Brere Awol spoke of M.N.W. funds being allocatted to assist in roads and bridges development. At the last Council meeting Council voted an amount of \$260 to be allocatted with any M.N.W. funds on the project.

Work is continuing apace on the cutting of the route and construction of bridges.

Assistant Commissioner.



### TERRITORY OF PAPUA AND NEW GUINEA

Our Reference 67-1-2 If calling ask for Mr.

Telean

ula

Department of District Administration. Sub District Office, Aitape, West Sepik District.

Bod Commissioner.

2nd November, 1966.

Mr. J.Kabisch. CPO. Aitape, WEST SEPIK DISTRICT.

# FIELD WORK - AITAPE EAST COAST.

Prepare to move along Aitape East Coast as from 2-11-66.

2. Spend one day on maintenance work TADJI AIRSTRIP - check markers, wind socs and general clearances.

3. At YAKAMUL PRIMARY "T" School inspect flood damage and report thereon.Assist village people in marking out another block of land for the new buildings. Ensure the new block joins the existing Govt. block but is of such an area that no more danger of flooding and erosion will be possible.

5. Spend the rest of the time on Supervisory work SUIEN - ULAU Road. Assist in bridging, alignment and clearing especially from ULAU end. I hope you will be able to encourage YAKAMUL and FAUF people to commence road work. The LEMIER/GEINAPELLI people are about to commence work on their end and you should encourage this as well.

You should spend at least 2 weeks in the area and give me a report on progress as soon as you return?

Assistant

C.c. DISCOM, VANIMO.

Sub-District Coffice, <u>AITAPE</u>, West Sepik District. November 21st 1966. it

Assistant District Commissioner, Sub-District Office, <u>AITAPE</u>.

## Aitape Patrol (special) No. 3 of 1966/67

Patrol Conducted By;

ula

.

0

Area Patrolled;

Personell Accompanying;

Duration of Patrol

Last Patrol to Area

Objects of the Patrol;

J.Kabisch, Cadet Patrol Officer. Aitape to Ulau. One Member R.P.N.9.C. September 26th,1966 to October 7th, 1966 D.D.A., = September 1966. P.E.D., - November 1965.

Maintenance Work TA ji Airstrip. Inspect flood damage Yakamul Primary "E2 school. Superervisory work Stain-Dlau road. Encouragement work on Aitape - Yakamul road.

# . Introduction.

ula

The main Purpose of this patrol was to assist the people of Ulau in completing the construction of their part of the Suain - Ulau road. In the course of the patrol encouragement was given to the people of Lemieng, Yakamul and Faup for work to commence on the cutting of a road, which has been surveyed, between each of their villiages.

5

It Yakamul flood damage was inspected and a new block marked out which joins the present Government block.

One day was spent on maintenance at Tadji Air-strip. Patrol Diary.

See Field Officers Journal paragraphie Numbers 1 to 16 NativeAffairs.

In general the people appear eager to have a road along the East coast. This road they realise would Provide Means of transport for their copra and coffee which presently cannot be transported during the wet season due to rough seas. For this reason they are willing to apply themselves to the work on the road.

Although the Ulan people realise this they are not so eager to devote much time on this work and as a result very little work had been done on the read during my absence.

Roads and Bridges. On my arrival at Ulau an inspection of work was done. It was obvious little effort had been made on the part of the Ulau people to work on the road. As a result little time was spent on the construction of bridges. Four days were needed to complete the cutting of the road and the removing of tree stumps.

One day was spent by half the work line on cutting Kwila logs for bridges, when cutting of the road was completed. Enough logs for three bridges were cut and it is hoped that with the logs being on the bridge site the people will at least assemble these bridges.

While half the line were cutting logs the other half were squaring off the tops of the river banks at the position where the bridges are to be constructed. On co upletion of this, work was commenced on draining small sago swamps which cut the road at numerous intervals. Large drains were cut on the uppermast side of the road and others approximately in the middle of the swamp. These middle drains will be later covered with galvanised culveting.

On my return to Yakamul, I found that the people had already started clearing the road and it seems that they will work quite strongly until they have completed their section of the road. Unfortunately I was unable to work with the Yakamuls for when

Unfortunately I was unable to work with the Yakamula for when I arrived the majority of the people were preparing to go to Aitape to see their children compete in the Aitape School Sports. The remainder of the people began cutting and clearing the new school ground. Schools.

A portion of the newly acquired Yakamul Primary "T" School land was recently washed away when the Aritch River near the school changed course during a storm.

An area of land approximately two hundred feet bythree hundred feet was marked out and cleared. This land was given by the owner Amoi Amoi It is situated immediately behind and adjoining the present Government land. Airstrips.

At the begining of the patroà ane day was spent on maintenance work at Tadji Airstrip. All markers were resoved and the gr ass cut in their immediate vicinity. Several markers were replaced with new ones . Most markers were intact, but many are in need of another coat of paint which should be done in the near future. Wind soc areas were cut and cleared, and a new coat of paints should be applied to the stone rings surrounding these socs. <u>Conclusion</u>.

IN my last report I stated that it would be in the best interests of this project to supply equiptment meddedto build roads and bridges. To broaden this statment I would suggest that as there has been approximately sixty workers from each of the three villiages I have worked with, that for the remaining villiages twenty shovells twenty picks two crowbars and several sarrifs be issued. Of those tools suppled a small amount could be held in each villiage to maintain the road once it is completed. The remainder of the tools would be returned to the fitage store and held for when they were required in another areas.

Although the bridges which have already been constructedare sound, I feel a new type of bridge would serve the purpose better. The original

1

bridges were built in or on the ground and are there-for subject to rot and borers quickly. The new type of bridge, if money or materials were made av-ailable, would not be subjectss quickly to these conditions and would there-for last longer, and maintenance would be kept lower. Unfortunately at the moment I do not know the number c° bridges which are still required on the new sections of road, but approximately the same ammount of material will be required for an each bridge. Balow is listed the materials required for each bridge.

Below is listed the materials required for each bridge.

Four cement blocks 24"x12"x6". Two R.S.J. steel girders Sawn timber 6"x3" bearers 8"x3" decking 8"x1" runners 6"x4" guide posts Anti-rust paint for Girders Coal tar for decking

For the immediate future enough materials for the construction of four bridges will be needed.

Valuse J,Kabisch. Cadet Patrol Officer.

7

2.

lalati

RATION

8

0



TERRITORY OF PAPUA AND NEW GUINEA

# PATROL REPORT

District of
Patrol Conducted by. J. LARISCH CARDY PATHOL OFFICER
Area Patrolled ATTAPS SENT COAST 100 INLAND
Patrol Accompanied by Europeans
Natives
Duration-From 31./1/19.67.to.4/3./19.67. (Broken)
Number of Days
Did Medical Assistant Accompany?
Last Patrol to Area by-District Services
Medical Mentant /19.66
Map Reference.
Objects of Patrol. CERSES ROTTINE ADDITIONATION ROAD PORE PERLISINART
INTESTIGATION FOR SCHOOL
Director of Native Affairs,

PORT MORESBY.

Forwarded, please.

/ / 19	District Commissioner
Amount Paid for War Damage Compensation	£
Amount Paid from D.N.E. Trust Fund	£
Amount paid from P.E.D.P. Trust Fund	

Sub District Office. est Sepik District.

17th January '67

Hr. J. Kabisch, Cadst Patrol Officer .. AITAPE.

1-4-6

# SISSANO STATION INSTRUCTIONS

1. Please prepare to go to Sissame Patrol Past and take over the station which is unsamed at the moment. In the absence of Mr. Heuston who, is still at Vanimo there will be no formal Hand over - however Mr. Heuston accuros me that he propared a number of documents and general instructions before he left.

2. I want you to patrol the whole of the Sissano administration even spending at least one day in each village; complete the annual cenous while in the field.

3. During the patrol I want you to urge local people to keep on with their road work. Slowly they need to open the link through to Manningi - assure them that the Siante people will commence work on their section as soon as the S.S. season returns and the PMD road team can ecomence repairs on the Pes/Manningi section. Mayress upon them the advantage of the fond economically, educationally and all other ways. Then you are at Sume prepare all materials to complete the Sume Council well. Discuss with Mr. Goodwin ( council projects adviser), the team may be able to be in the willinge while you are there- if so atay and gain experience in well construction.

5

Carry out other routine administration work - court cases should be sent to Aitaps.

Encourage gold mining activities in the Karundu/mumuru area; they have little else. Thereis on file a number of letters from the Mining Assistant on gold mining methods in the area.

7. Nake a report on the possivility of an administration 'I' school in the Drome/Sume/Ramo area of Salvali area. The Sest const inlandpeople have little opportunity for education and there is a definate used for a school in the inland. Should our road eventuate the erection of such a school would be made easier Tou should discuse this with the people, only informally, not building up any hopes but have a look around for a site. 8. 8.

While at Sissano carry out general station duties- maintain control and disipline over the police detachment. I have given you instruction in the D.D.A. code - Use it if you consider necessary; initally to Aitape or if the circumstances warrant it direct to D.G. Vanimo. Make yourself conversant with border matters - intelligience reporting and treat all information you gain from people like Charles Amsor gand others in a confidential manner.

You may discuss any other matter with me before you go. 9.

J.H. ROACH. Assistant DistFict Commissioner.

Al

Sub-District Office Aitape, West Sepik Dist. 16ht May 1967.

# Sisseno Patrol Report No. 3 1966/67.

Patrol Conducted By:

Area Patrolled:

Aitaps Inland Census Disision.

Personell Accompanying:

Duration of Patrol:

Last Patrol to Area:

Objects of Patrol:

One Member R.P.&N.G.C.

Aitape West Coast Census Division and

J.Kabisch, Cadet Patrol Officer.

D.D.A. December 1966. P.H.D. January 1966.

1. Census 2. Routine Administration. 3. Road Work 4. Preliminary Investigation for School.

Map Reference:

1

Lands Fourmil Series.

31st. January to4th March. (broken)

Introduction. This patrol covered all villiages within the Sissano Administrative area. There are mineteen separate villiages with a population in excess ofseven housand people.

Travel during the patrol was accomplished by walking, boat and motor bike.

The main aim of the patrol was to complete the annual census. The villiage people were encouraged to continue their work on the roads and gold mining was encouraged in the areas where an interest was shown.

### Diary.

Tuesday, 31st January 1967.

1100 departed Sissano for Aroporo per motor boat, arriving at 1200 1300 departed for Ramu and arrived at 1400. Talked with villiage councillor till1500 and then departed for Sumo. Arrived Sumo 1700. Wednesday, 1st February 1967.

Accompanied councillor to site of road works and talked with sen re this work.

Thursday, 2nd February 1967.

Awaiting arrival of Mr Goodwin with whom I had made previous arrangements re Council well and tanks. (See Patrol Instructions). Friday, 3d February 1967,

Reavy rain till early afternoon. Worke on population register for Warapu villinge consued earlier by Mr. Hueston.

Saturday 4th February 1967. Visited Bubrio hamlet for inspection. Several houses to be rebuilt due to poor condition.

Sunday, 5th February 1967. Observed.

Monday 6th February 1967.

Consused and inspected villiage. Talked with people re new villiage site and proposed school in the area.

Tuesday 7th February 1967

0900 departed Sumo for Mafoka and arrived 0935. Census taken, Villiage inspected and new site for villiage discussed with people. Large gardens of European trpe vegtables planted along cleared sides of road.

Wednesday och February 1962.

0900 departed Mafoka Ar ived Mori 0930. Census conducted and villinge inspected. Talked with people re tax and education. Established that all able bodied men, women, and children of Mumuru were at a place called Onei on the Wanimo coast. All sick and ailing are at Savamui to be censused. Therefore patrol will not visit Mumoru.

Thursday 9th February 1967. Departed Mori 0930 and arrived Savamui/Nebike at 1230. Cennused both Savamui/Nebike and Mumuru, and inspected Savamui/Nebike villiage. Friday 10th Februrary 1967.

Departed Savamui/ Nebike 0800 and arrived Mafoka 1200. Unable to proceed due to Flooded Rhinebroon River.

Saturday 11th February 1967. 1200 departed Mafoka when Rhinebroom had gone down, Arrived Amsuku 1330 in drizzle

Sunday 12th February 1967. Censused and inspecteu villiage. Talked with local gold-miner who is shortly going to instruct people from mori and Mafoka in the finer arts of gold mining. Talked with councillor and men re work on Road and new villinge.

Monday 13th February 1967. Departed Amsuku 0830. Arrived Kaiye 1130. Census taken and villiage inspected.

Taesday 14th February 1967. Departed Kaiye 0800 Arrived Kurundu0845. Census taken and villiage inspected. Majority of villiage under reconstruction/ Wold samples 300D.

Wednewday 15th Yebruary 1967. Departed Kurundu0830 for Barrira/Drome. Arrived 1430 in heavy rain. Thursday 16th February 1967.

Census conducted in merning. Talks with various people about rice, copra, cattle, coffee, gold and road works. Villiage inspedted.

Friday 17th February 1967. Depasted Drome/barira for Walwali at 1000 after rain ceased. Arrived Walwali 1100. Talks re road, census taken, and villiage inspected. 1600 departed for Goinere arriving at 1630. Jaturday 18th February 1967. Census takon, villinge inspected. Talked with gold miners and and shown samples of their finds. Encouraged their good work on road construction. Sunday 19th February 1967. Observed. Nonday 20th February 1967. 0930 departed Geinereafter rain ceased. Arrived Nengian1045. Consus taken, villinge inspected Talked re roads and cocanuts, many of which have been planted near the villinge. Tuesday 21st February 1967. 0800 Depatted Nengian for Po. Arrived Po 1030. Census conducted and villiage inspected. Coffee gardens seen. Wednesday 22nd February 1967. Departed Ve after rain had ceased. Arrived Arop via walking track and cance trip.at 1300. Arop 1 censused and villinge in-Thursday 23d Fobreary 1967. Consused Arop 11 and inspected villiage by 1200. Visited arop mission school new under construction. spected by 1830. Friday 24th February 1967. Departed Arop for Malol by paddle canoe. Arrived Malol 1230 Consus begun during maining afternoon. Saturday25th February 1967. Census continued during morning. Departed Malol for Sissano 1200and arrived Sissano 1600. Sunday 26th Februar, 1957. Observed at Sissano. Menda; 7th Tebruary 1967. At Sissano Tuenday Sth February 1967. Departed for Ramo to conduct sensus and returned in the afternoon Wednesday 2st March 1967. Peparted for Serra with Constable Evara per motor bike. Consus taken, villiage inspected. Returned to Sissano 1500 Thursday 2nd March 1967. At Sissano. Friday 3d March 1967. Began census of Sissanc villiage in the late morning. Saturday 4th March 1967. Morning consus continued and villinge inspected. Patrol Completed.

### Reception of Patrol

This patrol was well received inall villages which it visited. The inland willinges, where contact is not as great as it is on the coast. Were very happy to have the patrol overnight.

### Villinges

# Standard and Type of Housing.

Housing in most villinges was quite good, But one or two people in most villinges let the appearance of the rest of the villinge down. The Bousses are constructed on piles with limbos fleers and pungal walls throughbor the area. Nost councillars sees to be pressing the people to maintain a good atandard of housing without being told by a patrol first.

# Advantages or Diandwantages of Villinge Sites.

Sumo villiage is still being extended away from the encounng Ehinebroom River as is Rafoka. The villiages of Savauui and Hebike which Marlier had combined have now shifted their villiage to answ site, which is that of the old Hori site. Amauku Villiage has moved a short distance downstream from their old size

-3-

stream from their old site, so that they are now on the new road which they are constructing.

### Water Supply

112

Water supply in this area is gradually improving with the construction of wells and water tanks in many of the constal and near coastal wil linges.

# Cleanliness, hygene, and Sanitation.

The worst offenders in this sphere are the villiages of Arop and Sissano although an improvement can be seen. The other villiages in this area make a good attempt to keep their places clean.

### Villiage Officials.

The villiage officials throught this area are councillors of the Siau Local Government Council. The attitude of the councillorsthat they are dictators is seen still in most parts of the area, but not as prevelanty as it has been. No complaints about councillors were brought to my attention during this partol.

# Outline of Political Situation.

The West Coast Inland area of the Sissano Administrative area have now been under council influence for nearly two years. The people are still vague about the size and opperation of the council, but are learning shear.

A roster system of sending people from various villiages to Aitape to earn money to pay their taxes, introduced previously is still working well. People throught the area are having little dificulty in meeting their tax commitments.

As was the case during the last patrol to thes area, the councillor from Amsuku is having difficultyin ampally covering his ward, which consists of Mofoka , Assuku, Kekawanak Karundu, Kaiyo. Kaluu is now administered from Lund Sub District . After discussions with the people of Mafoka, the councillor of Amsuku and the A.D.C. Mr. Konch it is recrosseded that the old Amsuku ward be now made to consist of Amsuku, Karundu, and Kaiyo. The villinge of Mafoka to be included in the ward of the Nori councillor.

There is no co-operation or co-ordination between the people of Sissano and warapu. The councillors of the two places are continually at one anothery threat vin the O.I.G. of the patrol post. During my stay at the patrol post the lack of co-operation was obvious when building of a teachers house was in progress. On rare occations only was it possible to get men from both villinges working at the same time on the project.

#### Agriculture.

As the patrol was conducted during the wet season no copra was being produced, and it appears that very little is produced even in the dry. Perhaps with direct and reliable communications with Aitepe all par round this situation could change. As with copia, very little coffee is being produced. Many coffee gardens seen by this patrol were wnews over grown with grass. Instructions were left for these gardens to be cut.

#### Live Stock.

The cattle project at Drome has the backing of the people and they are very keen to see it prosper.

At Malol there is a mission backed cattle project involving the wholeMalol villings.

### Conmerce and Industry.

Trade Stores.

There are coveral trade stores within the Sissano and Earapu villinges. These are independent or group activities.

Transports

-4-

### Transport.

There are two native owned and opperated motor cances, one at Simsano and one at wrapu. These cances are vatilable for charter work and are on occations hired by the government.

There are powered dingies owned by the missions at Malol and Sissano, which operate in the canal between Malol and Sissano.

### Fishing.

This activity still provides only a small cash income through sales to both mission and government personell.

Mining.

Gold mining is undertaken in a small way at Amsuku, Karundu, Kaiye, Drome, and Walwali, Small samples were seen in these villinges. A person from Amsuku stated that he would go to Mori and Mafeka to teach the people there how to pan for gold.

### Complainte.

There were several complaints settled out of court by mutual agreement.

#### Courts

Mil courts heard. One sent to Aitape for hearing.

### Rest Houses.

There are rest houses and police quarters in all villages bar Walwali. The rest house at Goinere serves for Walwali. Some rest houses are becoming old, but the councillors of these fillinges assure me they will be replaced before they become dangerous.

### Carriers.

No difficulties occured in obtaining carriers or the hiring of cances. Standard rates were paid throughder

#### Health.

C

Health was good throughter It seems that the people are making good use of the numerous aid posts in the area. These aid posts are situated at Serra, Sumoë Ramo, Barira, Goinere, Arop, Maloland Warapu.

Leprosy is provelant in all villiages.

### Education and Missions.

There are mission schools at Sissano, Warapu and Malol. There is at Sissano an administration Primary "T" school.

The mission carries out infant welfare work at Sissano, Warapu, Serra, Arop, Po and Ramo.

Catechist classes are fun by the mission in all villiage /t var-

At Drome there is apriest wh: caters for the mesds of the majority of the inland villiages. Sissano is staffed by a priest and five nums. Halol is staffed by a priest and two lay workers who teach at the school.

### Roads and Bridges.

At the present time there is being constructed a vehicular road from she Arc oro landing to Aitape. This road is in various stages of construction. To most progressive part is that between Aroporo and Ramo which is being constructed by the Warnpu people. A full report of road development and construction and construction was submitted by me in December last year and covers this topgic in detail.

Partol tracks had been cut for this patrol and were in quite good condition considering the time of the year.

-6-

### Airfields.

The mission maintains"air strips at Drome and a suitable strip for Cessnas is at Sistano

#### Consus.

A census revision was conducted in all villiages. Villiage populationregisters are attached for all villiages.

# Education. (continued)

While on patrol I sought the opinion of people of the area around Drome, Sumo, Ramo as to the establishment of an administration school. The p People are eager to have a school in their area. The people of Ramo, in my absence marked out a very large area of land on which they wish the school to be built. I have seen the site they have marked out and it appears quite adequate for any school area. The area is free from marshy ground and is on the line of the proposed road to ditage from Sizan no.

The other to whom I spoke would like to see a school in the close vicinity of their villinge, but the school would not be as central as if it were placed at Ramo. The other villinges could not supplysuch a good site.

Valust J.Kabisch.

Cadet Patrol Officer.

# VILLAGE POPULATION REGISTER

# (Folio No. 1.)

Birth Rate -

Hest Cost

......per 100

Year 67 Month Felandaday

-			DEATHS										100		N	(IGR/	RATIONS					
100			Und	er	1.	5	T	6-10	1	11-	-15	T	16.4	5	46	and	BIR	THS	E	N	01	Л
	VILLAGE	Day of Month	Unde 1 Ye		Yes	ars		Years			ars		Yea			rer				F	M	F
			М	F	M	F	N	4 1	F	M	F	)	1	F	М	F		-	M	1	A TRACTOR	
		21					1													3		p
31	Po	- mart	-	-	-	-	-		-		-	1						17				4
32	Arop 11	ight		-			-	-		1		-		0			17	13	100	1	R.	4
33	Arap 1	100		-		A	-					-			4	8			2	1		
34	pterbages.	113					-	-	3.1	•	1.0					1	1		1	1		4
35	Runth Frite	184	-		-	-	-	-		1							2	1	N.C.	1	3	4
36	- Patrice & frid	113				1	-			100			8					1	12	1 17	1	2
37	Sera ( )	3-4/2	-					1	1				1	2.1				1 1		1	-	12
38	Manation	1 2 4 10 2 5			1		-	1									1 t					- La
39	Manya	5-61-			-	1	2		-		-	1	5				1.3	1.6	1.20	0.00		12.4
40	Marsser		-	-	- 1	1	-	-			1						4	1		2	-	1
41	New Star	23515	-	-	-		+				1		2			1	1.8	1		16		
42	Autor	- seefin			-		1	-				1					4	17		1	1	3
43	Tanyapar	34/10					3	-								1	1.2	1 3			1	4
	Martin	24/15			5		T								3			4			-	
45	any	manuta					1	1		6		1		7	15	177	1116	E	17	131	12	
		TOTALS	1		17		2	11	1	14	1_	AL.	14		10	10	13.16	12	CTIT	DENT		1000
1		1.6	A	BSEI	NT		RKE			-	In	A	BSE		rice	-	1	Out	side t	he Di	strict	
	AMILLOR	Day of Month	Inside	: Dis	trict		Out Dist	rict		Go			1	N		n	Go	vernn	ient	1	Missio	n
	VILLAGE	Day or Month	Child	ILA	duit			Ad	ult			Adu				Adule		ild /		Chi	Missio Id A F M	dult
			MIE		IF		IF		F	MI	F	MI	FI	MI	FN	AIF	MI	FA	( IF	MI	FIN	1 F
		1 28	11	1	1.		1	1	1	13				7	3	4 1	1					1
31	Pa	274		-	11	-	1	21	5	-5	-	2	-	1		6	-		20			
32	Arob 11	3302	13	14 6	39	1	12	21	12	-1	-	-	-	6		2 13	1		2			30
33	Arab		13	11/2		1 -	17	37		1	-	2		1		13 6	3		5			71
34	Hercher	13	04	21 20	54.12	1-2	13	4.	- 6	1		-	-	2		T	-		10	127		
35	Rubely Search	1 112			4 2	-	-	n	-		-	1	-	-	3	1				100		
36	Barriel "	11-	14			-	-		-	1	1	-1		6	7							
37	Serry 1	) anto	13	40	311	-	-	20		11	-	1	-	6	-	2	1					2
38	Menor Von 1513000	1 4/1		2 1	6 1	-	-	4	1 3	1		1		1		2	1	1.1				
39	Revenuel "	1 - 41+	1	1 4	4 3	1	1	10											1			1
40	Awards I	1 -2155	-4	40	27	1 2	10	17	4				1		1	23	2		2			3
41	Numeros t	2 Just	1	5	1	14	19	24		-	-			1		2			7	1		10
42	Hazzar (Molo)	1 - alter	4	14 1 1	727	4	10	33	1.0	1						1			6			-
- 43	Tourphal	1	17	41		-		30		17	12	1			1				2	1	-	
244	A stin 1	2 with		2	6	1	1	13	1	9-1												1
45	(many rich	21		_	_	alie	1 a	dazi		1 -	1	7				31	1		27			14/1
		TOTALS	119	481	SA B	\$19	125	Ask	44	17			_	40			61	1 1	21	4		
	1	1	PC	OPUL	ATI	ON	IN	VILL	AG	E AT	r TI	ME	OF		TOT	FALS, SENT	inc.	100	40		trage size	A.
						-	C	ENSI			16.4	e 14	6 8					- 6	TOTAL		50	H
	VILLAGE	Day of Month	Und 1 Ye	er	1-5 Yenn		6-10 Year		11-1 Yea	2	Yeal	2 17	OVE	-	Chil	1000	Adult		22		Aver	44 44
			1 Ye	F	MI	FI	MI	F ?	MI	F		FI		F		FN	1   F			- 14	<	
	1	7.25		5	-	. I	1		d	d.	oil	24	4		Ph.	313	63	+	121	7		
31	Fa	1 20	-	2	1	11	4	2	-1	17	46	21	20	Se.		22 11			FO4			
32		3.200	6	4	3	4	49	<u></u>	2			2	23	37		1411	3813	-	44			
33	Acols	-	17	12	48	27		40	27	1.20	14	24	24	70	230	2535			2.95			
3.1		1 1/3	32	10	80		21	84	11	011	1	210	-	0	95	2.41 2	20	4	14			
35		1 137	27	- 1	13	13	19	4	-	12	100	10		11	22	21	242	4	2	1		
36		1 123	4		-	4	3	11	7	-7	1000		10	7	42	20	14	9	12			
37	Service (	1	7	7	14	15	21	20	17	100	10		1	201	77	7-53	24	4	3.70	3		
38	Mo dout - 1-5%	10000	6	- 61	50	C.S.all	12	10	7	1	112	34	1	16	40	450	100	2	20			
- 3!	Provent -	1	6	7	10	20	13	14	12	10	20	44	15	10	49	67 7	72 6	3	22	7		
- 4	Amatil "	1 - 4/2	12	6	164	-	2	100	24	10	100			1.7	low	7777	200	1	-21	2		
4	Norman ( -	1 mile	10	0	63	-	27	-	-	4	200	61		1	24	7.0 3	31 5	2	2.8			
4		1) and for	2	6	154	15	15	181	14	10	20	34	1.3		47	73.0	356	6	30			
4	Tamphal	J. Ale	4	1	30	17	14	45	15	12		and a	0	17		220	140	3				
4	4 Author / "	1 - alter	-	-74	14		10			200	34	핅	R	1	46	401	250-11	2	174			
4 4	5 Margares (	1 - 12	10		10	16	14	- 64	14	6	21	1981	0	6		10	100	51				
	2	TOTALS	. 8	201	3	3Ng	and -			20	1-1	B	N						50			

# VILLAGE POPULATION REGISTER

# West Coast Inland

# (Folio No. 1.)

Mile

MIGRA

Birth Rate ------

	Year	Month	5eb	r.c	10	r.c	· /					Nat	tura	l In	crea	ise			0			12 × 1000	_
1						-	-		DE	AT	THS							18 m		1	NS		
	VILLAGE	Day of Month	Una	ler	T	1.5		6	-10	T		-15	1	16-45		46 :	and	BIR	THS	1	N	01	JT
	VILLAGE	Day of Month	M	ear F		Year	F	M	ears F	-	Ye M	ars F		Yean	F	M	F			M	F	M	F
31	Kana	13n		1	1	1				1					1			-	1		2		6
32	Karye	1212			1	1			1	1				2	i	1		2	2		11	3	2
33	Anschu Mataka	TIL		-	1	1	1		1							1	1	2	1	1	1		100
34		QTL.				2	1				5			2		1		I	2	-	100	1	an
35	Savuni	qil			T									1			1	27	1	1	2	2	
36	Sumo	176				1	2				1			1			3	7	3	-	10	16	14
37	Bariya	1110					1					2		1	_			1	4	1	2	-	0
38	Drome	1/10		0.3						-		-		1	-	-		-	2		-		2
39	Mumuro	grl					1		-		+	1	1	4	2	3	-	3	-		-	10	2
	Nebike	g+L				1		1.68		-	2	-	-	1	21	1			-	-	2	3	32
	Nengian	2016			-	_		_		-		-	-	-	-	-		1	32	++	6	-	43
42	Haushli	17+2		-	-	-		-	-	-		-	+	1		2		2		-	3		7
43	Goiniri	1 gal		-	+	1	1		-	-		-	-	-	-	20		62	65	-	2	-	2
44	Kavando	140	-		-	F	-		-	4	1	-	1	+	3	24	3	7			-	3	3
45	Ramu	1 42			+	-		-	+	-		-	10	1	-	4	-0				1	1 -	1
		TOTALS				7	6		4	1	5		11	6	9	17	8	36	36		115	28	44
			1			W			3	1			AŁ	BSEN	IT_			122		STU		S	-
			Insid	e D	istric		O	utsid istric	le	-		Ins	side	the l	Distr	esior	-	0.	Oun	ide t	he Di		-
	VILLAGE	Day of Month	Chil			_	Child			-		erne		. 0	hile	1 A	dult		ld A	dult	Chi	Id I A	
			MI				MIF			F	MI	FN	11	FN		M	1F		FN	IF		FN	111
	4	13th			10	1			5	1	1	1		1		1							
31	Kauje	1276					-	111	4	4	-+	-			3 4	2							
32	PITTAZSIRI	12.00	+++	-	1	1	-	13	2		-	-			1		1		and the				
33	Maloka	1070	+++	-	T	-	-	1	35						11	2				1	1		
34	Movi	312	++	1	+	+			1						1		3	11				-	
36	Saverni	112		-			1				1		1		2		12		_	-			
37	Dump X	7610			1	1			1					1	11	12	2			-	-	-	
38	Barve X	1610							3620					-	70	2 2	3 1		-	-	-	-	4
39	Mumum	900	3	4	5	5	3.	32	6	7	_	_	-	1	2	-	-	-		-		-	
	Nebike	que	1		3	1		_	2			24	-		2		-	-	-	-		-	-
41	Nengian y	200	2	2	4	6	-		F	1		-	-	-	4	5		-	-	-	-		-
42	Halizal. X			_	1	-	-	-	3	_	-	-		- 4	21	31	-	-			-		
.43	Goinia X	1400	B	_	4	-	-	-	-	-	-	-	-		3	2	-	2	-	1	-	1.00	10
144	Kaxandu X	TUTU -		2	1	4	4	-	0	-	-	-			2		-	E	-	2	-	-	
45	Rame	20"	3		0		4	71		1	3				- 1			-			-		
		TOTALS	12	15	38	2	111	16	31	16	5	2	1	5	54	77	12	2		3			1
	1	1	P	OPU	LAT	101	N IN	VI	LLA	GE	AT	TIM	AE (				ALS, ENTE	inc.				, es	
																		ES		TOTAL		trage sire	É.
	VILLAGE	Day of Month	Und	ler	1.	5	6	10 ars	11 V.	ears		16-45 Years	40	5 an		Child	A	dult	-	LO1		cra	2
		1	1 Ye M I	F	M	ars   F	M	I F	M	11	FN		FN	11	FN	111	2 M	IF	1	20		Ave	8
	1	13 TV 12TV 2T	1						1							1		26		70	3		
31	Kaupe	13	-	1	2	5	57	1	Ê	2 -	2	111	3	1	212					11			
32	Ansak.	1270	22	2	9	9	45	742	1	22	23	0Z	6	4	28	24		32		74			
33	Malako	310	2	1	4		12	4	-	4	312	311		*	1		23	119		7			
34	Mori	TT	6	2	2	2	19	13	7		212	21		31	5	31	2 10	110			9		
35	Savum	17	4	1	1	2	111	20	E	1	62	02	A .	0	00	GR	50.	19	-	17	2		
20	Dumo		7	n C	10	19	H16251	R	1	٣	Sec.	ala	0	7	01-	55	ani	101		12	A		
37	Baruta	121	1	3	0	12.5	5-	-	1	1	22	2 .	2	4 4	51	7 1	5/2/	172	U	e	8		
_38	Prome	15	3	6	13	0	5 4	10	2	1	2	5 1	B I	BC	21	31	644	20		10	8		
39	Mumuru	1000	13	-	4	10	4	2	1	-	-	2	a c	1		61	514	36		3	5		
	Nebike	q.	1	2	12	19	32	1		1	21	81	5	41	1	51	82	127	1	30	1		
41	Nenqion	201-	1	32	38	1	5 1	12	1	1	2	0	8	21	1 3	02	22	7 22	2	9	1		
42	platurde		- <u>6</u> -	5	14	17	in	112	10	> -	10	22	21	2 3	14	23	64	740		16			
43	Gaunia		6	10	TA	10		1	S I		63	12	ő	33	5 3	82	22	141 123 123 123 127 122 127 122 127 122 127 122 127 122 127 122 127 122 127 122 127	1	11.	3		
_44	Karandu	26	57	54	32	IC	210	11	20	1	77	57	11	52	3 0	47	OIL	740	2	36	8		
- 99	IRamu	TOTALS	1ac	1	I.	h	h	1 m	17	ale	al	21/2	21-	10-	-b	ne	6kg	8451	1				
		TOTALS	106	50	12	DI	200	101	100	1K	570	6164	11	411	P	11ph	the	- HOI	1	74	0		

# VILLAGE POPULATION REGISTER

# (Folio No. 1.)

A

la

												-		D										per	100
	17																								100
	Year	Month	¢.6.	1.0.	ary	·						Na	tui	al l	Incr	ease		-							100
1				DEATHS       Under     1.5     6-10     11-15     16-45     46 and     BIRTHS											-	1	1	RATIONS							
	VILLAGE	Day of Month	Un 1 Y	der		1-5 Year	rs	Years			Ye	ars		Years		over			BIR	IRTHS		IN		01	
			М	F	1	M	F	M	F	1	M	F	1	M	F	N	1	F		-	N	1	F	M	F
31	(1, on (Male)) Alpukon (")	24	-			1	1						-	1		-	-		7	58	-	-	13		3
32	Alpukon (")	24			-	1	1		-	+		1	+	1	-	-	4	-	- (	0	1	+	3		-
33 34		7	1							1		- 783	. 1												-
35			-			-	_		-	+			+	-		-	-		-		-		-	1	
36 37			-	-	+	-					22		t				1		-						
38													+	-		-			-	-	-	-		-und	
39 40			-	-	-	-		-	-	+	-	-		-	1	1	+								1
41	A STATE OF THE OWNER			13									1		-				-		-	-	-		
42			-	-	-	-	-	-	-	-			-		-	-	-	-							
43											-		1					-							
45				-		-		-	-	+	-		+	-		1	1		-	1	1	1	-	-	10
2		TOTALS	1	4.750		1	Z	(ED)		+		-		Z	INT	1	-	-	1	115	STI	D	4 ENT	-	4
					Distri	1	0	utsid	de			In	sid	e the	Di	strict			-		tside	the	Dis	trict	-
	VILLAGE	Day of Month	Chi M I		Adu M I		Chile M J		Adul M	TR	Gov Chil M J	dL	Ad	ult F	Ch M I	Miss ild F	Ad	ult   F	Chi M I		Adul M 1	E F	Chile M 1	1 A	
31	Uran (Mald) Alpukon (")	1200			1	1						1								1	1				
32	Abukon ( ")	1241	4	3	46	3	2	12	54	4			1		2		2			-	2	-	1	-	-
33	mp and ( )				-	-	-	+	-	-	-						1	-		-				-	
34							-															_		-	
36					-	-		-	-	-	-	-	-		-						-	-	-		
37						-																			
39							-	-		1	-	-	-		-	-	20	-			-	-	-	+	
32 33 34 35 36 37 38 39 40 41 42 43				-	-	-	+	+	+	-			1				5								-
41 42						_		-			_	_	-				-	-	-			-	-	-	
	0			-	-	-	-	+	-	-		-		1000			1							-	
44												-						-	-		1	_		_	-
		TOTALS	4	3	10	3	2	1	29	4			1		2		2				19		1		
			P	OPU	JLA'	ΓIΟ	NIN	VI VI	ILLA ISUS	GE	AT	TI	ME	OF		TC	TA	LS, NTE	inc. ES		83			size	Ann
	VILLAGE	Day of Month	Un	der	1 1	5	6	-10 ears	11	-15		64! ear	5	46 a	nd	Ch	ild	A	fult		GRAND			Average size	Lat.
				enr I F	Ye M	F			M		FN		F	MI	F	M	F	M		1		-	-	Av	5
31	Uran (Mald	24		K	5 11	1	113			1			35	7	9		40	4	144	-	15	9	-		
32	Uran (Mald) Arpukon	2410	7	8	28	2	12	124	42	31	154	53	56	11	15	80	12	19	378	-	22	6	-		
33			-	-	-	+	-		-	1			1										-		1
35							-	-	-	-		-				-	-	-		-			-	-	
31 32 33 34 35 36 37 38 39 40 41 42 43 44 45		-	-	-	-	-	-				+		1						1					_	
38		1.1.4				-		-	-	1	-	-	-				-	-	-	-			+		-
39			-	-	-	-	-	-	-	+		-						-		-				-	
40									1	1					-				-			-	-		
42			-		-	-	-	-	1	+	-			-		-	-	-	-	-		-	-		
13		-	-		1				-			-		-					-				-		
					1	11				1								1		-	-		-		

vt. Print .-- 12923/0.64.



TERRITORY OF PAPUA AND NEW GUINEA

PATROL REPORT

0

F

District of	
atrol Conducted by.	odie, Patrol Officer.
Area Parrolled Aitape Inland/	/Local and Islands Census Divisions.
Patrol Accompanied by Europeans	
atrol Accompanied by Europeans	Three members R.P.N.G.O.
Duration—From. 26 / 5/19.67.to	0
	Days
Did Medical Assistant Accompany	7
Last Patrol to Area by—District Ser	
Map Reference. Patrol Map a	ttached.
Director of Native Affairs, PORT MORESBY.	n Roll revision, Council and Election education Routine Administration:
	Forwarded, please.
/ /19	District Commissioner
Amount Paid for War Damage Co	
Amount Paid from D.N.E. Trust F	
Amount paid from P.E.D.P. Trust I	Fund





Department of District Administration,

District Office.

VANIMO, West Sepik District. 1st November, 1967.

TERRITORY OF PAPUA AND NEW GUINEA

la

0

A CONTRACTOR

The Director, Department of District Administration, KONEDOBU

# AITAPE PATROL REPORT NO. 5/66-67

The above report of P.O. Mr. Brodie's patrol of the Aitape Inland, Local and Islands with comments by the ADC Aitape are forwarded herewith.

### I offer the following comments:

Native Affairs: If some of the more progressive people of the Karmite, Kara-Ausi, Seiyum and Yangite villages can be induced to settle on their own land in a more accessible and fertile area near Lupai it will be a good thing for them. Before such a move is sanctioned the land ownership matter will have to be thoroughly investigated. Being mountain people their helath, particularly as regards malaria will have to be safeguarded. The Aid Posts at Pes or Goiniri may be able to cope. As you know plans are afoot to launch a re-settlement scheme in the nearby Fes area, which has a proved agriculture potential. These people could probably be resettled on their own land, if they so wish, as part of the broad resettlement scheme.

The report on cargo cult activity has been shown to the Special Branch Officer at Vanimo.

If the Siau Council resolves to have an additional ward created consideration will be given to having this proclaimed in November.

The name of Yanape has been connected with cargo cult activity in the Lumi Sub-District for many years. He intended to stand for the Lumi open electorate at the last elections but was too late in getting his nomination in. His influence is reported to have waned in recent years.

Agriculture and Livestock: As suggested by the ADC the Catholic Mission inspired cattle scheme will have to be raionalised and controlled if it is to succeed. The Chief of Division (Livestock) D.A.S.F. is conferring with the Mission on this matter.

Mr. Brodie has submitted a satisfactory report of a short patrol. In view of the importance of the subject at this time he could have expanded his section on political education. We must know how well the people are assimilating the considerable volume of material we are directing at them.

MISSICH



67-1-2

Sub District Office. Aitape, West Sepik District.

28th July, 1967.

The District Commissioner, West Sepik District, Wewak.

a

# AITAPE PATROL REPORT No. 5/66-67.

Enclosed please find a well presented patrol report covering Field days spent by Fatrol Officer Brodie in the Aitape Sub District. Apart from assendment of the common roll the main object of the patrol was to check on Gargo Cult activity reported to you in May and June. They delay in presentation of the report has been occassioned by the end of financial year audit and accounting for the Sizu Local Government Council. As advisor Wr. Brodie has carried out a complete audit, theeked taxes and assisted the clerk in balancing, proparing financial statements in readiness for the "evised estimates. Anything arising from the patrol has already been passed on to you in spectate reports.

The obvious folt need for population re-distribution or resettlement is evident in the inland Pes/ Lupai area. I know the settlement of Lum' people is growing rapidly and others in the area are keen to start something.

I suggest that in November when you ammend the Council proclamation to allow for an extended term of office to cover the period of the House of Assembly elections you ammend ward boundaries to include another ward if this is resolved by an earlier meeting of Council.

Although there are no outward manifestations of Cargo Cult thinking the wary fact that people in those willages seen to lean towards XANEFE indicates their inner thoughts. He has been Sking of the cargo<sup>2</sup> round Fatima for years.

The Medical Assistant , Mr. Hall will be approached on the matter of the change in siting of the Kapoam Aid Post. Surely though, this should come from the Goundillor of Kapoam who is not one of the better elected members.

It is indeed a pity that the P.W.D. equipment at Aitape has been unserviceable for up to 9 months. I know the Simute/Emuningi people would volunteer free labour to spread gravel along their road if the tractors were working. When the grader arrives it should treat the Waungagi road as a priority job.

The cattle scheme at Pes whereby there is a community sharing of of costs, work load and 'profits' between hundreds of scattered village people is outside DASF policy and more or less in the realss of fantasy. The idea of a 'beast for every family' is impracticable and would only repeat the pig problem on a larger scale. Cattle raising must be restricted to a few of the hurder working, more productive and influential members of the community or on controlled re-settlement blocks.

Allowance claims are included.

67-1-2

Sub District Office, Aitape, WEST SEPIK DISTRICT. 8th May, 1967.

EMR.

RAT

Mr. A.A.Brodie. Patrol Officer, Aitape, WEST SEPIK DISTRICT.

# Patrol Instructions - Ait. No. 5/66-67.

- Please prepare to patrol the Aitape Local Inland and Islands Census Divisions.
- Aitape Inland division consists of the villages of AISERAP; EES; KAPOAN; KARA-AUSI; KARAITE; LUPAI; MAROK; PAIAWA; PULTALUL; SETVUM; SIAUTE; YONGITE; WAUNINGI; TELES and LAMPEL.
- 3. Aitape Islands consists of ALI; SELEO; ANGEL; TUMLEO and SABOI.
- 4. Complete the 1967/ census and ammend the Census Register.
- 5. Take with you a copy of the Common Roll and ammend the Roll for use in the 1968 elections. I suggest ammendments be loose leafed in the roll and brought back to Aitape for insertion in the main copy.
- Preliminary education and publicity on the forthcoming elections would not be out of place at this stage.
- Check on any Council projects completed and suggest maintenance required. Your advice to the Council on proposed 1967/68 projects especially in the matter of wells etc. would be helpful.
- Check on reports of Cargo Cult type of rumours that appear to be floating around the KAPOAM area.
- DO.(L.G.) Mr Bridges will be at Aitape with the Shell Co. representative on 20/5/67 so you should make sure you are here for these discussions. Arrange to attend any Council meeting, as well.
- 10. Check on road maintenance work and carry out any routine Administration, Court Work etc. at your discretion.

DORGRONGH. Assistant District Countssioner.

Sub-District Office, Aitapa, <u>West Sepik District</u>. July 25th, 1967.

Assistant District Commissioner, Sub-District Office, Atame.

# Aitape Patrol No. 5 of 1966/67.

Patrol Conducted by:

Area Patrolled:

-

a

Personell Accompanying:

Duration of Patrol:

Last Patrol to Area:

Objects of the Patrol:

Map Reference:

A.A.Brodie, Patrol Officer.

Aitape Local/Inland and Islands Census Divisions.

Three members R.P.N.G.C.

May 26th, 1967 to June 9th, 1967. (Broken)

D.D.A. - March, 1965. P.H.D. - April, 1964.

1. Census/Common Boll revision. 2. Council and Election education. 3. Routine Administration.

Patrol Map attached.

#### Introduction .

The primary aim of this patrol was Census and Common Roll revision in the Aitape Local/Inland Census Division and the Aitape Lelands Census Division.

1.

The Aitape Local/Inland Census Division is bounded by the Nigla/Raihu Rivers to the East, the Torricelli Mountains to the South, the Yalingi River to the West and the Pacific Ocean to the North. The Aitape Islands Census Division consists of four off-shore islands, Tumleo; Ali, Seleo, Angel and the villages of Yakoi and Raihu.

Matters of immediate importance have been reported to yourself at the time the patrol was stood down, while dissemination of news and information was by means of verbal communication.

### Patrol Diary:

# Refer attached F.O.J. folios.

The second second entropy of the second seco

the bound of a strategie to an and an and the first of derivative state on stand of a strategie to an and a strategies and the strategies and on stand of a strategies make agreed. And a strategies a strategies one call for a province state originally, share to be one strategies state one call for a province state originally, share to be one strategies state

### Native Affairs.

The people of the Inland Division area seem reasonably contented, although the smaller villagems of Karaite, Kara-Ausi, Seiyum, Yongite and Lupai show little signm of the vitality and sophistication that is found in the villages within close propinquity of the Aitape station. Distance and poor communications play a large part in this, together with a defenite lack of economic potential.

Discussions were held with these villagers with reference to them combining and xm establishing a single village site, probably close to the present luppi village site. The soll in this area seems far more productive than that around the present scattered village sites, which would provide for some economic activity such as coffee or copra; whilst the Lapai area is not far MINNER distant (approx. 5 miles) from the Wauningi - Aitape road. Each group claimed to have land in the area and a brief investigation of the claims did not expose any evidence to the contary.

These discussions were received with enthusuiasm by the people concerned, however no immediate reaction is anticipated. The matter mas put to the people as a suggestion to better their lot, and the patrol stressed that although advice and assistance would be available in the event of their adoption of the suggestion, any decision would have to be reached by them.

The villages connected to Aitape by road, show signs of more economic and social awareness. This is especially MMM noticeable in Yakoi village, where housing tends to follow a spread out surburban style. These people, who in the main, formerly lived on Tunkeo Leland and migrated (and still are) to this coastal sector are particularly active in the economic sphere. Copre production is their main activity, although an appreciable proportion of their number follow occupations of a trade sumber. There is a defenite political and social awareness in Takoi, far in advance of that found in other sectors of the Local/Inland Division.

Although extensive direct and indirect investigations were made into the reported 'cargo cult' activity in the KAPOAM area no signs of a cult activity were exposed. During enquires reference was made to a previous cult activity, which had been dispensed with by the A.D.C., Aitupe, in 1955.

Several people spoke of the cargo type ideas of a Lumi Sub-District village near FATIMA, also known as KAPOAM. It seems that the rumcurs of this Lumi village's activities have been attributed to the Aitape Local Division village of KAPOAM. The Situation at Kapoam/Fatima seems to be that the villagers expected material benefits from the MMME Diocesean celebrations held in Aitape during April this year. Radio reports that the Pope would vinit Patima (Pottugel) were misconstrued and do not appear to have helped matters.

Council influence is more extensive in the Local than the Inland section of the Local/Inland Census Division. This of relative closeness of the Local villages to the Station area. This section also bears tangible evidence of Council activities in the form of school buildings, aid posts, tractor services etc. The more inland villages will necessarily be ommitted, to some degrees, from Council projects because of their small populations and relative inaccessibility. From this point of view, their establishment as one group close to Lupai would be most beneficial to them

# Native Affairs Cont'd.

The Councillors of the Inland/Local Division are fair reresentatives of their constituents. However it is felt that another Council ward should be created to cover the villages of Karaite, Seiyum, Yongite, Lupai and Wauningi. At present the Councillor from Yongite represents the above villages as well as Siaute, Pes, Marok and Aiserap. Much of his time is spent in and around the Siaute/ Wauningi area.

The Aitape Islands Census Division is on the whole a fairly active area, with the Ali Islanders commanding the most a fairly active area, with the air standard to travel far and wide, notice. The Ali's have a pronounced tendency to travel far and wide, notices ine all a may a pronounced tendency to traveline and the set of the s a genial old man, has little drive and it would be fair to say he commands little respect or authority. General feeling would suggest that he will not be re-elected to the Siau Council and that a younger and more vital man will be found.

The Selec/Angel Islanders seem to suffer greatly from the temporary absences of large numbers of their male population in places such as Madang. There also seems to be a tendency for these individuals, to seek work and live at Aitape, on their return.

The Tumleo Islanders are in many vital ways involved with their kin at Yakoi village and this causes a greater concernitation of economic and social activities at Yakoi. As a consequence this Island is not particularly active in the social and economic spheres.

Talks with village populations 'en masse', on such topics as the forth coming House of Assessbly and Council Elections, economic development sto. were given. These were often followed by individual and small group discussions. Generally it ppeared that the people were able to grasp the ideas of the patrol and showed in many instances (Ali, Yakoi) an ability to effectively discuss these.

It was noted that the Karaite, Seiyum, Yongite, and Lupai villages were talking of supporting a Fatima man, by name of YANEPR/KAMILUS, in the next House of Assembly elections.

There are now about eighty to one hundred people living at the expervicements settlement area at ALSERAGON, which is living at the exservicement settlement area at AlbERANDO, which is located approximately five miles from Aitape, on the Aitape/Wauning road. It would appear that these people are there to stay and it is suggested that Census sheets etc., should be compiled for this group.

Several ####### disputes of a minor nature were brought to the patrol for adjudication and wore settled amicably. No matter requiring formal court action were brought to the patrol's attention.

# Health and Hygiene.

The people of both Census Divisions appeared fairly healthy and aid posts seemed to be utilized where the service was provided. However the aid post established at KAPOAN 2 means to be of little use now, as most of the Kapoam people live at YAINI (KAPOAM 1), which is approximately one half hour's walk from the RAIHU HANSENIDE COLONY and thus when in need of medical assistance, they attend the Raihu Colony. The nearest village to the aid post is Kiriel (Paiawa hamlets) which is approximately one and a half hours walk away. The aid post would appear to me better situated at Kiriel where it would be of more service to Kara-Ausi also. 14.

### Health and Hygiene.

Village hygiene was generally fair in both Division. In most cases the villages of the Inland Division lacked sufficient and satisfactory latrines and instructions to rectify the situation were given, as necessary. Instructions were also given re disposal of general refuge. In all cases explanatory talks on the necessity for such action were given.

4.

In the Aitape Local area village hygiene was at times below an acceptable standard. This was especially só in the villages of Teles and Lampu, where pigs reamed the village and elept under houses. The patrol reiterated Council regulations on this matter and yet again explained the health and hygiene problems associated with the situation.

Water supplies in both divisions appeared to be satis -factory. However there is much room for i provement and in this sphere the Council could do much by the provision of Spearpoint pumps and wells.

#### Education.

Both Census Divisions have fairly satisfactory educational facilities. These are provided by the Franciscan Mission and the Administration.

The children of the Inland division attend mostly Mission school, these being located at Pes and Aitape, while the children of the Local sector and Tumico Island attend wither the A maps or the Kalingi "" schools. The Alt, Selec and Angel children mostly attend the Mission operated All Primary school, while another "" school on Selec Island provides more intensive education for a ISE small number of more advanced children from other Mission schools in the Aitape/Lumi Sub-Districts.

When completed and fully operational, the Siau Council backed Aitape Vocational School will be yet another step in providing & good all round educational opportunities for the children of the Sub-District.

### Village Housing.

Housing in the Inland sector was in certain villages unsatisfactory. Villages where instructions were given for repairs included Kapoam, Kara-Ausi, Karaite and Siaute. Instructions for repair or replacement were also necessary in the Local sector.

Many Wauningi people approached the patrol and requested permission to move their village several hundred yards closer to the Yalingi River. They claim that the present site is mnhealthy due to the tendency of rain witer to remain on the surface of the ground after heavy rains. The new site or proposed site, has a more sandy type soil and appeared much more suitable. The matter of a change in sites was left for the villagers themselves to decide.

Housing in the Islands Census Division is generally above average. Houses on Selec, Angel and Tumleo were mostly of good construction and required little comment, while the houses on Ali Island were far above average. On Ali there are now six Europeans style houses, several of which are superior to some Administration housing for European staff on the Aitape Station, and most certainly better in most instances than the Aitape compound housing.

The high standard of housing is due to the use of permanent materials such as cement, sawn timber, glass and roofing iron, together with new found skills and a definite pride of the individual. These houses and those that are under construction, are a monument to the All's deterministion to develop himself and rise above the basic subsistence level.

# Village Housing Cont'd.

The greater proportion of Ali houses are of course built of native materials, but even here things are changing. Many of the native material houses MANNANANA incorporate features such the iron roof and louvre windows.

### Roads and Bridges.

Roads are non-existant in theIslands Census Division, and not important because of the small total area of the four islands. Water transport to connect the Islands with the mainland is of paramount importance.

There is approximately 40 miles of road, suitable for vehicular use in the Inland/Local Census Division. Moving inland from Kaposm in a half circle back to Wauningi, the roads are little more than bridle tracks. These were in fair condition and cut.

The Aitape-Wauningi road was in poor condition at the time the patrol passed through. Tractors only just managed to negotiate certain sections close to Wauningi. The new bridges installed by P.W.D. are a definite step towards bringing this roadcto a standard whereby it will be open during all essaons to most kinds of traffic, however there is a vital need to form and surface the road. A grader would be of great assistance here.

Wauningi The Siaute/Warawatigi villagers were keen to work on the road and were advised that the provision of more adequate drainage would be a useful task for them to perform.

The Aitape/Yalingi road is in fairly good condition and only the small Tepier Hill section was difficult to negotiate. This road is maintained by the Siau Council under contract with P.W.D. The work required to bring Tepier up to standard is outside the terms of the Council contract and will, I understand, be undertaken by P.W.D. when the required materials arrive in Aitape.

# Native Agriculture and Livestock.

Agricultural activity in the Inland section of the Inland/local Division is substantially of a subsistence nature. The more inland villages from Kapoam to luppi are in the main engaged in subsistence activities only. The main reason for this seems to be poor soil and inaccessibility. although with a greater population, the luppi area should be able to develop cash cropping.

The villagers on the Wauningi/Aitape road are engaged in some cash cropping, mainly copra and coffees, however not to any great degree. Nevertheless, the seeds have been sown as it were, and together with all year vehicular access to markets at Aitape, this activity will substantially increase. Rice was in evidence at Wauningi, however the plantings were not extensive and the crop has yet to bear.

Other villages in the Local sector are fairly active in copra production, especially Yakoi, while there are also small plantings of coffee.

Livestock is limited to the inevitable village dogs while pigs are found mainly in thevillages of Fultalul, Teles and Langu. Several villages of this division have subscribed to the purchase of actile from the Franciscan Mission. These cattle, five in number, are grazed in an enclosure at Fee. From conversation, with the people of the villages involved, it would appear that as the cattle multiply to a sufficient number, several will go to each village. The whole scheme scenes indefinite.

Island agriculture is almost entirely limited to copra production and much of the basic product is found on small coastal sections of the mainland, which are occupied by the Islanders.

16)

# Native Agriculture and Livestock.

Even the greater percentage of basic foodstuffs come from these mainland areas. A very minor percentage of the legumes etc. consumed by the lelanders are produced on the Islands themselves. Finh are an important part of the lelanders divt and abound in surrounding waters. There is a small trade in fresh and smoked fish with the mainland, which could become a profitable enterprise, however at present there is little or no activity.

### Economic Activity.

The Aitape Inland sector is almost completely devoid of economic development. Cash cropping is non-existant and because of the small population factor and distance from markets, seems to have little chance of developing. The villages of Karaite, Seiyum and Yongite are engaged in gold production, but his is not great and is mainly limited to a few individuals. There is also a small trade in pig meat with Lumai villages, but this is of little importance in the economy and shows little promise for the future.

As mentioned previously in this report, the answer to this problem could be the combination of these willage populations in an area close to Lupai, where the soil seems more productive and there are good prospects of a vehicular road link with Aitape.

The L<sup>O</sup>cal sector of the Aitape Inland/Local Census Division is developing well. Here the population as a whole seems to be attempting to take advantage of its resources and as a result cash cropping is developing quickly. Of course roads are an important factor in this development. It is also of note that a fair percentage of the population in this **HITHIGH** sector, especially Takois, work as skilled **EMELVENENE** tradesmen and semi-skilled labourers on the Aitape station.

The main economic activities of the Islands Census Division are fishing and copra production. The fish are either smoked and sent to the Council market, or freesen and subsequently sold in Aitape and Lumi. Boat building at /li Island with the encouragement and advice of the resident priest, Fr.Anelem, is gaining importance; however is as yet limited to a few individuals.

Many of the Islanders find employment at Aitape with the Administration, Mission and Private Enterprise and because of the small areas of land owned by the Islanders, this pattern will probably become more definite in the future. Many of this group also find employment on coastal vessels.

There is a growing tendency for the Tumleo Islanders to engage in economic activities with their Yakoi kin and thus much of the Yakoi activity has a fair percentage of Tumleo participation.

# Census/Common Roll.

A revision of the Census, allied with Common Roll revision was carried out in both Census Bivisions Details of the Census are shown as per the attached Village Population Register sheets attached to this report.

### Conclusion.

The patrol was well received at all villages visited and no particular difficulties were encountered. More frequent patrolling of the area would be benefical.

> A.A.Brodie, Patrol Officer.

XXX Konedobu,

0

٢

Sub-District Offics. Aitape, West Sepik District.

July 27th. 67.

Ð


3462


Waramiji.

12 days 27/7/67 Altape

Island/local Islands Excellen G.D. Excellent Well polished N.C.O. A.A.BRODIE. A.A.BRODIE.

A.A.Brodie.







15

TERRITORY OF PAPUA AND NEW GUINEA

PATROL REPORT

District of SEPIK / ALTAPE Report No. 6 of 1966/67
Patrol Conducted by WAYNE HEATHCOTE PATROL OFFICER
Area Patrolled BAST COAST C.D.
Patrol Accompanied by Europeans
Duration—From 8 / 5 / 1966 to 14 / 5 / 1966 Number of Days.
Did Medical Assistant Accompany ?
Last Patrol to Area by—District Services
Map Reference. FOURBIL OF TADJI
Objects of Patrol ROUTINE ADMINISTRATION, NGLTRO MATAPAU , YAKAMUL.

Director of Native Affairs, PORT MORESBY.

251511966.

Forwarded, please. District Commissioner

Amount Paid for War Damage Comper	isatior	1	£	
Amount Paid from D.N.E. Trust Fund			£	
Amount paid from P.E.D.P. Trust Fund				

67-8-63

ula

In In

0

d)

C.

.

2

1

22nd July, 1966.

District Commissioner, East Sepik District,

# ATTAPE PATROL REPORT NO.6/1965-66:

Thank you for your memorandum 67-1-2 of the 19th May, 1966, together with Mr. Heathcote's patrol report.

2. Your comments and those of Mr. Roach have been noted.

3. Mr. Heathcote spent only a few days among the Yakamul people, but seems to have completed the tasks set him and has submitted a detailed and interesting report.

4. I am pleased to note that the people are making some effort to help themselves.

(J. K. McCarthy) DIRECTOR



TERRITORY OF PAPUA AND NEW GUINEA

67-3-2. 4 Our Reference .... If calling ask for Mr JUN 196

11]a

Department of District Administration, Sepik District, Wewak.

67. 8. 63

14

26thMay,1966.

The Assisitant District Commissioner, Aitape.

#### AITAPE PATROL REPORT No.6.65/66.

Please thank Mr.W. Heathcote for his patrol report.

The N.G.L.T.R.O. reports have been forwarded to Headquarters.

It is pleasing to note that something is now being "one by these people to help themselves. The cance will be able to carry considerable quantities of copra during the good season. Has anything been "one by the Department of Agriculture to assist these people with the establishment of copra dryers.

I still think that the proposal put forward some three or four years ago on the construction of four or five really well built storage she's for copra should be reconsidered.

Bot only could this Stored copra be taken by cance, but there are many times during the good season when it could be picked up by ship. Both the Sorengana and the datima Star do regular trips from Weykk to Verimo along that coast. Perhaps the Local Government Council would be interested in such a scheme.

I trust that the present attituse of the Yakamul people will continue.

cko E.G.HIcks. )

Acting District Commissioner.

c.c. The Director. Department of District Administration. Kons dobu.

TERRITORY OF PAPUA AND NEW GUINEA

Telegrams

Mr ...

20 pt Q

.

la

Telephone Our Reference 67-1-2

If calling ask for

Sub District Office, Aitape, Sepik West.

19th May, 1966.

The District Commissioner, Sepik District, <u>VEWAK</u>.

#### AITAPE PATROL REPORT No. 6/65-66.

4. Enclosed please find two copies of Aitape Patrol Report No.6 1965/66 to part of the Aitape East Coast census Division.

2. The matter of the Aitape / Yakamul road was discussed during a recent visit by Nr. Wearbe. Should the proposal for a contract over this section to be let in the near future eventuate (and this at the moment id doubful) the coastal area should develop rapidly. The Gouncil Cance should be in operation in the near future.

3. The Extension Officer (DSAF) based at Aitape will patrol the area Lext week.

4. A Health Educator from P.H.D. moves out into this area today on general Health Education and Aid Post Inspection.

5. The matters associated with N.G.L.T.R.O. have been dealt with under seperate memo.

6. I have written to District Inspector of Schools on the matter of another teacher for Takamul in the forthcowing New 'ear.

7. Given the opportunity, if the present Yskamul attitude is typical, the people on the coast are moving ahead.

8. There are no further comments required of this patrol under this reference.

S.H. ROATH Assistant District Commissioner.

Sub District Office, AITAPE.

12

67-1-2

la

3

18th May, 1966.

Assistant District Commissioner, Sub District Office, ATTAPE.

## ATTAPE PATROL REPORT NO 6 OF 1966/67.

Please find enclosed three copies of the above mentioned patrol report covering my recent patrol to the Aitape East coast.

Claim for camping allowance and a patrol map

is attached.

Also enclosed are investigation reports of the N.G.L.T.R.O YAKAMUL and MATAPAU.

W.HEATHCOTE P.O.

Sub District "ffice, Aitape, Sepik West.

5th May, 1966.

Hr. W.H.Heathcote, Patrol Officer, Aitaps.

67-1-2

la

34

# ATTAPE PATROL No. 6/65-66

1. Please prepare to visit coastal villages along the Aitape East coast. You should be able to hire the Wapapu cance for the patrol.

2. Flease complete an investigation under N.G.L.T.R.O. for YAKAMUL Mission ground and try to uncover the alleged NATAPAU mission lease.

3. Gheek on a recent report of 'a wave of unrest' along this coast due to proposals over the Aitape/Wewak read.

4. Floase return to Aitape in time to complete cutstanding work and leave for the Mt. Hagen Sub Enumerators' Course on 19th Hay, 1966.

J.H.ROACH. Assistant District Commissioner.

PATROL NUMBER 6 of 1966/67.

AREA PATROLLED :

la GRA

ATTAPE EAST COAST AREA.

10

PATROL CONDUCTED BY @ WAYNE HEATHCOTE P.O.

PATROL ACCOMPANTED BY: 2 CONST. POLICE.

DURATION :

SEVEN DAYS - 8/5/66 to 14/5/66

OBJECTS OF PATROL:

NGLTRO WORK MATAPAU, YAKAMUL, ROUTINE ADMINISTRATION.

PATROL DIARY.

## Sunday, 8th May 1966.

GRAT

Departed Aitape 0930 per WARAPU motor cance. Passed YAKANUL 1500 and arrived ULAU 1630. Patrol cargo offloaded and sent ashore. Camp set up. Remained overnight. 9

## Monday. 9th May 1966.

Talks with village people over various matters including possibility of building tractor read ULAU - SUAIN. Minor complaints heard. Departed ULAU 1150 by canoe and arrived SUAIN 1350. Gargo of floaded and ashore. Camp set up. Talks with village Councillor.

## Tuesday, 10th May 1966.

Departed SUAIN 0600 by cance and arrived MATAPAU C930. Spoke to people re supposed mission Land and inspected same. One complaint heard. Departed for SUAIN 1230 arriving 1415. Village inspected. Overnight.

## Wednesday, 11th May 1966.

Departed SUAIN 1000 after hearing two minor complaints. Malked along old army road towards ULAU. Reached DEIA 1120 thence to ULAU arriving 1230. Discussions with councillor and village leaders and mission father re proposed road. To SUAIN 1430 arriving 1630.

### Thursday, 12th May 1966.

Departed 0930 and arrived YAKAMUL 1330. Camp set up, Afternoon spoke with councillor and minor disputed heard. Brief look at housing.

## Friday, 13th May 1966.

0800. Walked to mission lease and commenced NGLTRO work. Boundaries checked and spoke with owners of land adjoining the mission lease to check whether any dispute. Inspected P.T. School and spoke with teacher. Departed WAEAMUL 1200 and arrived PAUP 1400. Camp set up. Discussions with councillor and village leaders. Saturday, 14th May 1966.

- 2 -

Departed PAUP 1000, at LEMIENC 1200 for brief stay and then on to AITAPE arriving 1460. Patrol stood down.

8

INTRODUCTION .

The patrol visited the area known as the Aitape East coast area, and in all visited a total of ten villages, all of which are situated right on the sea shore thus making them readily accessible for this brief patrol.

None of the inland villages in this C.D. were seen, firstly because of the fact that the patrol was busically interested in N.G.L.T.H.O. work at two of the cocatal villages, and secondly because such villages had for visited by a patrol some few months before. Word was sent a to these villages that any problems or disputes could be brought to the nearest coastal villages to be dealt with by the patrol, However, none eventuated.

A native owned dugout cance powered by a 6 H.P. inboard/ outboard diesel was used for the duration of the patrol, and proved quite economical. With the seas relatively caim no difficulties were encountered, and landings at each village caused no problem.

The last DDA patrol to the area was in January of this year, and was led by J.H.Roach ADC. Patrol purpose being to conduct elections for the SIAU Council together with general routine Administration.

#### NATIVE AFFAIRS.

at

63

- 3 -

The Native Affairs position in the area visited is, from all appearances, quite satisfactory. General attitude of the people towards the patrol was good and assistance, when needed, was freely given.

Overall, the people met on the patrol did not impress the writer, it would appear that they are rather a lazy, apathetic let and it would seem that they are doing little to improve from this position. From all accounts it would appear that as things stand at the moment they are not interested in improving, mainly because of the fact that they have no means of shipping out any of their cash crops ( their only source of income) and the fact that the road to Aitape has been promised for so long and nothing has ever been done about it.

Now that the SIAU Council is in full operation a way has been found to assist the people in shipping out their cash crops. A large outrigger cance has been purchased together with a 9.5 H.P. diesel engine and this will be used to carry the cash crops from the village of production to Aitape. As soon as the engine is fitted to the cance it will start making regular trips up and down the Aitape coast, and at this stage it appears possible that at least one trip a week will be made down the Bast Goast. As the cance is capable of carrying between 20 - 25 bags of copra it will emable the people to obtain a xementar measurable income, so the position along the coast should improve. This was explained to the people concerned, and it is fell that once they see the cance taking their copra out they will again start to work. The road down the coast will of course have a great effect on the people, and should cause their laxiness and indifference to be cast stick, one should not be at this stage, too optimistic.

The area is relatively quiet and very few compleints were brought to the notice of the patrol. Village councillors I feel have a big hand in this and it is assumed that g lot of the minor complaints are heard and settled by them. Councillors were informed as to just what their dities were.

#### AGRICULTURE .

(a) Subsistence.

Sago is the staple diet of the people of the East Coast area. This grows in large quantities and supplies are plentiful. This sago diet is supplemented by other food items such as yams, sweet potato, taro and bananes.

During the S/E scason when the seas are malm large quantities of fish are caught, and this, together with pigs, bush pidgeons, watather which dirthe cassovery, and other bird life consitute the meat side of their dirt.

(b) Economic.

Э

4

Economic production at the present moment is practically nil, although it could be enormous. There are countless thousands of cocomits trees which are not being made use of at all, with the minix mature muts just falling off and rotting on the ground. As stated in M/Affairs at present the people have no means of shipping their produce wa out so they deem it a waste of time . out the copra, bag it up and then have it rot on them because of no means of shipping out. With the council cance the shipping position will improve.

An Agriculture Officer is to visit this area next week and his report will be of interest.

#### HEALTH .

Health in the area visited was generally quite good, and only the minor cuts and sores were seen.

With aid-posts at SUAIN, ULAU, PAUP and formerly at LEMIENO the health of the people should be good.

Draft estimates for the SIAU Council provide for an aid-post at YAKANUL as well. and with that installed and staffed the area will be well provided for with health services.

## LAW & ORDER .

10

0

企

- 5 -

As stated in Native Affairs the area is relatively quiet and only a few minor complaints were brought to the attention of the patrol. Most of these were of a trivial nature and were able to be settled on the spot.

No Local Court cases were heard.

#### EDUCATION & MISSIONS.

The Franciscan Mission has stations at SUAIN, ULAU and LaWLENG and, as is the case with most orders of the Catholic mission, they completly dominate and control the area. Their stations are cantually located, and nothing goes on that they do not know about. They were at one stage also at YAKAMUL, however, due to the peoples attitude they abondoned this site, and that village is now looked after from ULAU, though not very successfully. The YAKAWUL people do not seem at all concerned about the mission pulling out from their village, a nd indeed seem all the better for it.

Small schools are situated at these mission centres, all staffed by native teachers and although religion is the main item taught it does provide some schooling for the children of the area.

This year a Primary T School was statted at YAKAHUL and the progress made since my last visit in January is simply amazing. Whereas then the site was all bush the YAKAHUL people have worked with a will and have since cleared the area and constructed a teachers house, two classrooms and a large playground. The YAKAMUL way of thinking towards the Administration has changed considerably and they are now anxious to help all they can. has school is staffed by a married native teacher who is doing an excellent job. He teaches 36 prop children in the morning and then 35 Standard 1 children in the afternoon so he really works well. He is hoped that next year an addittional teacher can be sent to help him out.

## N.G.L.T.R.O.

- 6 -

-

0

0

s,

The above was the main object of the patrol, and investigations were carried out at both MATAPAU and **MATAPAU**. Nothing much could be done at MATAPAU as no map was held and the boundaries of the supposed mission land could not be ascertained. The MATAPAU people stated too that it was not mission land, that it had not been bought at any time and that they had no intention of giving it to them. After obtaining all relevant details the matter was closed.

The YAKANJI mission lease posed no problems and the investigation was carried out. A report of this is on file 34-2-2. No doubt it will be forwarded.

#### CONCLUSION .

A routine patrol that posed no problems and encountered no difficulties. All objects of the patrol were achieved.

W HEATHCOTE P.C.

REPORT ON MEMBERS OF THE R.P. & N.G.C.

5

ACCOMPANYING THE PATROL.

CONST. SOMOIGIRA NO 6630.

0

0

3

0

0

0

0

0

.

A quiet, dependable constable who works well. Conduct good.

CONST. OFTANG NO 11520.

A young constable who is learning by experience. A good and steady worker. Conduct good.



